
Potato Diversity at Height:

multiple dimensions of farmer-driven in-situ conservation in the Andes





Potato diversity at height:

Multiple dimensions of farmer-driven *in-situ* conservation in the Andes



Promotor:

Prof. Dr. Ir. L.J.G. van der Maesen

Hoogleraar Plantentaxonomie, leerstoelgroep Biosystematiek Wageningen Universiteit

Co-promotoren:

Dr. Ir. C. J. M. Almekinders

Universitair Docent, leerstoelgroep Technologie en Agrarische Ontwikkeling Wageningen Universiteit

Dr. M. Bonierbale

Head Germplasm Enhancement and Crop Improvement International Potato Center (CIP), Peru

Dr. G. Thiele

Head Impact Enhancement International Potato Center (CIP), Peru

Promotiecommissie:

Prof. Dr. E.F. Smets

Universiteit Leiden

Prof. Dr. A. Niehof

Wageningen Universiteit

Prof. Dr. Ir. P.C. Struik

Wageningen Universiteit

Dr. Ir. L. Visser

Centrum voor Genetische Bronnen, Wageningen, Nederland

Dit onderzoek is uitgevoerd binnen de onderzoekschool Biodiversiteit

Potato diversity at height:

Multiple dimensions of farmer-driven *in-situ* conservation in the Andes

Proefschrift

ter verkrijging van de graad van doctor

op gezag van de rector magnificus

van Wageningen Universiteit

Prof. Dr. M.J. Kropff

in het openbaar te verdedigen

op maandag 16 maart 2009

des namiddags te half twee in de Aula

Stef de Haan

Potato diversity at height: Multiple dimensions of farmer-driven in-situ conservation in the Andes

Stef de Haan

PhD thesis Wageningen University, The Netherlands, 2009 With references - with summaries in English, Dutch and Spanish.

ISBN: 978-90-8585-331-2






Table of Contents

List of Tables	15
List of Figures	19
List of Boxes	21
1 Introduction	23
1.1 Justification	23
1.2 Conceptual framework	23
1.2.1 Inventory of diversity	24
1.2.2 Farmers' classification	24
1.2.3 Land use practices and patterns	25
1.2.4 Farmer seed systems	25
1.2.5 Food systems	26
1.3 Research questions and thesis objective	26
1.4 Research methods	27
1.4.1 Germplasm collection	27
1.4.2 On-farm trials	27
1.4.3 Greenhouse facilities	28
1.4.4 Laboratory	28
1.4.5 Characterization of <i>in-situ</i> cultivar populations	28
1.4.6 Surveys	28
1.4.7 Sampling exercises	28
1.4.8 Ethnobotanical inquiry	29
1.4.9 Participatory cartography	29
1.4.10 Nutrition and dietary intake	29
1.4.11 Research ethics	29
1.5 Study area	29
1.5.1 A brief history	29
1.5.2 Present situation	30
1.5.3 Research communities	30
1.6 The potato crop	32
1.7 The people	33
1.8 Organization of the thesis	33

2	Species, morphological and molecular diversity	35
	of Andean potatoes in Huancavelica, central Peru	
2.1	Introduction	36
	2.1.1 Diversity in the field	36
	2.1.2 Cultivated potato species	36
	2.1.3 Characterization of infraspecific diversity	37
	2.1.4 <i>In-situ</i> and <i>ex-situ</i> populations	37
	2.1.5 Objectives	37
2.2	Materials and methods	38
	2.2.1 <i>In-situ</i> collections for characterization	38
	2.2.2 Ploidy counts and species identification	38
	2.2.3 Morphological characterization	38
	2.2.4 Molecular characterization	41
	2.2.5 Comparison of morphological and molecular analysis	42
	2.2.6 Comparison of the <i>in-situ</i> and <i>ex-situ</i> collection	42
2.3	Results	43
	2.3.1 Species diversity of <i>in-situ</i> collections	43
	2.3.2 Morphological diversity of <i>in-situ</i> collections	47
	2.3.3 Molecular diversity of <i>in-situ</i> collections	49
	2.3.4 Comparison of molecular and morphological diversity of <i>in-situ</i> collections	54
	2.3.5 Comparison of molecular diversity of <i>in-situ</i> and <i>ex-situ</i> collections	55
2.4	Discussion and conclusions	56
3	Indigenous biosystematics of Andean potatoes:	59
	folk taxonomy, descriptors and nomenclature	
2 1	•	60
5.1	Introduction	60 60
	3.1.1 Defining and comparing indigenous biosystematics	61
	3.1.2 Indigenous biosystematics as indigenous knowledge 3.1.3 Indigenous biosystematics of Andean potatoes in literature	62
2 2	Materials and methods	66
٥.۷	3.2.1 Folk taxonomy	66
	3.2.2 Folk descriptors	68
	3.2.3 Nomenclature	68
3 3	Results	69
٥.5	3.3.1 Folk taxonomy	69
	3.3.2 Folk descriptors	78
	3.3.3 Nomenclature	82
3.4	Discussion and conclusions	87
		٠.

diversity in Peru's central Andes 4.1 Introduction 92 4.1.1 Agroecosystems 92 4.1.2 Cropping and labor calendars 92 4.1.3 Field scattering 92 4.1.4 Spatial patterning of species and cultivars 4.1.5 Objectives 92 4.2 Materials and methods 92 4.2.1 Cropping and labor calendars 92 4.2.2 Field scattering 95 4.2.3. Genotype by environmental management 95
4.1.1 Agroecosystems 4.1.2 Cropping and labor calendars 4.1.3 Field scattering 4.1.4 Spatial patterning of species and cultivars 4.1.5 Objectives 4.2 Materials and methods 4.2.1 Cropping and labor calendars 4.2.2 Field scattering
4.1.2 Cropping and labor calendars 4.1.3 Field scattering 4.1.4 Spatial patterning of species and cultivars 4.1.5 Objectives 92 4.2 Materials and methods 4.2.1 Cropping and labor calendars 4.2.2 Field scattering 95
4.1.3 Field scattering 4.1.4 Spatial patterning of species and cultivars 4.1.5 Objectives 92 4.2 Materials and methods 4.2.1 Cropping and labor calendars 4.2.2 Field scattering 95
4.1.5 Objectives 94 4.2 Materials and methods 94 4.2.1 Cropping and labor calendars 94 4.2.2 Field scattering 95
4.2 Materials and methods 4.2.1 Cropping and labor calendars 4.2.2 Field scattering 92
4.2.1 Cropping and labor calendars 94 4.2.2 Field scattering 95
4.2.2 Field scattering
4 / 3 Genotype by environmental management
4.3 Results
4.3.1 Labor and cropping calendars
4.3.2 Field scattering
4.3.3 Genotype by environmental management
4.4 Discussion and conclusions
5 Land use and potato genetic resources 117
in Huancavelica, central Peru
5.1 Introduction 117
5.2 Materials and methods
5.3 Results 120
5.3.1 Land-use tendencies 120
5.3.2 Rotation designs and intensity
5.3.3 Sectoral fallow systems
5.4 Discussion and conclusions 130
6 Farmer seed systems and infraspecific diversity 133
of potato in Peru's central Highlands
6.1 Introduction 134
6.1.1 Farmer seed systems and infraspecific diversity
6.1.2 Storage of infraspecific diversity 134 6.1.2 Storage of infraspecific diversity
6.1.3 Seed health 134 6.1.4 Seed exchange 135
6.1.4 Seed exchange 135 6.1.5 Seed stress and resilience 136
6.2 Materials and methods

	126
6.2.1 Sampling of seed lots	136
6.2.2 Incidence of potato viruses	137
6.2.3 Survey of household seed exchange	137
6.2.4 Surveys of seed exchange at markets and fairs	137
6.2.5 Survey of seed procurement after a severe frost	137
6.3 Results	139
6.3.1 Storage of infraspecific diversity	139
6.3.2 Seed health	141
6.3.3 Seed exchange	142
6.3.4 Impact of frost and responses to seed stress 6.4 Discussion and conclusions	150
6.4 Discussion and conclusions	156
7 The role of biodiverse potatoes in the human diet in	161
central Peru: nutritional composition, dietary intake	
and cultural connotations	
7.1 Introduction	162
7.1.1 Food systems and biodiversity	162
7.1.2 Nutritional composition	162
7.1.3 Nutrition and dietary intake	163
7.1.4 Cultural connotations	165
7.2 Materials and methods	165
7.2.1 Nutritional composition	165
7.2.2 Nutrition and dietary intake	167
7.2.3 Cultural connotations	168
7.3 Results	168
7.3.1 Nutritional composition	168
7.3.2 Dietary intake	174
7.3.3 Cultural connotations	178
7.4 Discussion and conclusions	180
8 Conclusions: implications for externally driven R&D-oriented	183
<i>in-situ</i> conservation and areas of future research	
8.1 Conservation of species and cultivars	183
8.1.1 Species, cultivar and allelic diversity	183
8.1.2 Genetic erosion and changing cultivar pools	184
8.1.3 Future documentation	184
8.2 Interface between farmer and formal classification	185
8.2.1 Folk and formal taxonomy	185

0 2 2 Falls d	accriptors and noman slatura	185
8.2.2 Folk descriptors and nomenclature 8.3 Annual spatial patterns of conservation		186
	cropping and labor calendars	186
	: the cropping environment	186
	ing to a changing environment	187
•	nd conservation	187
8.4.1 Tende		187
8.4.2. Rotat		187
8.5 Farmer seed		188
8.5.1 Storage		188
8.5.2 Seed l		188
		188
	procurement system resilience	189
	· ·	189
	g formal and farmer seed systems	189
8.6 Food system		189
	ional composition ry intake and nutrition	190
		190
	8.6.3 Cultural connotations	
8.6.4 Linking nutrition and biodiversity		190 190
8.7 Towards effective R&D-oriented conservation 8.7.1 From policy commitment to practice		190
	· · · · · · · · · · · · · · · · · · ·	190
o./.2 Lealii	ing from diverse grassroots experiences	191
References		100
References		192
Abbreviations		208
Glossary		211
Annondica		218
Appendices	Appendices	
A	Farmed as a substantial as what a december on the substantial as a debate	210
Appendix I.	Formal morphological potato descriptors, characters, values, and their	218
A	environmental stability	221
Appendix II.	Vernacular names in Quechua, Aymara, and Spanish for wild potato	221
	species	222
Appendix III. Vernacular names of wild potato species in Quechua, Aymara, and		222
	Spanish, and the formal species and regions for which they were	
	reported by Carlos Ochoa	

Appendix IV.	Vernacular names in Quechua, Aymara, and Spanish for semi-wild potato species and escapes	224
Appendix VIII.	Basic information of regular markets visited and vendors surveyed Basic information of seed fairs visited Potato cultivars offered by vendors at regular markets (2005) Fields affected, damage perceived and levels of yield reduction after a severe regional frost for selected communities in Huancavelica Scale of cultivar loss for potato and three cultivar categories after a severe regional frost	225 226 227 228 229
Summary		230
Resumen		234
Samenvattii	ng	238
Acknowled	gements	242
Biography		243
Training and	d education within the Graduate School Biodiversity	245

List of Tables

Table 1.1:	Basic characteristics of the research communities (Huancavelica, Peru; north-south transect)	31
Table 2.1:	Cultivated potato species and taxonomical equivalents	36
	Potato cultivar collections installed in on-farm trials and characterized	39
17757	(2003-2006)	
Table 2.3 :	Summary of SSR marker coverage: number of alleles, range of alleles, and	42
T-1-1-2 0	Polymorphic Information Content (PIC)	4.4
Table 2.4:	Ploidy distribution of the <i>in-situ</i> collections (2003-04 / 2004-05) for farmer	44
T-1-1-2.5	family subpopulations and the overall regional population	46
Table 2.5 :	Species distribution of the <i>in-situ</i> collections (2003-04 / 2004-05) for farmer	46
T-1-1-2.6	family subpopulations and the overall regional population	40
Table 2.6 :	Results of a similarity analysis for <i>in-situ</i> collections (ISC) using the DIST	48
	coefficient and UPGMA clustering method applying NTSYS-pc 2.1 software	
	and consequent identification of unique cultivars, morphotypes, and pure	
Table 2.7	duplicates by farmer family subpopulation	49
Table 2.7:	Results of a similarity analysis for <i>in-situ</i> collections (ISC) using the DIST	49
	coefficient and UPGMA clustering method applying NTSYS-pc 2.1 software	
	and consequent identification of unique cultivars, morphotypes, and pure	
Table 2.0	duplicates by community subpopulation	50
Table 2.8 :	Results of a dissimilarity analysis using the Jaccard coefficient and UPGMA clustering method applying NTSYS-pc 2.1 software and consequent	50
	identification of unique cultivars, morphotypes, and pure duplicates by	
	population	
Table 2 0	Polymorphic Information Content (PIC) by subpopulation and SSR marker	52
	Summary of relative allele frequencies (%) by population	52 52
	: Number and percentage of alleles unique to the two geographically	53
Table 2.11	distanced and eight farmer family subpopulations))
Table 2 12	: Comparison of geographically distanced subpopulations P1 and P2	53
Tuble 2.12	(AMOVA)	33
Table 2.13	: Comparison of farmer family subpopulations ISC-01 till ISC-08 (AMOVA)	54
	A comparison of diversity based on morphological and fingerprinting	54
	dendrograms	-
Table 2.15	A comparisons of morphological (descriptor) and molecular (SSR) matrices	55
	with the Mantel test	
Table 2.16:	Comparison of <i>in-situ</i> and <i>ex-situ</i> populations (AMOVA)	56
	Formal and indigenous biosystematics compared	61
	Quechua and Aymara generic names for the potato	64
	General names for the potato in other indigenous languages	65
	Summary of SSR marker coverage - number of alleles, range of alleles, and	67
	Polymorphic Information Content	

Table 3.5 :	Examples of some folk specific and varietal taxa of cultivated potatoes (papa tarpuy)	71
Table 3.6	Sample of Quechua terms used for characterization	78
	Categories of primary cultivar names with direct (non-metaphorical) known meanings	85
Table 3.8:	Categories of primary cultivar names with indirect (metaphorical) known meanings	86
Table 3.9 :	<u>-</u>	87
	Categories of secondary cultivar names with indirect (metaphorical) known meanings	87
	The general geographic distribution of cultivated potato species	94
Table 4.2 :	The four environments along an altitudinal transect	95
	Cultivars included in the genotype by environmental experiment	96
	Potato labor calendar for the main and secondary seasons	98
Table 4.5:	Percentages (%) of fields managed with specific tillage systems (8 different cultivars)	99
Table 4.6 :	Number of potato fields per household: total, native-floury, native-bitter, improved	100
Table 4.7 :	Total potato cropping area (m²) per household: total, native-floury, native-bitter, improved	101
Table 4.8 :	Potato cropping area (m²) per field: total, native-floury, native-bitter, improved	101
Table 4.9 :	Number of potato cultivars per field: total, native-floury, native-bitter, improved	102
Table 4.10 :	Altitudinal distribution (%) of potato cropping area for specific cultivars (100 m intervals)	107
Table 4.11 :	Intended purpose of native-floury potato field produce and correlation coefficients for infraspecific field diversity	107
Table 4.12 :	Basic soil characteristics for the four environments	108
Table 4.13 :	Average, minimum and maximum temperature and humidity by environment (altitudinal transect, community of Villa Hermosa, Huancavelica)	108
Table 4.14 :	Additive main effect and multiplicative interaction analysis (AMMI) for total and marketable tuber yield (g/plant), and total and marketable number of tubers per plant	110
Table 4.15 :	Means of the cumulative variables, environments (E) and genotypes (G), and environment and genotype coordinates of the first and second IPCA axis	111

Table 4 16	Means of the cumulative variables, environments (E) and genotypes (G),	112
14016 4.10	and environment and genotype coordinates of the first and second IPCA	112
	axis	
Table 5.1:	Sample sizes obtained with participatory cartography	120
	Tendencies for crop areal distribution in 8 communities (1995-2005)	120
		121
	Tendencies for the areal distribution of potato cultivar categories in 8 communities (1995-2005)	
Table 5.4 :	Tendencies for the areal distribution of specific potato cultivars in	121
Table 5.5	8 communities (1995-2005)	122
	Most frequent rotation designs by cultivar category	123
	Fallowing rates for potato by altitudinal range and cultivar category	124
Table 5.7 :	Characteristics of the 1975 sectoral fallow systems and their posterior abandonment	126
Table 5.8 :	Sectors, crops and fallow periods of Pongos Grande's current sectoral	130
	fallow system	
Table 6.1 :	Number of seed lots kept in storage by individual households between	140
	harvest and planting	
Table 6.2 :	Average rates of virus infection in seed stocks of selected farmer families	141
	Percentages of households having acquired / provided seed of native	142
	cultivars	
Table 6.4 :	Quantities of seed of native cultivars acquired and provided by households	143
Table 6.5 :	Average number of native cultivars exchanged per transaction	143
Table 6.6 :	Total number of native cultivars exchanged by relative frequencies	143
	of exchange	
Table 6.7 :	Commonly used sources for seed exchange of native potato cultivars	144
Table 6.8 :		145
Table 6.9 :	Number of different cultivars offered at the regular markets in	146
	Huancavelica	
Table 6.10:	Kind of seed offered by vendors who offered seed potatoes for sale at	147
	regular markets	
Table 6.11:	Details of individual seed transactions	148
Table 6.12:	Farmers perception about the portion of exhibiting farmers sharing seed	149
	at the biodiversity seed fairs	
Table 6.13:	Details of farmers who had exchanged seed at biodiversity seed fairs	150
	Percentage (%) of farmers having lost all potato seed and volumes stored	151
	compared to a normal year	
Table 6.15:	Relative importance of different mechanisms of seed acquisition between	154
	May - December 2007	
Table 6.16:	Quantities of seed exchanged per acquisition	155

Table 6.17 :	Number and type of cultivars acquired by individual households involved in acquisitions between May - December 2007	156
Table 7.1 :	Under five years of age malnutrition for Peru's main Andean departments (1996/2000)	164
Table 7.2 :	Common native-floury potato cultivars used for nutritional analysis	165
Table 7.3 :	Common native-bitter potato cultivars used for nutritional analysis	166
Table 7.4 :	Distribution of the sample size by period, community and target group	167
Table 7.5 :	Analysis of variance for the nutrient content of fresh and boiled tubers (directly after harvest)	168
Table 7.6 :	Dry matter, gross energy, crude protein, iron and zinc content of native-floury potato cultivars from Huancavelica	170
Table 7.7 :	Analysis of variance for nutrient content of boiled tubers after storage	171
Table 7.8 :	Gross energy, crude protein, iron and zinc content of boiled unprocessed tubers and boiled white <i>chuño</i> samples	173
Table 7.9 :	Average daily potato intake (g / day) by period enquiry	174
Table 7.10 :	Average daily energy, protein, iron and zinc intake for women by period of inquiry	176
Table 7.11 :	Average daily energy, protein, iron and zinc intake for children by period of inquiry	176
Table 7.12 :	Coverage of the total food and potato intake compared to recommended requirements	178
Table 7.13 :	Food items / dishes associated with being poor versus not poor	180

List of Figures

	Location of the communities where research was conducted	32
Figure 2.1:	Fully determined ploidy distribution (2003-04 & 2004-05) for farmer	45
	community subpopulations and the overall regional population	
Figure 2.2:	Fully determined species distribution (2003-04 & 2004-05) for farmer	47
	community subpopulations and the overall regional population	
Figure 2.3:	Unweighted Neighbor Joining (NJ) dissimilarity tree constructed with	51
	DARwin 4.0 and its topology (Jaccard's coefficient) for 989 accessions	
	representing the total fingerprinted population (18 SSR primers)	
Figure 2.4:	Graphic display of a Principal Component Analysis (PCA) and Unweighted	56
	Neighbor Joining (NJ) dissimilarity tree comparing the total in-situ	
	collection (n=989; Huancavelica department) with a CIP's core ex-situ	
	collection (Huancavelica, Ayacucho and Lima departments)	
Figure 3.1:	Simplified scheme of the potato indigenous knowledge system in	62
	the Andes	
Figure 3.2:	Basic folk taxonomic scheme of the potato in Huancavelica	70
Figure 3.3:	Six common folk specific taxa from Huancavelica	72
Figure 3.4:	Six folk varietals (cultivars) belonging to the folk specific taxon Pasña	72
Figure 3.5:	UPGMA dendrogram (DIST coefficient) for 165 accessions belonging to	74
	9 cultivar groups and 2 individual cultivars based on environmentally	
	stable morphological characters	
Figure 3.6:	Level of coherent clustering of folk specifics and varietals with	75
	morphological descriptors	
Figure 3.7:		76
	coefficient) for 190 accessions belonging to 9 cultivar groups and	
	2 individual cultivars based on 18 SSR primers	
Figure 3.8:	Level of coherent clustering of folk specifics and varietals with	77
	18 SSR markers	
Figure 3.9:	A total of 48 accessions from 9 folk specific taxa compared with formal	77
	species identification	
	: Frequencies of folk descriptor use for aboveground plant parts (FL & IL)	79
	: Frequencies of folk descriptor use for tubers (FL & IL)	79
Figure 3.12	: Percentage (%) of correct cultivar identifications by exposure to	81
	aboveground plant parts only (FL & IL)	
	: Percentage (%) of correct cultivar identification by exposure to tubers (IL)	81
Figure 3.14	:Total number of different vernacular names assigned to each cultivar	82
	sample	
Figure 3.15	: Relative importance of the predominant name assigned to each cultivar	83
	sample	
Figure 3.16	:The relative regional importance of the total number of names assigned	84
	to each sample	

_	Potato cropping calendar for the secondary and main season Average within field distribution of cultivar diversity - Huayta Corral / Villa Hermosa	97 103
Figure 4.3: Figure 4.4:	, , ,	104 104
Figure 4.5	Altitudinal distribution (%) of cropping area by cultivar category (50 m intervals)	105
Figure 4.6:	Altitudinal distribution (%) of potato fields for specific cultivars (100 m intervals)	106
Figure 4.7:	Biplot for total tuber yield per plant using genotypic and environmental scores (31 potato cultivars / 4 environments)	113
Figure 4.8:	Total yield (g / plant) for all cultivars across four environments	113
Figure 5.1:	Tendencies for total area planted with cultivar categories by altitudinal range (150 m intervals)	122
Figure 5.2:	Fields and their cultivar category content for an 11-year rotation sequence - exclusivity and non-exclusivity for cultivar category content by altitudinal range	124
Figure 5.3:	Fields and their cultivar category content for an 11-year rotation sequence - exclusivity / non-exclusivity profile map for the community of Tupac Amaru	125
Figure 5.4:	Laymi sectors of the neighboring communities of Pongos Grande and Allato - 1975	129
Figure 5.5:	<i>Laymi</i> sectors of the neighboring communities of Pongos Grande and Allato - 2005	129
Figure 6.1:	Map of the localities where specific methods were applied	138
Figure 6.2:	Most frequently used mechanisms of seed acquisition and provision	144
Figure 6.3:	· · · · · · · · · · · · · · · · · · ·	145
Figure 7.1:	Average daily potato intake by weight (g / day) for women by community and period of inquiry	175
Figure 7.2:	Contribution of food sources to total energy, protein, iron and zinc intake of women	177
Figure 7.3:	Contribution of food sources to total energy, protein, iron and zinc intake of children	177

List of Boxes

Box 5.1: The case of the abandonment of Tupac Amaru's sectoral fallow system	126
Box 5.2: The case of the survival of Pongos Grande's sectoral fallow system	128



Introduction

Stef de Haan¹

¹ International Potato Center (CIP), Avenida La Molina 1895, Lima 12, Peru, s.dehaan@cgiar.org

1.1 Justification

On-farm or in-situ conservation has become a well established and recognized approach for crop genetic resource conservation (Almekinders and De Boef, 2000; Bretting and Duvick, 1997; Brush, 1989, 2000; Engels et al., 2002; Friis-Hansen, 1999; Henry, 2006; Partap and Sthapit, 1998; Smale, 1998; Wood and Lenné, 1999). A few decades ago, at the start of the green revolution, it was considered inevitable that modern cultivars¹ from breeding programs would almost completely replace native cultivars maintained by farmers in centers of crop origin (Brush, 2004). However, the "wipe out" doom scenario did not fully fulfill itself and millions of farmers around the world still actively grow and maintain ancestral cultivars of diverse crop species. Nowadays in-situ conservation is valued as complementary to global ex-situ conservation. It supports ongoing crop evolution while maintaining dynamic indigenous knowledge systems that surround crop genetic resources (Frankel et al., 1995; Maxted et al., 1997; Soleri and Smith, 1999). The theoretical, conceptual and developmental framework of in-situ conservation is still evolving but has advanced considerably during the last decade (Alvarez et al., 2005; Bellon, 2001, 2004; Brush, 2004; CIP-UPWARD, 2003; de Boef, 2000; Jarvis et al., 2000a, 2000b; Maxted et al., 1997; Maxted et al., 2002).

Brush (2000) distinguishes between two types of in-situ conservation. First, the persistence of crop genetic resources in areas where everyday practices of farmers maintain diversity on their farms. This type of in-situ conservation is "farmer-driven" and both a historical and ongoing phenomenon (Brush, 2000; Zimmerer, 1993). The second type concerns Research & Development (R&D) strategies designed to foment in-situ conservation by farmers. This type of in-situ conservation is "externally driven" and implemented by special projects, NGO's and governmental agencies, among others. The two types of *in-situ* conservation are connected in the sense that the success of externally driven strategies arguably depends on a good understanding of farmer-driven in-situ conservation. The other way around, the impact of externally driven strategies on farmer-driven in-situ conservation should preferably be well understood so that R&D interventions can become increasingly intelligent and targeted.

1.2 Conceptual framework

This thesis investigates multiple dimensions of farmer-driven in-situ conservation of the cultivated potato and the contemporary context in which it takes place. A main difference

The term "cultivar" is used throughout this thesis and is defined as "an assemblage of plants that has been selected for a particular attribute or combination of attributes, and that is clearly distinct, uniform and stable in its characteristics and that, when propagated by appropriate means, retains those characteristics (Brickell et al., 2004)". A cultivar can either be ancestral (synonymous to: native, traditional or indigenous landrace or variety) or modern (synonymous to: improved or high-yielding variety).

between *in-situ* conservation efforts focusing on crop wild relatives and cultivated genetic diversity relates to the inherent anthropogenic nature of the latter. Fundamentally, cultivated genetic diversity cannot be maintained *in-situ* without its active management by man while crop wild relatives are ideally left uninterrupted without human interference (e.g. habit destruction) which would put at risk their long term survival (Heywood *et al.*, 2007; Jarvis *et al.*, 2008; Maxted *et al.*, 2008). It is doubtful that conservation *perse* motivates most farmers to maintain high levels of potato genetic diversity. Nevertheless, there are indications that individual farmers may accumulate and maintain diversity for "conservation" purposes. However, in general, farmer-driven *in-situ* conservation can be seen as the outcome of livelihood strategies that actively use and rely on crop genetic diversity (Brush, 2004).

In this study, farmer-driven *in-situ* conservation of potato, i.e. that which is being grown by farmers, is investigated at different system levels from alleles, cultivars, and botanical species up to agroecology as well as overarching links to seed and food systems. The dimensions of time and space are inferred upon by taking into account both annual and longer-term spatial patterns within the Andean environment. The thesis also aims to link the diversity found in farmers' fields and its temporal-spatial distribution to a series of farmer-based drivers, such as changes in land use, and external drivers, e.g. biotic and abiotic stress and markets. Components of farmer-driven *in-situ* conservation are "mirrored" against each other to gain insights into their relationships, e.g. formal versus indigenous biosystematics and *in-situ* versus *ex-situ* conservation. The study of these different elements of farmer-driven *in-situ* conservation of the potato is multidisciplinary in its basic conceptual approach and integrates different methodologies and tools while focusing on the selected dimensions described below.

1.2.1 Inventory of diversity

While distribution patterns of cultivated potato species are well defined (Correll, 1962; Hawkes, 1990; Hawkes and Hjerting, 1989; Huaman and Spooner, 2002; Ochoa, 1990, 1999, 2003; Sauer, 1993), the same is not true for the fine grained scale of cultivar diversity. Andean farmers in Peru are estimated to conserve up to 3,000 distinct native cultivars based on passport data from the world potato genebank held at the International Potato Center. However, beyond the general notion that cultivar diversity is particularly high in the central and southern Peruvian Andes, little is known about the contemporary distribution of infraspecific diversity within specific regions. The characterization and comparison of populations of native cultivars being maintained through farmer-driven *in-situ* conservation is important in order to define the "object of conservation" (Brush *et al.*, 1995). This is affirmed by Maxted and Hawkes (1997) when they point out that "as a matter of urgency, a chain of genetic reserves to conserve cultivated potatoes should be established throughout the Andes in areas with high levels of genetic diversity".

Cultivar populations in the hands of farmers in Vavilov centers of crop origin and diversity are commonly reported to be subject to genetic erosion resulting in the loss of alleles (Frank *et al.*, 2002; Harlan, 1975; Ochoa, 1975) and ongoing evolution leading to the gradual creation of new genotypes or alleles (Altieri, 1987a, 1987b; Mann, 2004; Maxted *et al.*, 1997; Vavilov, 1992). The occurrence of genetic erosion, when defined as the loss of alleles and gene complexes from *in-situ* populations, is generally difficult to substantiate because of a lack of baseline data needed for comparison over a sufficient timeframe (Brush, 2004). Therefore relatively few studies have been able to provide quantitative evidence to sustain or reject the occurrence of genetic erosion (e.g. Huang *et al.*, 2007). Differences between the contents and structures of genebank collections and contemporary cultivar populations in the hands of farmers, from the same geographical origin, are little known (for an exception concerning wild potato species see Del Rio *et al.*, 1997).

1.2.2 Farmers' classification

A better understanding of the interface between researcher and farmer systems of

agrobiodiversity classification can provide important insights that are essential for *in-situ* conservation of crop genetic diversity (Bellon *et al.*, 1998; Emshwiller, 2006; Laird, 2002; Nuijten and Almekinders, 2008; Orlove and Brush, 1996; Tamiru, 2006). In order to understand how farmers perceive the "object of conservation" it is important to enhance our understanding of the way farmers themselves classify, distinguish and name agrobiodiversity. Three levels of inquiry can be distinguished. First, folk taxonomy or the recognition of folk ranks and taxa (Berlin, 1992). Such classifications have been proposed for the cultivated potato in the Andes, but differ among each other (e.g. Brush, 1980; La Barre, 1947; Zimmerer, 1996). Second, folk descriptors used to recognize and distinguish among distinct cultivars. This fine grained level of classification has generally received little attention, but is potentially valuable as it represents the local knowledge necessary to distinguish between the principal units of *in-situ* conservation: cultivars. Third, indigenous nomenclature involving the ethnolinguistic structure of vernacular cultivar names and its inherent logic and consistency. With few exceptions (e.g. Quiros *et al.*, 1990), the relation between formal and farmer systems of classification of the potato in its center of origin have been little studied.

1.2.3 Land use practices and patterns

The Andean cropping environment is extremely diverse and farmers often manage multiple production zones (Lehman, 1982; Mayer, 1981; Murra, 2002; Terrazas and Valdivia, 1998). An adequate understanding of the logic underlying the annual and long-term temporal-spatial dynamics of cultivated agrodiversity managed by man is important in order to potentially spot tendencies and trends which may be detrimental or favorable for conservation. Cropping calendars, field scattering practices and environmental adaptation determine the yearly spatial patterning of diverse genotypes while long-term spatial dimensions and changes are potentially reflected in land use changes (Halloy *et al.*, 2006; Zimmerer, 1999). Selected temporal and spatial dimensions have been researched at the species level (e.g. Brush, 1977; D'Altroy, 2000). Yet, they have been relatively little investigated at the infraspecific level where conservation units (genotypes, cultivars) are particularly relevant for *in-situ* conservation (for exceptions see Perales *et al.*, 2003; Zimmerer, 1998, 1999).

1.2.4 Farmer seed systems

Native cultivars of diverse Andean crops, including the potato, are predominantly reproduced and exchanged through farmer seed systems (Ezeta, 2001; Thiele, 1999). Understanding the nature and operations of farmer seed systems is central to the in-situ conservation of infraspecific diversity (Hodgkin and Jarvis, 2004); partially because these systems potentially supply seed of biodiverse cultivars and acceptable quality widely through decentralized mechanisms (Almekinders and Louwaars, 1999; Bertschinger, 1992; Thiele, 1999; Tripp, 2001; Zimmerer, 2006). The farmer seed system partially determines the efficiency and sustainability of farmer-driven in-situ conservation as seed health, availability and distribution patterns characterize the long term viability of diverse cultivar populations. Little is known about the organization of seed stores and how this is related to the infraspecific diversity farmers maintain. The same is true for the phytosanitary status of biodiverse farmer produced seed of Andean tuber crops (for exceptions see Bertschinger, 1992; Bertschinger et al., 1990). Seed procurement through social networks is an important characteristic of farmer seed systems (Badstue, 2006; Badstue et al., 2005; Boster, 1986). Yet, there is a general knowledge gap concerning the cultivar contents of predominant seed flows and how relative cultivar richness varies by events or mechanism, e.g. direct farmer-to-farmer exchange or transactions at regular market or biodiversity seed fairs. Resilience has been reported as one of the key characteristics of farmer seed systems (Sperling et al., 2008). However, how farmers cope with severe shocks to seed systems in areas where high levels of cultivar diversity are conserved remains relatively underexplored.

1.2.5 Food systems

Long-term farmer-driven *in-situ* conservation of crop genetic diversity is most likely best sustained by usefulness and actual use of the genetic resources in question. It is therefore likely that use rationales are primary drivers underlying farmer-driven *in-situ* conservation. The diversity of uses of infraspecific diversity is often particularly rich in the centres of crop origin and diversity (Sandstrom, 1991; Schultes and Von Reis, 1995). The most obvious use of crop genetic diversity is embedded within subsistence food systems (Graham *et al.*, 2007), even though agroecosystem services, medicinal, ritual and other uses may provide additional use value (Collins and Qualset, 1998; Jarvis *et al.*, 2007; Valdizán and Maldonado, 1922). The role of infraspecific diversity within subsistence food systems as expressed through variability of the nutrient content of native cultivars, dietary intake of infraspecific diversity and culturally established preference traits merits exploration. Links drawn between biodiversity and nutrition generally focus on species rather than cultivar diversity (e.g. Toledo and Burlingame, 2006). Relatively little attention has been given to the potential role of infraspecific diversity and its contribution to food security (Johns, 2002; Johns *et al.*, 2006; Thrupp, 2000).

1.3 Research questions and thesis objective

The research presented in this thesis specifically focuses on farmer-driven *in-situ* conservation in order to obtain a better understanding of what it is that farmers conserve, how farmers themselves classify agrobiodiversity of the potato, how infraspecific diversity is temporally and spatially patterned within the agricultural landscape and through farmer seed system management, and the role of infraspecific diversity from a use-perspective with particular emphasis on food systems and human nutrition.

General and specific research questions follow from the conceptual framework and, differentiating between the different system components and dimensions maintained throughout the thesis, read as follows:

- 1. What is it that farmers conserve from a formal biosystematics perspective? How many cultivated potato species and cultivars are conserved at different population levels? How does the population structure of a large contemporary *in-situ* collection compare to a geographically restricted *ex-situ* core collection?
- 2. How do Andean Quechua farmers themselves classify, distinguish and name agrobiodiversity of the potato from an indigenous biosystematics perspective? What is the system of folk taxonomy, folk descriptors and indigenous nomenclature commonly applied to infraspecific diversity of the potato?
- 3. What characterizes the contemporary annual spatial management of potato infraspecific diversity? How are the potato cropping and labor calendars patterned? How do field scattering practices relate to farmer employment of cultivar diversity? Is differential management of native cultivars based on niche adaptation?
- 4. How do land use changes affect the temporal-spatial distribution of potato infraspecific diversity? Are current land use tendencies and variations of household-based and sectoral rotation designs detrimental or favorable for continued *in-situ* conservation of infraspecific diversity?
- 5. How do farmer seed system components relate to infraspecific diversity? How are seed stores organized and does this reflect rationales underlying differential management at the field level? Do viruses limit seed health of native cultivars? How does seed procurement of native cultivars take place and what are the roles of markets and seed fairs? Is the farmer seed system able to respond to severe shocks?

6. What is the role of potato and its infraspecific diversity within the human diet? Do different cultivar categories² contribute evenly to the highland diet? What are the most notable cultural particulars of potato infraspecific diversity within the Andean food system?

Taking these questions into account the overall objective of this study is to enhance our understanding of farmer-driven in-situ conservation of potato infraspecific diversity and the context in which it takes place. This in turn will hopefully provide useful lessons for R&D interventions which aim to foment and support conservation in balance with farmer's own ongoing maintenance of infraspecific diversity as part of their livelihood strategies. To incorporate variable in-situ crop-conservation programs into development planning for montane regions requires thoroughly assessing the contingent conditions for continued production (Zimmerer, 1992).

1.4 Research methods

Field research was conducted between October 2003 and September 2006 within the framework of the project "Conservation and Sustainable Use of the Agrobiodiversity of Native Potatoes" financed by the Government of Spain through its National Institute of Research on Agrarian and Food Technology (INIA) and implemented by the International Potato Center's Germplasm Enhancement and Crop Improvement division (CIP - GECI). The implementation of the project was coordinated by the author of this thesis with the active collaboration of numerous colleagues from different disciplinary backgrounds and a permanent team of two Quechua speaking fieldworkers. A combination of different methods was used to investigate selected dimensions of farmer-driven in-situ conservation. The methods are described in general in this introductory chapter, and a more detailed description of materials and methods is offered in each of the research chapters of this thesis.

1.4.1 Germplasm collection

Germplasm used in the research was obtained from farmer families and collections were maintained on the fields of these same families. Accessions taken to greenhouse facilities for microscopy, flow cytometry, double checking of species identification and ELISA tests (Enzyme-Linked Immunosorbent Assay) were eliminated after laboratory work (chapters 2 and 6). The previously reported species Solanum phureja (Ochoa, 2003, p.56-57) was not encountered within the farmer family collections accessed. Therefore, two collections trips (2005) were undertaken to specifically search for *S. phureja* (chapter 2).

1.4.2 On-farm trials

On-farm field trials were conducted in close collaboration with farmer families. During three subsequent agricultural seasons (2003-2006) a total of 38 on-farm trials for the characterization of farmer family in-situ populations of native cultivars were conducted (chapter 2). A genotype by environment (GxE) experiment was conducted (2004-2005) following an altitudinal transect along a slope in one highland community. A total of 31 cultivars were planted in four altitude differentiated environments covering an altitude amplitude of 574 m to investigate levels of microhabitat adaptation (chapter 4).

² The term "cultivar categories" is used throughout this thesis and refers to three categories commonly recognized by Andean farmer and which, at the same time, typically coincide with a complex of botanical species: 1. native-floury cultivars (S. tuberosum subsp. andigena, S. chaucha, S. stenotomum and S. goniocalyx), 2. native-bitter cultivars (S. juzepczukii, S. ajanhuiri, S. curtilobum), 3. improved cultivars (S. tuberosum subsp. tuberosum).

1.4.3 Greenhouse facilities

In order to facilitate microscopy, flow cytometry and double checking of species identification (chapter 2), duplicates of most farmer family *in-situ* populations were installed in greenhouses at the International Potato Center's (CIP) experimental stations La Molina and Santa Ana in Lima and Huancayo respectively. Greenhouse facilities were also used to grow plants from farmer tuber seed samples of multiple native cultivars in order to determine the presence of viruses (chapter 6).

1.4.4 Laboratory

Laboratory facilities at the International Potato Center (CIP) were used for high throughput genotyping, microscopy and flow cytometry (chapters 2 and 3). ELISA tests (Enzyme-Linked Immunosorbent Assay) for selected potato viruses (APMoV, PLRV, PMTV, PVY and PVX) were conducted in CIP's virology laboratory in order to determine virus infection rates within seed stocks of diverse native cultivars (chapter 6). The nutrient contents (dry matter, energy, protein, iron and zinc) of frequently consumed native-floury and native-bitter cultivars were determined using laboratory facilities and services of nutrition laboratories at CIP, the National Agrarian University La Molina (UNALM, Peru) and the University of Adelaide, Australia (chapter 7).

1.4.5 Characterization of in-situ cultivar populations

Farmer family *in-situ* populations of native cultivars were used for morphological and molecular characterization while ploidy levels determined through microscopy and flow cytometry in combination with morphological keys were used to determine botanical species (chapter 2).

1.4.6 Surveys

A series of semi-structured surveys were conducted during and after the 3-year period of field research (2003-2006):

- 1. A baseline survey to obtain basic demographic information about the research communities (2003-2004).
- 2. A survey to characterize the annual potato cropping and labor calendars (2004-2005; chapter 4).
- 3. A survey inquiring about two separate periods of seed exchange (acquisition and provision) of native cultivars by farmers (2004; chapter 6).
- 4. A survey at regular markets aimed to gain insight into the role of markets for seed provision of native cultivars (2005; chapter 6).
- 5. A survey at biodiversity seed fairs to gain insight into the role of fairs for seed provision of native cultivars (2005-2006: chapter 6).
- 6. An additional survey designed to characterize seed procurement following a severe regional out-off-season frost resulting in seed stress (2007-2008; chapter 6).
- 7. Participatory poverty analysis workshops and surveys following an adapted "stages of progress" methodology (2005; chapter 7).

1.4.7 Sampling exercises

A participatory "field scattering" sampling and cartography exercise was implemented (2004-2005) to determine the cultivar content and georeference potato fields of 122 households from 8 communities. The data obtained was used to determine the annual altitude-determined spatial arrangements of cultivars categories and individual cultivars (chapter 4). Sampling exercises were conducted in farmer seed stores (2004-2005) in order to determine how stores are internally organized and how this relates to the maintenance and management of infraspecific diversity (chapter 6). Random tuber seed samples of each native cultivar belonging to 22 conservationist farmers were used to determine virus infection rates (chapter 6).

1.4.8 Ethnobotanical inquiry

Folk taxonomy of the potato was researched through grouping exercises with farmer families, participant observation, and comparison of farmer-recognized groups with formal classification (chapter 3). The use of folk descriptors by Quechua farmers for above- and below ground plant parts was investigated by applying free- and indicated listing exercises in farmer fields and stores (chapter 3). Further, native cultivar nomenclature was researched applying a nomenclature survey with regional fixed cultivar samples, basic ethnolinguistic analysis of regional names and participant observation (chapter 3). Participant and ethnographic observation as a research methodology was used to investigate selected cultural connotations underlying the consumption of diverse rather than single potato cultivars (chapter 7).

1.4.9 Participatory cartography

Participatory cartography, also commonly referred to as participatory GIS, was applied (2005-2006) to investigate selected elements of land use and their relation to *in-situ* management of infraspecific diversity of the potato:land use tendencies between 1995 and 2005, rotation designs and intensity from 1995 till 2005, and the evolution of sectoral fallow systems between 1975 and 2005 (chapter 5).

1.4.10 Nutrition and dietary intake

A food intake study was conducted in order to quantify and characterize the contribution of potato and other food sources to the diet of children between 6 and 36 months of age and their mothers (2004-2005). The specific method consisted of direct measurement of food intake by weight during a 24 hour period for each of 77 households (mothers and children) during two contrasting periods: relative food abundance versus food scarcity (chapter 7). Additionally, the overall nutritional status of 340 children was determined at schools through the registration of age and measurement of weight and height (chapter 7).

1.4.11 Research ethics

Agreements of previous informed consent were signed between the research communities and the International Potato Center (CIP) in accordance with Peru's legislation concerning the regime of protection of the collective knowledge of indigenous peoples related to biological resources (law 27811). In case of particular studies, such as the food intake study, agreements of previous informed consent were signed with each participating household. All the results of the research were shared with the communities and participating households (see CIP, 2006; Anderson and Winge, 2008, pp. 23-25).

1.5 Study area

The study of crop genetic resources is especially valid in areas of crop domestication, where diversity is concentrated and where farmers maintain native cultivars of ancestral crop populations and the human knowledge and practices that have shaped this diversity for generations (Brush, 1991). The department of Huancavelica in the central Peruvian highlands is such an area, where native Andean crop species, their wild relatives and indigenous Quechua farmers have coexisted for centuries.

1.5.1 A brief history

Huancavelica was founded in 1572 after the Spanish conquistadores learned of the existence of a mercury mine in 1564 from a local Indian called Nahuincopa (Carrasco, 2003). The mining center of Santa Barbara became the principal supplier of mercury in Latin America and was essential for the exploitation of silver in colonial mining centers such as Potosi in Bolivia (Contreras, 1982).

Till today Huancavelica is known as "La Villa Rica de Oroposa" (the rich town of mercury; see Salas Guevara, 1993). Huancavelica's history as a mining center from 1564 till 1786 represents more than two centuries of Indian exploitation and genocide. The mine had the highest mortality rate in the whole of Latin America because of the toxicity of mercury and inhumane working conditions (Brown, 2001; Whitaker, 1941). The Spanish elite recruited its workforce by forcing local Indians to work. Indians were "recruited" on the countryside, chained and put to work as slaves at a time when the region had already been affected by demographic collapse as a consequence of disease (Cook, 1981).

After the closure of the Santa Barbara mine the fate of Huancavelica's indigenous population continued to be plaqued with oppression. Most of its territory was managed by large haciendas belonging to the colonial and mestizo elite (Carrasco, 2003: Favre, 1976: Sabogal, 1952). The local population had to work for the haciendas and had limited access to land to sustain their own minimal needs for food. This situation only changed as recently as 1969 when the leftwing military government of Juan Francisco Velasco Alvarado initiated a national agrarian reform program converting the haciendas into state run cooperatives (Guillet, 1974, 1979; Long and Roberts, 1979; Piel, 1995). Most of the cooperatives disintegrated during the 1980's leading to the redistribution of land to farmer communities in Huancavelica. The process of regained autonomy of farmer communities over their territory coincided with an upsurge in rural violence when the Shining Path (Sendero Luminoso), a Maoist inspired querilla movement, largely took control of the department of Huancavelica (Stern, 1998). Between 1981 and 1992 Huancavelica was closed off from the outside world. Being declared an emergency zone, its largely indigenous population was subject to human rights violations from both the Peruvian army and the Shining Path resulting in the death and displacement of thousands of people (CVR, 2003; Scott Palmer, 1994). Only since 1995 has relative calm returned to Huancavelica's countryside.

1.5.2 Present situation

Huancavelica is one of Peru's 24 departments and is located in the central Andes surrounded by the departments of Ayacucho (south), Ica (west), Lima (north-west) and Junín (north, north-east). Politically the department is subdivided into 7 provinces, 94 districts and over 500 farmer communities. The department covers an area of 22,131 km², representing 6.1% of the total land area covered by the Peruvian Andes. Huancavelica is inhabited by 447,055 inhabitants; this represents an overall population density of 20.2 persons per km² (INEI, 2005). About 80% of Huancavelica's territory is located between 3,000 and 4,500 m above sea level and 73.9% of its population lives in the countryside (Rubina and Barreda, 2000). Poverty rates in Huancavelica are the highest in Peru (Luna Amancio, 2008; MEF, 2001). In 2001, 74.4% of the total population was considered to be extremely poor (INEI, 2002). Chronic malnutrition (stunting) affects more than 50% of children under 5 years of age while acute malnutrition affects slightly less than 1% (INEI, 1996, 2000).

A total of 86,003 individual farm units in Huancavelica depend on agriculture as its main economic activity (Rubina and Barreda, 2000). Smallholder farming systems in the department are typically mixed, integrating both livestock and crop husbandry (Ossio and Medina, 1985). Most communities maintain communal landholdings for cropping or as pasture land. Average land holdings fluctuate between 0.5 and 3.5 hectares per household (Alfaro *et al.*, 1997). Potato is the principal crop and annually occupies approximately 27% of the total cultivated area followed in importance by barley, wheat, maize, fababeans and peas (Rubina and Barreda, 2000). Mixed livestock populations kept by smallholder farmers in Huancavelica include alpacas, lamas, guinea pigs, cows, sheep and pigs.

1.5.3 Research communities

Field research was conducted in 8 farmer communities following a north-south transect through

the department of Huancavelica and covering 4 out of its 7 provinces (table 1.1; fig. 1.1). Communities were selected on the basis of distribution and distance along the north-south transect, tradition of potato cultivation, ethnicity, and relative distance from major markets or cities. Four centers of two communities each represent modestly contrasting research areas. All communities are organized as semi-autonomous indigenous comunidades campesinas managed by a locally elected president and at the same time part of municipalities corresponding to the main official geopolitical structure.

Table 1.1: Basic characteristics of the research communities (Huancavelica, Peru; northsouth transect)

Community	Province	District	Transect	Altitude Range (meters above H sea level)	No. of louseholds ¹	Average Household Size ² (n=319)
Tupac Amaru Huayta Corral Villa Hermosa Pucara Dos de Mayo Libertadores Allato	Tayacaja Tayacaja Huancavelica Huancavelica Huancavelica Acobamba Angaraes	Ahuaycha Acraquia Yauli Yauli Yauli Paucará Lircay	North North Central Central Central Southeast South	3,500-4,300 3,850-4,500 3,500-4,500 3,500-4,500 3,800-4,400 3,700-4,400 3,500-4,200	46 56 70 60 24 55	5.7 5.0 5.4 4.4 5.7 5.3 4.1
Pongos Grande	Angaraes	Ccochaccasa	South	3,600–4,300	34	5.0

Sources: 1Poverty study (2005) and community registers; 2Base line study (2003/2004)

The communities of Tupac Amaru and Huayta Corral are located closest to the city of Huancayo (department of Junín; 350,000 inhabitants) where large volumes of potatoes are traded at the wholesale market to supply Lima. Both communities interact frequently with this major urban market. The communities of Villa Hermosa and Pucara are located close to the town of Huancavelica (40,000 inhabitants) and regionally recognized for the numerous native potato cultivars grown by its farmers. Both communities interact regularly with the medium-size urban markets of the town of Huancavelica. Dos de Mayo and Libertadores are part of the Chopcca region and ethnic group with the same name. The Chopcca region harbors 16 farmer communities. Interaction with the market mainly occurs at the rural weekend markets of Paucará and Yauli. The Chopcca region is characterized by a particularly strong indigenous identity and organization. Allato and Pongos Grande are located close to the small town of Lircay (capital of the Angaraes province; 3,000 inhabitants). Pongos is regionally recognized as a source of high quality native cultivars which are predominantly offered for sale in Lircay and the mining center of Ccochaccasa.

JUNIN Huayta Corral Tupac Amaru LIMA Dos de Mayo Libertadores Villa Hermosa Pucara Pongos Grande Allato HUANCAVELICA CASTROVIRREYNA Index Border of Departments Border of Provinces Research Locality AYACUCHO Kilometers 60

Figure 1.1: Location of the communities where research was conducted

1.6 The potato crop

The department of Huancavelica is a major center of diversity of the cultivated potato with all cultivated species, except *Solanum ajanhuiri*, reported within its territory (Ochoa, 1999, 2003; Hawkes, 1988, 1990, 1992; Ugent, 1970). Huancavelica has been reported to be a "hotspot" of cultivar diversity (Huamán, 2002; Torres, 2001), yet no systematic inventories of the department's

infraspecific diversity exist. Between 1990 and 1998 the annual average potato cropping area in Huancavelica covered 11,681 ha, representing 4.5% of Peru's total annual potato cropping area of approximately 260,000 ha (Egúsquiza, 2000). Average yields fluctuated between 7.7 and 8.6 tons per hectare for this same period (OIA-MINAG, 1998).

The presence of at least 7 wild potato species has been reported in Huancavelica, including *Solanum acaule, 5. amayanum, 5. bill-hookeri, 5. bukasovii, 5. gracilifrons, 5. medians* and *5. huancavelicae* (Fuentealba, 2004; Ochoa, 2003; Salas, pers. comm.; Spooner *et al.*, 1999). *5. acaule* and *5. bukasovii* are widely distributed throughout the department while the other species are characterized by more restricted geographical distribution patterns (Hijmans *et al.*, 2002).

1.7 The people

The department of Huancavelica is ethnically Quechua. Quechua Indians (3,200,000 persons) are the largest and most widely distributed indigenous group living in the Peruvian Andes followed by the Aymara (441,743 persons; southern Peru) and Jacaru indigenous peoples (700 persons; central-western Peru; Chirinos, 2001). Quechua was the official language of the Incas (Salomon and Schwartz, 2000). An average of 67% of Huancavelica's population has the Quechua language as its mother tongue (Rubina and Barreda, 2000). Many male Quechua speakers are bilingual managing Spanish as a second language while female Quechua speakers are predominantly monolingual.

Quechua indigenous identity in Huancavelica is strong and expressed through a variety of cultural particulars, including language, communal organization and typical dress (Marroquín, 1968). As a consequence of various centuries of oppression Huancavelica's Quechua population is generally wary towards outsiders. Social inequality is still widespread in Peru's society and Quechua Indians in Huancavelica are among the poorest of Peru's population (MEF, 2001; Rubina and Barreda, 2000). As direct descendants of the people who domesticated and diversified the potato crop they maintain a vibrant culture surrounding the potato crop.

1.8 Organization of the thesis

Chapter 2 provides a systematic inventory of potato genetic diversity. The species and infraspecific diversity of the potato in Huancavelica is characterized and quantified at different scales of conservation: farmer family, community, geographically distanced, regional, *in-* and *ex-situ* subpopulations. The levels of morphological and molecular diversity found within and between different populations are compared. The chapter compares systems of characterization (morphological versus molecular) and reflects upon differences between *in-* and *ex-situ* collections (genetic erosion, genotypes).

Chapter 3 explores three subsystems of the indigenous biosystematics of the potato: folk taxonomy, descriptors and nomenclature. An extensive literature review of indigenous biosystematics is provided. The predominant system of folk taxonomy (ranks and taxa) is described while selected folk specific and varietal taxa (cultivar groups and cultivars) are compared with formal systems of classification (morphological and molecular). The use of folk descriptors by farmers for the identification of cultivars is investigated at the level of flowering plants (aboveground plant parts) and tubers (belowground plant parts). Additionally, the system of cultivar nomenclature is explored for consistency and its basic ethnolinguistic structure.

The annual spatial management of potato diversity is presented in **chapter 4.** Cropping and labor calendars are described and compared taking into account the three different footplough-based tillage systems commonly used for potato cropping after periods of prolonged fallow. The relation between annual field scattering practices and the employment of different

cultivar mixtures is investigated. Further, the common notion of microhabitat adaptation of diverse native cultivars as an important factor underlying farmer-driven *in-situ* conservation is explored.

Chapter 5 investigates three specific dimensions of land use in order to gain insights into possible contemporary changes affecting the *in-situ* conservation of potato genetic resources: land use tendencies, rotation designs and their intensity, and sectoral fallow systems. Temporal and spatial (re)arrangements of cropping areas, including the area dedicated to particular crop species and potato cultivar categories, is explored for an 11-year timeframe (1995-2005) taking into the importance of altitudinal ranges inherent to highland agriculture. Predominant rotation designs and rotation intensities (fallowing rates) are compared by cultivar category, altitudinal range and research community (1995-2005). Additionally, the evolution and dynamics of sectoral fallow systems (potato diversity "hotspots") are compared over a 30-year period (1975-2005).

Selected components of farmer seed systems and potato infraspecific diversity are described in **chapter 6**. The internal organization of seed stores and its relation to the overall management of cultivar diversity is described. Seed health, with particular emphasis on virus infection rates, of seed tubers of diverse native cultivars is researched and discussed. The chapter simultaneously investigates seed exchange (provision and acquisition) of native cultivars and zooms in on the particular role of regular markets and biodiversity seed fairs. A special case of seed procurement after severe seed stress caused by out-off-season frost is explored.

Chapter 7 describes the role of biodiverse potatoes within the human diet of households in Huancavelica. Results of analysis of the nutrient content of commonly consumed native-floury (fresh versus boiled) and native-bitter (unprocessed boiled versus freeze-dried boiled) cultivars are presented. The influence of traditional storage on the nutritional composition of selected native-floury cultivars is described. The role of the potato and 3 cultivar categories within the human diet of children and women of fertile age is explored for 2 contrasting periods: food abundance versus scarcity. Further, selected cultural connotations related to the consumption of diverse rather than single cultivars are described.

Finally, **chapter 8** highlights the main findings of the thesis research and discusses implications for externally driven R&D-oriented *in-situ* conservation. Additionally areas of future research are suggested.

Species, morphological and molecular diversity of Andean potatoes in Huancavelica, central Peru

Stef de Haan¹, Jorge Núñez¹, Merideth Bonierbale¹ and Marc Ghislain¹

¹ International Potato Center (CIP), Avenida La Molina 1895, Lima 12, Peru, s.dehaan@cgiar.org

Keywords: Andean potatoes, species diversity, ploidy, morphological diversity, molecular diversity, molecular markers (SSR), Huancavelica department

Abstract

Botanical species and infraspecific morphological and molecular diversity represent different yet linked units of conservation. These units were used as the basis for the characterization and quantification of potato diversity at different scales of conservation: farmer family, community, geographically distanced, regional, in-situ and ex-situ subpopulations. Different methods and tools were combined for the characterization of native cultivars collected in the department of Huancavelica (Peru), including ploidy counts, morphological keys for species identification, morphological descriptor lists and genetic fingerprinting with microsatellite markers (SSR). Datasets were used for descriptive statistics, (dis) similarity analysis, dendrogram construction, cophenetic analysis, matrix correlations calculations (Mantel tests), and Analysis of Molecular Variance (AMOVA).

Farmers in Huancavelica maintain high levels of species, morphological and molecular diversity. All cultivated potato species with the exception of S. phureja and S. ajanhuiri proved to be present. Tetraploid species were most abundant followed by diploids, triploids and pentaploids. Morphological characterization of 2,481 accessions belonging to 38 in-situ collections resulted in the identification of 557 morphologically unique cultivars. Genetic fingerprinting of 989 accessions belonging to 8 in-situ collections maintained by farmer families resulted in the identification of 406 genetically unique cultivars. The principal source of molecular variation is found within rather than between geographically distanced and farmer family subpopulations. The regional in-situ and a geographically restricted subset of CIP's core ex-situ population share 98.84% of allelic diversity. Yet, in-situ collections contain numerous unique genotypes.

2.1 Introduction

2.1.1 Diversity in the field

The contemporary species, morphological or genetic make-up of *in-situ* populations of native potato cultivars in centers of diversity has only been systematically documented in few cases. Research on the structure and levels of variability in a potato's center of origin and diversity is important as it provides a base line for future comparison and has the potential to provide a better understanding of the units (alleles, cultivars, species) and scales (farmer family, geographically distanced, overall regional, and *ex-situ* versus *in-situ* populations) of conservation.

Farmers in the central and southern Peruvian Andes maintain considerable levels of infraspecific diversity within their potato crop because of the intrinsic and multiple functions this diversity provides for their livelihoods (Brush, 2004). The department of Huancavelica is a center of genetic diversity of potato (CIP, 2006; Huamán, 2002; Torres, 2001), yet no systematic inventories of potato diversity have been made as a consequence of the regions' relative isolation and past political instability. Huancavelica is located within the geographical distribution area of all cultivated potato species, with the exception of *Solanum ajanhuiri* (Ochoa 1999, 2003; Hawkes, 1988, 1990, 1992; Ugent, 1970).

2.1.2 Cultivated potato species

Diversity of the cultivated potato in the Andes is characterized by high levels of polymorphism, polyploidy and disputed taxonomic treatments (Hawkes, 1979; Huamán and Spooner, 2002; Spooner *et al.*, 2007). In this article, for practical reasons, we use the classification of Ochoa (1990, 1999) for the cultivated potato as commonly applied in CIP's genebank (CIP, 2006; table 2.1). Yet, it is recognized that this classification of species needs re-evaluation (Spooner *et al.*, 2007).

Table 2.1: Cultivated potato species and taxonomical equivalents

Ploidy	Ochoa (1990, 1999)	Hawkes (1990)	Huamán and Spooner (2002)	Spooner <i>et al.</i> (2007)
2 <i>n</i> =2 <i>x</i> =24	S. goniocalyx	S. stenotomum	S. tuberosum Stenotomum Group	<i>S. tuberosum</i> diploid Andigenum Group
	S. stenotomum	S. stenotomum	<i>S. tuberosum</i> Stenotomum Group	<i>S. tuberosum</i> diploid Andigenum Group
	S. phureja	S. phureja	S. tuberosum Phureja Group	<i>S. tuberosum</i> diploid Andigenum Group
	S. ajanhuiri	S. ajanhuiri	<i>S. tuberosum</i> Ajanhuiri Group	S. ajanhuiri
2 <i>n</i> =3 <i>x</i> =36	S. chaucha	S. chaucha	S. tuberosum Chaucha Group	<i>S. tuberosum</i> triploid Andigenum Group
	S. juzepczukii	S. juzepczukii	<i>S. tuberosum</i> Juzepczukii Group	S. juzepczukii
2 <i>n</i> =4 <i>x</i> =48	S. tuberosum subsp. andigena	S. tuberosum subsp. andigenum	S. tuberosum Andigenum Group	<i>S. tuberosum</i> tetraploid Andigenum Group
	S. tuberosum subsp. tuberosum	S. tuberosum subsp. tuberosum	S. tuberosum Chilotanum Group	S. tuberosum tetraploid Chilotanum Group
2 <i>n</i> =5 <i>x</i> =60	S. curtilobum	S. curtilobum	Curtilobum Group	S. curtilobum

Since Bukasov (1939) first counted chromosomes of cultivated potatoes, ploidy levels became an important criterion for potato taxonomists to differentiate and identify cultivated species. Ploidy in combination with taxonomical keys can be used to identify cultivated potato species (Huamán, 1983). Andean farmers commonly install four kinds of field plantings: a. single stands of improved cultivars, b. single stands of commercial native-floury cultivars, c. single or mixed stands of native-bitter cultivars for freeze-drying, d. completely mixed stands of native-floury cultivars commonly referred to as "chaqru¹" in the Quechua language (Brush et al., 1995). The latter two, c and d, often contain various species with different ploidy levels (Brush, 2004; Jackson et al., 1980).

2.1.3 Characterization of infraspecific diversity

Descriptors lists of the cultivated potato have continuously been improved and are designed for the comparison of morphological variability within and among potato cultivar populations (Gomez, 2000; Huamán *et al.*, 1977; Huamán and Gomez, 1994; Soukup, 1939). While morphological descriptors are still commonly used as an inexpensive and accessible tool for germplasm characterization, they have been shown to overlap extensively across cultivated species and are nowadays increasingly complemented with molecular markers (Huamán and Spooner, 2002; Celebi-Toprak et al., 2005). A major advantage of molecular markers is that they are environmentally neutral and independent, and therefore more robust and unbiased compared to morphological descriptors. Simple Sequence Repeats (SSR; microsatellites) have been identified and applied at CIP because of their high genetic information content, high reproducibility, and simplicity of use (Ghislain *et al.*, 2004). A comparison between morphological descriptors and molecular markers, when applied to large native cultivar collections, has the potential to reveal possible complementarities or contrasts between both systems of characterization.

2.1.4 In-situ and ex-situ populations

In-situ conservation of crop genetic resources is recognized as an important complementary strategy to ex-situ conservation efforts (Bellon, 2004; Brush, 2000; Maxted et al., 1997, 2002), partially because of the ongoing evolution of genetic diversity under farmer selection. Dynamic temporal changes in the species, morphological, and molecular diversity of geographically defined (sub)populations of potato cultivars can come about through mutations, gene flow, varietal turnover, genetic erosion or cultivar loss, and extra-regional seed exchange (Auroi, 1985; Celis et al., 2004; Zimmerer, 2003). Core ex-situ collections ideally represent most of the diversity in the reserve collection and thus allow one to extrapolate conclusions to the entire ex-situ collection or defined in-situ populations (Huamán et al., 2000; Tohme et al., 1996). Yet, ex- and in-situ populations of potato cultivars from the same geographical origin and collected at different moments have never before been compared. Little direct evidence is available on how genebank germplasm differs from that under contemporary farmer conservation (Bamberg and Del Rio, 2005).

2.1.5 Objectives

The objectives of this article are: a. to quantify and describe the levels of species, morphological, and molecular diversity of *in-situ* populations of native potato cultivars as maintained in the department of Huancavelica (Peru) at multiple scales: farmer family, community, geographically distanced, and/or overall regional populations, b. to compare systems of classification based on the use of CIP's morphological descriptor list and the use of 18 polymorphic Single Sequence Repeat (SSR) markers for a large population of native potato cultivars from Huancavelica, c. to

¹ The term "chaqru" (complete cultivar mixtures) is used throughout this thesis and refers to mixtures of native cultivars which are generally randomly planted within farmers fields. So-called "chaqru" fields may contain 2 up to over 50 native cultivars. Farmers also use the term to refer to complete cultivar mixtures for consumption or in storage.

compare the total *in-situ* population of native cultivars maintained by farmers in Huancavelica against a geographically restricted subset of accessions from CIP's core *ex-situ* population as maintained in the genebank.

2.2 Materials and methods

2.2.1 In-situ collections for characterization

Eight communities following a north-south transect through the department of Huancavelica were selected on the basis of distribution and distance along the transect, tradition of potato cultivation, ethnicity, and relative distance from major markets or cities (see chapter 1). During three subsequent agricultural seasons, farmer and communal potato collections of native potato cultivars were characterized using different tools: ploidy counts, morphological descriptor lists and molecular markers. Families or communal groups with appreciable diversity were identified and seed-tubers of each farmer-recognized cultivar stored in net-bags. Some farmer families maintained very large cultivar collections and subsets of their total collection were installed in subsequent agricultural seasons. Accessions were labeled and on-farm trials with a minimum of five and a maximum of ten plants per accession installed. Field space was provided by the participating families or groups with prior informed consent and with authorization obtained during communal assemblies. The in-situ collections were used as the basis for ploidy counts, botanical species identification, morphological and molecular (SSR) characterization (table 2.2). Additionally, two collection trips were undertaken in 2005 to search for Solanum phureja in inter-Andean valleys below 3,400 m altitude. One trip was undertaken to the remote eastern districts of Huachocolpa and Tintay Puncu (Tayacaja province) and one to the low inter-Andean valley of Lircay following the Totora watershed (Angaraes province).

2.2.2 Ploidy counts and species identification

Ploidy levels in combination with morphological keys were used to determine the botanical species to which accessions belonged. Species identification was double checked in open field and under greenhouse conditions using the botanical keys developed by Huamán (1983). Ploidy was determined by both microscopy and flow cytometry. The microscopy method followed standard procedures (Chen and Hai, 2005; Watanabe and Orrillo, 1993):a. collection of 0.5-1.0 cm long root tips between 11:20 and 12:00 a.m., b. treatment of root tips with a solution of Ambush 50EC for the detention of mitosis in metaphase (incubate root tips in solution with 15 μ l stock of Ambush 50EC in 100 ml H₂O pH 5.8 for 24 hours at 4°C; wash 15 minutes with H₂O pH 5.8), c. optional fixation (incubate in 3 parts ethanol 96% and 1 part acetic acid at 20°C for 24 hours; rinse with ethanol 70% and air dry; store at 4°C for not longer than 7-10 days), d. hydrolysis (incubate in 1N HCl at 60°C for 8-10 minutes, wash for 15 minutes with distilled water), e. staining (incubate in lacto-propionic orcein for 3 minutes), f. preparation of squash slides, g. microscopy (actual counting). Flow cytometry was conducted with a Partec® ploidy analyzer through measurement of the total DNA content of nuclei from leaf samples. Ploidy levels were read from real time DNA histograms.

2.2.3 Morphological characterization

The morphological diversity of native cultivar collections was characterized using CIP's formal descriptor list and color card (Gómez, 2000; Huamán and Gómez, 1994). This formal list consists of 17 morphological descriptors with a total of 32 morphological character states, 18 of which are considered to be environmentally stable (appendix I). Similarity analysis, dendrogram construction, cophenetic analysis and matrix correlations calculations (Mantel tests) were conducted. A standardized similarity analysis with an average taxonomic distance coefficient

Table 2.2: Potato cultivar collections installed in on-farm trials and characterized (2003-2006)

ions Accessions gically molecularly rized ^a characterized	, L		•	138		3 170		70		0	0	0	0	0	0	0	0	0	0	0	0	0	0	0	0	0	0		0	0 0
Accessions morphologically characterized ^a	7	164	117	81	104	193	58	69	46	33	93	87	71	74	31	13	47	14	43	39	59	119	50	89	69	35	93	49		46
Accessions with species identification	,	168	69	86	66	158	49	62	51	30	92	88	78	86	33	22	72	25	43	37	29	162	55	26	29	37	100	20		51
Accessions with chromosome	7		95	108	121	187	57	70	54	33	92	88	78	86	33	22	72	25	43	37	29	163	55	86	29	37	100	20		51
Accessions originally installed	,	=	154	147	156	193	58	73	55	06	26	89	79	100	33	32	72	28	43	39	59	172	55	66	29	37	103	20		51
Community	ć	Pucara	Villa Hermosa	Villa Hermosa	Villa Hermosa	Allato	Allato	Pongos Grande	Libertadores	Dos de Mayo	Villa Hermosa	Pucara	Pucara	Villa Hermosa	Pongos Grande	Huayta Corral	Huayta Corral	Tupac Amaru	Libertadores	Tupac Amaru	Dos de mayo	Villa Hermosa	Allato	Dos de Mayo	Libertadores	Pongos Grande	Pongos Grande	Allato		Allato
Farmer / group		Antonio Paytan Ccantu	Armando Ramos Cóndor	Isaac Ramos Cóndor	Juan Ramos Cóndor	Juana Segama Velito	Teresa Martínez Velito	Quintin Velazquez Huamani	Eulogio Raymuno Escobar	Communal Group	Alejandro Huamán Matamoros	Antonio Paytan Ccantu	Armando Paytan Condori	Armando Ramos Cóndor	Cesario Escobar Ramos	Communal Group 1	Communal Group 2	Dionisio Huamán Méndez	Eulogio Raymuno Escobar	Freddy Huatarunco Rojas	José Cahuana Escobar	Juan Ramos Cóndor	Juana Segama Velito	Leoncio Quinto Escobar	Pablo Raymundo Escobar	Pedro Montes Velazquez	Pío Velazquez Huamani	Saturnino Janampa Rua		Teresa Martínez Velito
<i>In-situ</i> Season collect. number		2003-2004	2003-2004	2003-2004	2003-2004	2003-2004								2004-2005	2004-2005	2004-2005	2004-2005	2004-2005	2004-2005	2004-2005	2004-2005	2004-2005	2004-2005	2004-2005	2004-2005	2004-2005	2004-2005	2004-2005		2004-2005
<i>In-situ</i> collect. number	,	SC-	ISC-2	ISC-3	ISC-4	ISC-5	ISC-6	ISC-7	ISC-8	ISC-9	ISC-10	ISC-11	ISC-12	ISC-13	ISC-14	ISC-15	ISC-16	ISC-17	ISC-18	ISC-19	ISC-20	ISC-21	ISC-22	ISC-23	ISC-24	ISC-25	ISC-26	ISC-27		ISC-28

0000000
44 46 25 42 79 100 27
0000000
0000000
60 73 28 52 95 107 120
Tupac Amaru Huayta Corral Tupac Amaru Tupac Amaru Dos de Mayo Dos de Mayo
Cirilo Rojas Communal Group Dionisio Huamán Méndez Francisco Pérez Freddy Huatarunco Rojas José Cahuana Escobar Leoncio Quinto Escobar Ubaldo Cano Cahuana
2005-2006 2005-2006 2005-2006 2005-2006 2005-2006 2005-2006 2005-2006
SC-31 SC-32 SC-33 SC-34 SC-35 SC-36 SC-36

 $^{\mathrm{a}}$ = accessions morphologically characterized with > 12.5% of missing data are not considered

(DIST), Sequential Agglomerative Hierarchal Nested (SAHN) cluster analysis, and Unweighted Pair Group Method Arithmetic Average (UPGMA) clustering method, using the total set of descriptors, was carried out for farmer family (38), community (8) and overall regional (sub)populations (1) using NTSYS-pc 2.1 software. Only accessions with less than 12.5% of missing data were included in the analysis using the total set of descriptors. Additionally, combined community and overall regional (sub)population datasets were submitted to the same analysis using only environmentally stable descriptors. Ploidy data was used in the analysis when available.

2.2.4 Molecular characterization

An initial population consisting of 1007 accessions, belonging to 8 farmer families, was molecularly characterized using Single Sequence Repeat (SSR; microsatellite) markers (tables 2.2 and 2.3). Standard procedures as practiced at CIP were applied, including DNA extraction with DNeasy 96 plant kits, high throughput genotyping with a LI-COR 4300 DNA Analysis System, and SSR allele scoring with SAGA Generation 2 software (LI-COR). 18 highly polymorphic microsatellite markers (SSR) were used for genetic fingerprinting (Feingold et al., 2005; Ghislain et al., 2004; Milbourne et al., 1998; Núñez et al., 2005). These were chosen to cover the whole genome with a range of 6 to 17 alleles per SSR loci (average 10) and a PIC (Polymorphism Index Content²) in the range of 0.585 to 0.832 (average 0.724). A total of 989 accessions had good quality data (< 0.3% of missing data) and were used for further data analysis.

Standardized dissimilarity analysis for farmer family (8), geographically distanced (2) and overall regional (sub)populations (1) were conducted using the Jaccard coefficient and UPGMA clustering method applying NTSYS-pc 2.1 software. Dissimilarity trees (dendrograms) were built with the same data using an Unweighted Neighbor Joining (NJ) clustering method for a dissimilarity matrix calculated with the Jaccard's coefficient using DARwin 4.0³ and NTSYS-pc 2.1 software. PIC values were calculated for all (sub)populations and SSR markers. Additionally, relative allele frequencies for the total regional population and the defined subpopulation were calculated. The population genetic structures of the geographically distanced and farmer family subpopulations were compared among and between each other using Analysis of Molecular Variance (AMOVA) with Arlequin 3.11 software⁴ (Excoffier et al., 1992).

The Polymorphism Index Content (PIC) was calculated with Nei's statistic (Nei, 1973, 1987): PIC=1- $\sum (pi^2)$, where "pi'' is the frequency of the i-th allele detected in all individuals of the population.

CIRAD-FLHOR, DARwin for windows version 4.0, Équipe de Mathématiques et Informatique Appliqées, 34398 Montpellier, Cedex 5, France, 2003.

Stefan Schneider, David Roessli, and Laurent Excoffier (2000), Arlequin ver. 3.11: a software for population genetics and data analysis. Genetics and Biometry Laboratory, University of Geneva, Switzerland.

Table 2.3: Summary of SSR marker coverage: number of alleles, range of alleles, and Polymorphic Information Content (PIC)

SSR Name	Source of markers (*)	Number of Alleles	Range Length of Alleles (bp)	PIC	Map Location (chromosome)
STM0019a	SCRI	17	159– 213	0.754	VI
STM0019b	SCRI	11	93-116	0.585	-
STGBSS	SCRI	10	140-157	0.812	VIII
STM0037	SCRI	11	89-133	0.720	XI
STM0031	SCRI	8	185-211	0.698	VII
STM1052	SCRI	7	226-263	0.781	IX
STM1106	SCRI	10	130-196	0.800	X
STM5127	SCRI	13	248-291	0.832	I
STG0006	TIGR	8	148-178	0.610	II
STG0010	TIGR	7	176-186	0.627	II
STG0020	TIGR	13	139-169	0.799	IV
STI0003	IDAHO	11	149-188	0.673	VIII
STI0014	IDAHO	7	136-154	0.686	IX
STI0022	IDAHO	6	131-151	0.664	VIII
STI0023	IDAHO	14	172-230	0.723	Χ
STI0030	IDAHO	9	104-125	0.800	XII
STI0032	IDAHO	10	127-148	0.716	V
STI0036	IDAHO	11	133–164	0.747	-

Source: Ghislain et al., 2004; * SCRI (Scottish Crop Research Institute; Dundee, Scotland, UK), TIGR (The Institute of Genomic Research; Rockville, USA), IDAHO (University of Idaho: Moscow, USA)

2.2.5 Comparison of morphological and molecular analysis

A subset of 679 accessions with both complete morphological descriptor and SSR marker data were used to compare both systems of characterization. (Dis) similarity analyses using an average taxonomic distance coefficient (DIST) for morphological data and the Jaccard similarity coefficient for molecular data were conducted. An UPGMA clustering method was used for both datasets. Dendrograms were constructed and Mantel tests, using both similarity and cophenetic matrixes, conducted with NTSYS-pc 2.1 software. Matrix correlation values (R) were calculated for all (sub)populations comparing: a. similarity matrixes constructed with morphological versus molecular (SSR) data, b. cophenetic matrixes with morphological versus molecular (SSR) data, c. similarity versus cophenetic matrixes for morphological data, d. similarity versus cophenetic matrixes for SSR marker data.

2.2.6 Comparison of the in-situ and ex-situ collection

The total fingerprinted *in-situ* population (n=989) was compared with CIP's *ex-situ* core collection (n=172) from central Peru. The latter was selected on the basis of geographical origin including all accessions from Huancavelica and the direct adjunct departments of Junin, Ayacucho and Lima. Both datasets were compared using the same set of 18 SSR markers. Both datasets were used to build a dissimilarity tree with an Unweighted Neighbor Joining (NJ) clustering method (Jaccard's coefficient) and to conduct Principal Components Analysis (PCA) using DARwin 4.0 software. The population genetic structures of the *in-situ* and geographically delimited *ex-situ* core populations were compared applying AMOVA with Arlequin 3.11 software.

2.3 Results

2.3.1 Species diversity of in-situ collections

The ploidy level and species identification of a total of 2,223 and 2,097 accessions respectively was established. Resulting distribution patterns are presented at three scales: a. farmer family subpopulations, b. farmer community subpopulations, c. overall regional population. The first considers 30 farmer family subpopulations (ISC-1 till ISC-30). The second considers 8 subpopulations based on geopolitical boundaries of the communities. The third considers a single population with all accessions.

Tetraploids were most abundant followed by diploids, triploids and pentaploids (table 2.4 / fig. 2.1). All 30 farmer family collections contained diploids, triploids and tetraploids while only 14 collections contained pentaploids. Notable differences between some of the communities exist concerning their ploidy distribution pattern (fig. 2.1). Diploids were more abundant in northern Huancavelica (Tupac Amaru and Huayta Corral) while tetraploids were more abundant in central-eastern Huancavelica (Libertadores and Dos de Mayo). No pentaploids were found in the communities of Allato and Pongos Grande.

Table 2.4: Ploidy distribution of the *in-situ* collections (2003-04 / 2004-05) for farmer family subpopulations and the overall regional population

<i>In-situ</i> collection	N	Undetermined	Ploidy Distribution (%)							
number (*)		Undetermined	Diploids 2 <i>n</i> =2 <i>x</i> =24	Triploids 2 <i>n</i> =3 <i>x</i> =36	Tetraploids 2 <i>n</i> =4 <i>x</i> =48	Pentaploids 2 <i>n</i> =5 <i>x</i> =60				
ISC-1	171	0.0	38.0	17.0	44.4	0.6				
ISC-2	154	38.3	22.7	11.7	27.3	0.0				
ISC-3	147	26.5	21.1	15.6	36.7	0.0				
ISC-4	156	22.4	20.5	23.7	33.3	0.0				
ISC-5	193	3.1	23.8	13.5	59.6	0.0				
ISC-6	58	1.7	53.4	20.7	24.1	0.0				
ISC-7	73	4.1	23.3	28.8	43.8	0.0				
ISC-8	55	1.8	14.5	10.9	72.7	0.0				
ISC-9	90	63.3	6.7	5.6	24.4	0.0				
ISC-10	97	5.2	34.0	24.7	35.1	1.0				
ISC-11	89	0.0	28.1	28.1	42.7	1.1				
ISC-12	79	1.3	25.3	12.7	58.2	2.5				
ISC-13	100	2.0	29.0	14.0	53.0	2.0				
ISC-14	33	0.0	36.4	15.2	48.5	0.0				
ISC-15	32	31.3	34.4	21.9	9.4	3.1				
ISC-16	72	0.0	37.5	30.6	30.6	1.4				
ISC-17	28	10.7	28.6	46.4	14.3	0.0				
ISC-18	43	0.0	25.6	25.6	46.5	2.3				
ISC-19	39	5.1	33.3	28.2	30.8	2.6				
ISC-20	59	0.0	22.0	18.6	57.6	1.7				
ISC-21	172	5.2	31.4	15.7	47.7	0.0				
ISC-22	55	0.0	34.5	14.5	50.9	0.0				
ISC-23	99	1.0	22.2	27.3	46.5	3.0				
ISC-24	67	0.0	19.4	28.4	49.3	3.0				
ISC-25	37	0.0	32.4	32.4	35.1	0.0				
ISC-26	103	2.9	34.0	31.1	32.0	0.0				
ISC-27	50	0.0	22.0	30.0	48.0	0.0				
ISC-28	51	0.0	23.5	17.6	58.8	0.0				
ISC-29	23	0.0	39.1	21.7	34.8	4.3				
ISC-30	87	59.8	5.7	12.6	20.7	1.1				
Total	2,512	11.5	26.5	19.7	41.6	0.8				

^{*} = ISC-31 till ISC-38 are not included because ploidy counts were not conducted

Figure 2.1: Fully determined ploidy distribution (2003-04 & 2004-05) for farmer community subpopulations and the overall regional population

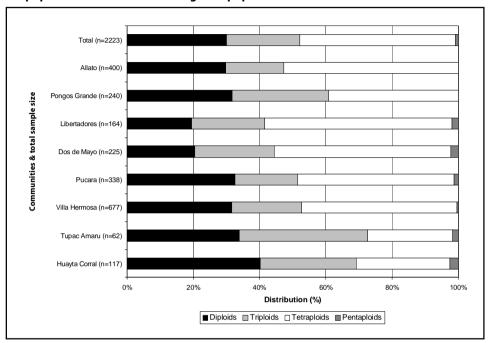


Table 2.5 shows the distribution of cultivated potato species by farmer family subpopulation and for the overall regional population. The distribution pattern of fully determined species by farmer community and overall regional (sub)population provides an interesting overview of their relative infraspecific diversity (fig. 2.2). Regionally, but also at the community level, *S. tuberosum* subsp. *andigena* (49.5%), *S. chaucha* (22.7%) and *S. goniocalyx* (17.7%) are the most abundant in terms of inherent cultivar diversity. The species with least infraspecific diversity are the *S. curtilobum* (0.9%) and *S. juzepczukii* (1.0%). *S. stenotomum* (7.2%) occupies an intermediate position. Some cultivars belonging to *S. tuberosum* subsp. *tuberosum* were encountered representing 1.0% of the total sample with species identification. Mostly these were old improved potato cultivars that farmers had incorporated into their native cultivar stocks.

Table 2.5: Species distribution of the *in-situ* collections (2003-04 / 2004-05) for farmer family subpopulations and the overall regional population

<i>In-situ</i> collection	N	Species Distribution (%)											
number (*)		Undet.	Gon	Stn	Juz	Cha	Adg	Tbr	Cur				
ISC-1	171	1.8	34.5	1.8	1.2	15.8	44.4	0.0	0.6				
ISC-2	154	55.2	3.9	1.9	0.0	11.7	27.3	0.0	0.0				
ISC-3	147	41.5	4.8	2.7	0.0	15.6	34.0	1.4	0.0				
ISC-4	156	36.5	3.8	2.6	1.3	22.4	33.3	0.0	0.0				
ISC-5	193	18.1	8.3	0.5	0.0	13.5	59.1	0.5	0.0				
ISC-6	58	15.5	10.3	0.0	0.0	20.7	53.4	0.0	0.0				
ISC-7	73	15.1	9.6	2.7	0.0	28.8	39.7	4.1	0.0				
ISC-8	55	7.3	5.5	3.6	0.0	10.9	72.7	0.0	0.0				
ISC-9	90	66.7	1.1	2.2	0.0	5.6	24.4	0.0	0.0				
ISC-10	97	5.2	26.8	7.2	0.0	24.7	33.0	2.1	1.0				
ISC-11	89	0.0	20.2	7.9	2.2	25.8	42.7	0.0	1.1				
ISC-12	79	1.3	16.5	8.9	0.0	12.7	58.2	0.0	2.5				
ISC-13	100	2.0	19.0	10.0	3.0	11.0	53.0	0.0	2.0				
ISC-14	33	0.0	27.3	9.1	0.0	15.2	48.5	0.0	0.0				
ISC-15	32	31.3	25.0	9.4	0.0	21.9	3.1	6.3	3.1				
ISC-16	72	0.0	33.3	4.2	1.4	29.2	30.6	0.0	1.4				
ISC-17	28	10.7	25.0	3.6	0.0	46.4	10.7	3.6	0.0				
ISC-18	43	0.0	14.0	11.6	4.7	20.9	44.2	2.3	2.3				
ISC-19	39	5.1	17.9	15.4	0.0	28.2	30.8	0.0	2.6				
ISC-20	59	0.0	16.9	5.1	1.7	16.9	54.2	3.4	1.7				
ISC-21	172	5.8	16.9	14.0	0.0	15.7	47.7	0.0	0.0				
ISC-22	55	0.0	9.1	25.5	0.0	14.5	49.1	1.8	0.0				
ISC-23	99	2.0	12.1	9.1	2.0	25.3	46.5	0.0	3.0				
ISC-24	67	0.0	16.4	3.0	4.5	23.9	49.3	0.0	3.0				
ISC-25	37	0.0	27.0	5.4	0.0	32.4	32.4	2.7	0.0				
ISC-26	103	2.9	22.3	11.7	0.0	31.1	32.0	0.0	0.0				
ISC-27	50	0.0	12.0	10.0	0.0	30.0	46.0	2.0	0.0				
ISC-28	51	0.0	21.6	2.0	0.0	17.6	58.8	0.0	0.0				
ISC-29	23	0.0	21.7	17.4	0.0	21.7	17.4	17.4	4.3				
ISC-30	87	59.8	2.3	3.4	2.3	10.3	19.5	1.1	1.1				
Total	2,512	16.5	14.8	6.1	0.8	18.9	41.3	0.9	0.8				

^{*} Undet = undetermined; Gon = *S. goniocalyx* (2*n*=2*x*=24); Stn = *S. stenotomum* (2*n*=2*x*=24); Juz = *S. juzepczukii* (2*n*=3*x*=36); Cha = *S. chaucha* (2*n*=3*x*=36); Adg = *S. tuberosum* subsp. *andigena* (2*n*=4*x*=48); Tbr = *S. tuberosum* subsp. *tuberosum* (2*n*=4*x*=48), of hybrid origin; Cur = *S. curtilobum* (2*n*=5*x*=60)

S. ajanhuiri was not encountered in Huancavelica; this is in accordance with previous reports from potato collectors. Two collection trips were undertaken in 2005 to search specifically for S. phureja, but it was never encountered even though it has been collected in the lower inter-Andean and eastern valleys in the past (Ochoa, 2003, p. 56-57). Older farmer also reported the past presence of S. phureja, vernacularly known as "chaucha", in fields below 3,400 m of altitude.

Total (2097) Allato (n=363) Pongos Grande (n=232) Communities & total sample size Libertadores (n=161) Dos de Mayo (n=221) Pucara (n=335) Villa Hermosa (n=606) Tupac Amaru (n=62) Huavta Corral (n=117) 0% 20% 40% 60% 80% 100% Distribution (%) ■ S. goniocalyx ■ S. stenotomum S. juzepczuki S. tuberosum subsp. andigena S. tuberosum subsp. tuberosum ⊠S curtilohum

Figure 2.2: Fully determined species distribution (2003-04 & 2004-05) for farmer community subpopulations and the overall regional population

2.3.2 Morphological diversity of in-situ collections

Similarity analysis, dendrogram construction, cophenetic analysis and matrix correlations calculations (Mantel tests) were conducted for morphologically characterized populations at the following scales: a. farmer family subpopulations (38), b. community subpopulations (8), c. overall regional population (1). The number of unique cultivars, morphotypes and pure duplicates within morphologically characterized cultivar (sub)populations was established.

Here unique cultivars are defined as accessions with no pairs at < 75.0% similarity for the farmer family (38) and community subpopulations (8); these are represented in each dendrogram by a similarity coefficient higher than the coefficient limit (table 2.6). The total regional population (1) was dissected more rigidly considering accessions as unique cultivars when having no pairs at < 66.7% and < 58.3% similarity (comparison at two defined coefficient limits). Morphotypes are defined as accessions belonging to a cluster at = 75% similarity; these are represented in the dendrogram by a similarity coefficient lower or equal to the coefficient limit. The coefficient limit was calculated at 75% similarity for each dendrogram in order to separate unique cultivars from morphotypes. Pure duplicates are accessions with one or more equal pairs at a coefficient of 0.00 (100% similarity). Accessions considered morphotypes or pure duplicates have one or more pairs with numerous or all morphological character states in common. Only one accession of a subcluster of morphotypes or duplicates represents a unique cultivar.

Results at the scale of farmer family subpopulations show that appreciable morphological diversity exists within potato cultivar pools managed by individual households (table 2.6). These selected and morphologically characterized subpopulations contained a minimum of 13 and a maximum of 160 unique cultivars per subpopulation. No pure duplicates were found within the farmer family subpopulations. Yet, 25 out of a total of 38 morphologically characterized farmer family subpopulations contained between 1 to 33 accessions classified as morphotypes. These

results suggest that households in Huancavelica conserve a knowledge system which efficiently allows for the identification of distinct cultivars.

Table 2.6: Results of a similarity analysis¹ for *in-situ* collections (ISC) using the DIST coefficient and UPGMA clustering method applying NTSYS-pc 2.1 software and consequent identification of unique cultivars, morphotypes, and pure duplicates by farmer family subpopulation

Farmer family population	Accessions (n) on	Coeff. Range	Coeff. limit	Mantel test ^a (R)	Unique cultivars	Morphotypes	Pure duplicates
ISC-01	164	0.00-1.20	0.30	0.72	150	14	0
ISC-02	117	0.00-1.17	0.29	0.76	108	9	0
ISC-03	81	0.00-1.17	0.29	0.76	78	3	0
ISC-04	104	0.00-1.05	0.26	0.69	102	2	0
ISC-05	193	0.00-1.17	0.29	0.71	160	33	0
ISC-06	58	0.00-1.03	0.26	0.75	55	3	0
ISC-07	69	0.00-1.03	0.26	0.75	68	1	0
ISC-08	46	0.00-1.00	0.25	0.74	46	0	0
ISC-09	33	0.00-1.20	0.30	0.82	29	4	0
ISC-10	93	0.00-1.17	0.29	0.72	90	3	0
ISC-11	87	0.00-1.14	0.28	0.76	80	7	0
ISC-12	71	0.00-1.19	0.30	0.70	70	1	0
ISC-13	74	0.00-1.09	0.27	0.72	73	1	0
ISC-14	31	0.00-1.10	0.28	0.78	30	1	0
ISC-15	13	0.00-1.12	0.28	0.81	13	0	0
ISC-16	47	0.00-1.05	0.26	0.76	47	0	0
ISC-17	14	0.00-0.97	0.24	0.85	13	1	0
ISC-18	43	0.00-1.03	0.26	0.74	41	2	0
ISC-19	39	0.00-1.02	0.26	0.71	39	0	0
ISC-20	59	0.00-1.02	0.26	0.65	57	2	0
ISC-21	119	0.00-1.16	0.29	0.75	114	5	0
ISC-22	50	0.00-1.09	0.27	0.71	50	0	0
ISC-23	89	0.00-1.13	0.28	0.75	85	4	0
ISC-24	65	0.00-1.00	0.25	0.72	65	0	0
ISC-25	35	0.00-1.00	0.25	0.72	35	0	0
ISC-26	93	0.00-1.02	0.26	0.73	87	6	0
ISC-27	49	0.00-1.14	0.28	0.72	47	2	0
ISC-28	46	0.00-1.04	0.26	0.78	43	3	0
ISC-29	13	0.00-1.08	0.27	0.86	13	0	0
ISC-30	29	0.00-1.10	0.28	0.76	29	0	0
ISC-31	44	0.00-1.19	0.30	0.76	44	0	0
ISC-32	46	0.00-1.18	0.30	0.73	46	0	0
ISC-33	25	0.00-0.96	0.24	0.71	25	0	0
ISC-34	42	0.00-1.29	0.32	0.78	42	0	0
ISC-35	79	0.00-1.16	0.29	0.77	75	4	0
ISC-36	100	0.00-1.01	0.25	0.73	95	5	0
ISC-37	94	0.00-1.07	0.27	0.75	94	0	0
ISC-38	27	0.00-1.07	0.27	0.79	26	1	0

¹ analysis based on the use of all character states from the descriptor list including ploidy when available; ^a Mantel test (matrix correlation R) comparing the similarity and cophenetic values

Relatively high numbers of morphotypes were encountered at the level of community $subpopulations. The \, total \, size \, of \, unique \, cultivar \, pools \, differs \, considerable \, between \, the \, 8 \, farmer \, subpopulations. \\$ communities (table 2.7). In Villa Hermosa the highest total number of unique cultivars was identified, reaffirming the community's regional reputation as a potato diversity "hotspot". A lower level of total morphological diversity was encountered in Huayta Corral. Yet, this community still harbors at least 127 morphologically distinct cultivars. The total size of community cultivar pools is frequently influenced by a few households maintaining large cultivar pools.

Table 2.7: Results of a similarity analysis for in-situ collections (ISC) using the DIST coefficient and UPGMA clustering method applying NTSYS-pc 2.1 software and consequent identification of unique cultivars, morphotypes, and pure duplicates by community subpopulation

Community population	Accessions (n)	Coeff. range	Coeff. limit	Mantel test ^a (R)	Unique cultivars	Morphotypes	Pure duplicates
Huayta Corral	146	0.00-1.13	0.28	0.78	127	19	0
Tupac Amaru	243	0.00-1.12	0.28	0.79	195	48	0
Villa Hermosa	588	0.00-1.15	0.29	0.76	425	163	0
Pucara	322	0.00-1.13	0.28	0.73	258	63	1
Dos de Mayo	404	0.00-1.13	0.28	0.75	320	83	1
Libertadores	154	0.00-1.12	0.28	0.80	128	26	0
Pongos Grande	228	0.00-1.10	0.28	0.81	179	48	1
Allato	396	0.00-1.12	0.28	0.76	272	118	6

¹ analysis based on the use of environmentally stable character states from the descriptor list including ploidy when available;

Depending on the defined coefficient limit, 0.38 or 0.48 at 66.7% and 58.3% similarity respectively (coefficient range 0.00-1.15), the total regional population (n=2.481 accessions) consisted of between 764 and 349 unique potato cultivars. The latter (349) is likely to represent an underestimation of the total size of the regional native cultivar pool while the number of 764 unique cultivars might slightly over-represent the total level of diversity. The intermediate value between the two "extremes" establishes 557 as the estimated total number of morphologically distinct and unique cultivars as regionally maintained among the 8 communities. Cophenetic analysis and the comparison of similarly and cophenetic matrices for the total regional population resulted in a matrix correlation value (R) of 0.76, indicating robustness of the dendrogram constructed with descriptor data of 2,481 accessions.

2.3.3 Molecular diversity of in-situ collections

Results are presented at three scales: a. farmer family subpopulations (8), b. geographically distanced subpopulations (2), c. overall regional population (1). The first scale considers 8 farmer family collections (ISC-1 to ISC-8). The second scale considers 2 subpopulations based on geographical distance: subpopulation 1 (P1; n=634; ISC-1 to ISC-4) with all accessions belonging to 4 farmer families from the 2 communities of Villa Hermosa and Pucara (central Huancavelica) and subpopulation 2 (P2; n=298; ISC-5 to ISC-7) with all accessions belonging to 3 farmer families from the 2 communities of Pongos Grande and Allato (southern Huancavelica). The third scale considers a single population with all molecularly characterized accessions (8 farmer families from 6 communities; n=989).

Table 2.8 presents the number of unique potato cultivars, morphotypes and pure duplicates encountered for each (sub)population. Unique cultivars are accessions with no pairs at > 25% dissimilarity; these are represented in the dendrogram by a dissimilarity coefficient lower than

^a Mantel test (matrix correlation R) comparing the similarity and cophenetic values

the coefficient limit (table 2.8). Morphotypes are accessions belonging to a cluster at \leq 25% dissimilarity; these are represented in the dendrogram by a dissimilarity coefficient higher or equal to the coefficient limit. Pure duplicates are accessions with one or more equal pairs at a coefficient of 1.00 (100% similarity).

Table 2.8: Results of a dissimilarity analysis using the Jaccard coefficient and UPGMA clustering method applying NTSYS-pc 2.1 software and consequent identification of unique cultivars, morphotypes, and pure duplicates by population

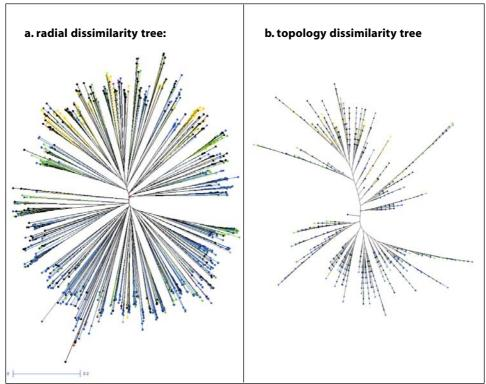
Population	Accessions (n)	Coeff. range	Coeff. limit	Unique cultivars	Morphotypes	Pure duplicates
Total	989	0.25-1.00	0.81	406	547	36
P1	634	0.25-1.00	0.81	250	362	22
P2	298	0.29-1.00	0.82	195	97	6
ISC-01	175	0.26-1.00	0.82	96	71	8
ISC-02	160	0.29-1.00	0.82	120	39	1
ISC-03	138	0.27-1.00	0.82	90	46	2
ISC-04	161	0.24-1.00	0.81	84	70	7
ISC-05	170	0.33-1.00	0.83	117	49	4
ISC-06	58	0.35-1.00	0.84	52	6	0
ISC-07	70	0.28-1.00	0.82	60	9	1
ISC-08	57	0.25-1.00	0.81	49	8	0

Analysis based on SSR marker data generally provided a more rigid means of classification, recognizing lower total numbers of unique cultivars, compared with analysis based on morphological descriptor data for the same farmer family subpopulations (ISC-01 to ISC-08). The total size of molecularly distinct cultivar pools ranged between 49 and 120 unique cultivars for sampled and analyzed farmer family subpopulations. This result reaffirms that households in Huancavelica maintain high levels of cultivar diversity within their potato crop.

The two geographically distanced subpopulations contain 250 (P1) and 195 (P2) unique cultivars. The difference of 55 unique cultivars may in part be a consequence of the initial number of accessions considered: 624 (P1) versus 298 (P2). Still, the total size of both cultivar pools, geographically distanced by approximately 90 kilometers, is appreciable and suggests that both areas can be considered as diversity "hotspots" for the cultivated potato.

Considerable molecular diversity also exists within the overall regional population (fig. 2.3). Most accessions were molecularly distinct with only 36 pure duplicates encountered within the total population consisting of 989 accessions. A total of 406 molecularly distinct and unique cultivars, belonging to clusters showing more than 25% dissimilarity, were identified. No species specific clusters were observed.

Figure 2.3: Unweighted Neighbor Joining (NJ) dissimilarity tree constructed with DARwin 4.0 and its topology (Jaccard's coefficient) for 989 accessions representing the total fingerprinted population (18 SSR primers)



^{*}The scale bar (0–0.1) represents the level of dissimilarity; black = accessions without species ID, dark blue = S. tuberosum subsp. andigena, grey = S. tuberosum subsp. tuberosum (hybrids), light green = S. chaucha, orange = S. goniocalyx, purple = S. stenotomum, red = S. juzepczukii and S. curtilobum

Polymorphic Information Content (PIC) values show slight differences between populations, depending on the specific subpopulation and SSR marker, concerning polymorphism (table 2.9). A total of 181 alleles were detected within the overall population of 989 fingerprinted accessions; 22.7% of these were rare with a frequency of less than 1.0% (table 2.10). Subpopulation P1 contains more alleles that are both rare and unique⁵ compared to subpopulation P2 (table 2.11). Five out of eight farmer family subpopulations contained alleles unique to these populations at percentages between 0.7 - 4.0%.

Uniqueness is defined as the presence of specific alleles within a single subpopulation only, either within P1 compared with P2 or ISC-01 till ISC-08 compared among each other.

Table 2.9: Polymorphic Information Content (PIC) by subpopulation and SSR marker

Subpopulation / SSR marker	P1	P2	ISC-1	ISC-2	ISC-3	ISC-4	ISC-5	ISC-6	ISC-7	ISC-8
Accessions (n)	634	298	175	160	138	161	170	58	70	57
STM0019a	0.680	0.764	0.752	0.720	0.729	0.759	0.726	0.789	0.785	0.779
STM0019b	0.575	0.597	0.562	0.607	0.557	0.546	0.537	0.648	0.646	0.604
STGBSS	0.814	0.807	0.808	0.807	0.812	0.824	0.807	0.807	0.803	0.809
STM0037	0.710	0.727	0.744	0.697	0.708	0.669	0.752	0.670	0.675	0.757
STM0031	0.689	0.707	0.694	0.681	0.671	0.704	0.718	0.664	0.702	0.731
STM1052	0.781	0.779	0.780	0.780	0.778	0.776	0.783	0.770	0.761	0.770
STM1106	0.799	0.801	0.799	0.783	0.798	0.791	0.804	0.792	0.783	0.776
STM5127	0.832	0.831	0.820	0.836	0.836	0.831	0.832	0.833	0.817	0.819
STG0006	0.615	0.602	0.585	0.629	0.621	0.618	0.600	0.616	0.593	0.588
STG0010	0.622	0.622	0.617	0.622	0.605	0.640	0.643	0.584	0.582	0.683
STG0020	0.796	0.798	0.783	0.796	0.780	0.815	0.795	0.809	0.790	0.823
STI0003	0.661	0.681	0.650	0.628	0.667	0.694	0.673	0.654	0.716	0.739
STI0014	0.682	0.695	0.680	0.676	0.670	0.699	0.696	0.689	0.686	0.672
STI0022	0.649	0.686	0.638	0.651	0.650	0.656	0.702	0.661	0.649	0.677
STI0023	0.718	0.696	0.676	0.681	0.754	0.748	0.692	0.637	0.734	0.821
STI0030	0.793	0.808	0.786	0.789	0.801	0.794	0.808	0.810	0.799	0.814
STI0032	0.718	0.712	0.719	0.735	0.696	0.708	0.715	0.705	0.702	0.718
STI0036	0.740	0.754	0.716	0.744	0.745	0.748	0.746	0.751	0.765	0.765

Table 2.10: Summary of relative allele frequencies (%) by population

	Accessions (n)	Frequent (f ≥ 10%)		Mode frequent	•	Sca (f <	rce 5%)	Rare (f < 1%)	
		No.	%	No.	%	No.	%	No.	%
Total	989	81	44.8	19	10.5	40	22.1	41	22.7
P1	634	80	44.2	17	9.4	39	21.5	45	24.9
P2	298	84	46.4	18	9.9	32	17.7	47	26.0
ISC-01	175	76	42.0	22	12.2	39	21.5	44	24.3
ISC-02	160	82	45.3	12	6.6	35	19.3	52	28.7
ISC-03	138	79	43.6	20	11.0	25	13.8	57	31.5
ISC-04	161	81	44.8	18	9.9	35	19.3	47	26.0
ISC-05	170	83	45.9	16	8.8	28	15.5	54	29.8
ISC-06	58	87	48.1	15	8.3	23	12.7	56	30.9
ISC-07	70	83	45.9	14	7.7	38	21.0	46	25.4
ISC-08	57	86	47.5	19	10.5	32	17.7	44	24.3

^{1= (}total number of specific alleles by subpopulation / total number of accessions by subpopulation) x 100%

Table 2.11: Number and percentage of alleles unique to the two geographically distanced1 and eight farmer family² subpopulations

	Acce	Accessions / Alleles			Unique alleles by population and relative abundance									
	Accessions (n)	Alleles present (n)	Alleles not present (n)	Moderately frequent + unique (n)	Scarce + unique (n)	Rare + unique (n)	Total unique alleles (n)	Unique alleles³ (%)						
P1	634	177	4	0	9	15	24	13.6						
P2	298	155	26	0	1	1	2	1.3						
ISC-01	175	151	30	1	4	1	6	4.0						
ISC-02	160	142	39	0	1	2	3	2.1						
ISC-03	138	145	36	0	0	1	1	0.7						
ISC-04	161	148	33	1	0	3	4	2.7						
ISC-05	170	139	42	0	0	0	0	0.0						
ISC-06	58	125	56	0	0	0	0	0.0						
ISC-07	70	135	46	0	0	0	0	0.0						
ISC-08	57	137	44	0	2	0	2	1.5						

¹ uniqueness of alleles within P1 and P2 are based on the comparison of these two geographically distances subpopulations; ² uniqueness of alleles within ISC-01 till ISC-08 are based on the comparison of these eight farmer family collections; 3 = (total unique alleles / alleles present)

Analysis of Molecular Variance (AMOVA) shows that in case of the two geographically distanced subpopulations P1 (central Huancavelica) and P2 (southern Huancavelica) the principal source of variation is encountered within the farmer family subpopulations (ISC-01 till ISC-07) that compose P1 and P2 (table 2.12). Molecular variance among subpopulations P1 and P2 and among subpopulations within P1 and P2 are limited sources of variation.

Table 2.12: Comparison of geographically distanced subpopulations P1 and P2 (AMOVA)

Source of variation	d.f.	Sum of squares	Variance components	Percentage of variation				
Among subpopulations P1 / P2	1	48.060	0.031 Va	0.19				
Among subpopulations within P1 / P2	5	172.902	0.142 Vb	0.87				
Within subpopulations ISC-01 till ISC-07	925	14935.848	16.147 Vc	98.94				
Total	931	15156.810	16.320	100				
Fixation Indices:		Significance test (1023 permutations):						
FSC: 0.00874		Vc and FST / P= <0.001						
FST: 0.01062		Vb and FSC / P= <0.001						
FCT: 0.00190		Va and FCT / P= 0.082						

Similar results were encountered when comparing the structures of the farmer family subpopulations ISC-01 to ISC-08 (table 2.13). The principal source of variation is found within rather than between these subpopulations. This indicates that even though the number of accessions supplied by each farmer family differed considerably (min. 57 / max. 175), relatively few pure duplicates were encountered within the total population (n=989), and five out of eight farmer family subpopulations contained 1 to 6 unique alleles, most alleles are shared within the 8 farmer family subpopulations studied.

Table 2.13: Comparison of farmer family subpopulations ISC-01 till ISC-08 (AMOVA)

Source of variation	d.f.	Sum of squares	Variance components	Percentage of variation
Among subpopulations ISC-01 till ISC-08 Within subpopulations ISC-01 till ISC-08 Total	7 981 988	272.339 15899.743 16172.082	0.188 Va 16.208 Vb 16.396	1.15 98.85 100
Fixation Index: FST: 0.01146	•	est (1023 permutat T / P= <0.001	ions):	

2.3.4 Comparison of molecular and morphological diversity of in-situ collections

Table 2.14 compares the number of unique cultivars, morphotypes and pure duplicates found through analysis of a complete dataset with both molecular and morphological data (n=679 accessions). Results are presented at the following scales: a. farmer family subpopulations, b. two geographically distanced subpopulations (P1 / P2; n= 406 / 240), c. overall regional population (n=679). Results based on a similar analysis with morphological versus SSR marker data differ considerably. The analysis of morphological data results in higher levels of diversity or more unique cultivars compared to molecular data.

Table 2.14: A comparison of diversity based on morphological and fingerprinting dendrograms

Pop.	Pop. N Morphological descriptors				Molecular markers						
		Coeff. Range		Unique cultivars	•	Pure duplic.	Coeff. Range		Unique cultivars	•	- Pure duplic.
ISC-01	143	0.00-1.19	0.30	132	11	0	0.27-1.00	0.82	85	54	4
ISC-02	107	0.00-1.16	0.29	99	8	0	0.31-1.00	0.83	86	21	0
ISC-03	60	0.00-1.16	0.29	59	1	0	0.28-1.00	0.82	44	15	1
ISC-04	96	0.00-1.13	0.28	93	3	0	0.24-1.00	0.81	57	34	5
ISC-05	138	0.00-1.16	0.29	122	16	0	0.33-1.00	0.83	92	42	4
ISC-06	47	0.00-1.04	0.26	46	1	0	0.37-1.00	0.84	44	3	0
ISC-07	55	0.00-1.04	0.26	54	1	0	0.29-1.00	0.82	47	8	0
ISC-08	33	0.00-1.02	0.26	33	0	0	0.25-1.00	0.81	27	6	0
P1	406	0.00-1.18	0.30	353	53	0	0.27-1.00	0.82	184	209	13
P2	240	0.00-1.14	0.29	208	32	0	0.29-1.00	0.82	154	81	5
Total	679	0.00-1.16	0.29	567	112	0	0.27-1.00	0.82	312	346	21

Mantel tests were used to compare matrices based on of morphological (descriptor) versus molecular (SSR marker) data (table 2.15). The correlations between the morphological and molecular matrices (direct and cophenetic) were limited and negative for all populations. This implies the two kinds of datasets and their matrices stand on their own. On the other hand, matrix correlations values (R) of similarity versus cophenetic matrices of morphological and molecular datasets are positive and relatively high, indicating robustness of matrices obtained through either morphological or molecular analysis.

Table 2.15: A comparisons of morphological (descriptor) and molecular (SSR) matrices with the Mantel test

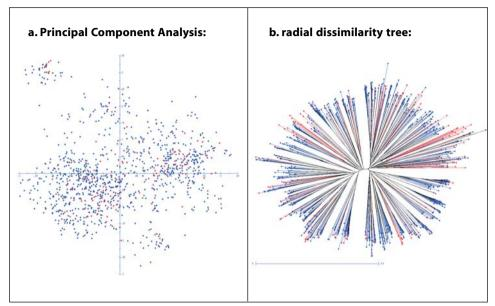
Population	N	R morphological versus molecular matrix		R similarity matrix versus cophenetic matrix		
		Matrix correlation (direct)	Matrix correlation (cophenetic)	Morphological (descriptor)	Molecular (SSR marker)	
ISC-01	143	-0.13	-0.10	0.73	0.81	
ISC-02	107	-0.10	-0.09	0.75	0.72	
ISC-03	60	-0.07	-0.05	0.78	0.86	
ISC-04	96	-0.16	-0.10	0.73	0.84	
ISC-05	138	-0.15	-0.15	0.70	0.77	
ISC-06	47	-0.20	-0.20	0.75	0.73	
ISC-07	55	-0.19	-0.08	0.79	0.81	
ISC-08	33	-0.02	-0.08	0.79	0.88	
P1	406	-0.11	-0.10	0.71	0.77	
P2	240	-0.16	-0.14	0.69	0.73	
Total	679	-0.12	-0.09	0.69	0.74	

2.3.5 Comparison of molecular diversity of in-situ and ex-situ collections

Figure 2.4 shows the distribution of accessions from both collections in a Principal Component Analysis (PCA) and Unweighted Neighbor Joining (NJ) dissimilarity tree. Accessions from the ex-situ core collection are scattered evenly among both graphs indicating that the allelic diversity within the ex-situ core collection is a representative subset of the total in-situ diversity maintained by farmers in Huancavelica. Analysis of Molecular Variance (AMOVA) confirms that the principal source of variation is located within the *in-situ* and *ex-situ* collections (table 2.16). Only 1.16% of variation can be assigned to differences between both collections.

Several clusters located above 25% of the dissimilarity coefficient are composed entirely of accessions belonging to the in-situ population. Cultivar diversity within the department of Huancavelica is higher than diversity present in the geographically restricted subset of the exsitu core collection. Only 6 groups of pure duplicates, compromising 8 accessions from the exsitu collection and 12 accessions from the in-situ collection, are shared between both populations. Farmer families maintain unique genotypes (cultivars) characterized by specific combinations of alleles which are not necessarily present in the subset of the core ex-situ collection based on the geographical origin of its constituting accessions.

Figure 2.4: Graphic display of a Principal Component Analysis (PCA) and Unweighted Neighbor Joining (NJ) dissimilarity tree comparing the molecular diversity within the total *in-situ* collection (n=989; Huancavelica department) with a CIP's core *ex-situ* collection (n=173; Huancavelica, Ayacucho and Lima departments)



^{*} dark blue = accessions belonging to the in-situ collection; red = accessions belonging to the ex-situ collection

Table 2.16: Comparison of in-situ and ex-situ populations (AMOVA)

Source of variation	d.f.	Sum of squares	Variance components	Percentage of variation
Among the <i>in-situ</i> and <i>ex-situ</i> populations Within the <i>in-situ</i> and <i>ex-situ</i> populations Total	1 1160 1161	66.994 17470.597 17537.591	0.176 Va 15.061 Vb 15.237	1.16 98.84 100
Fixation Index: FST: 0.01157		Significance test (Va and FST / P	•	ns):

2.4 Discussion and conclusions

Data confirms that contemporary species and infraspecific diversity of potato as maintained on-farm in the department of Huancavelica is high. Farmers maintain all levels of ploidy (2n=2x=24 to 2n=5x=60) within their cultivar pools with tetraploids being most and pentaploids least abundant. This is a normal ploidy distribution pattern when compared with earlier collections in central Peru and CIP's ex-situ collections (Hawkes, 2004; Huáman et al., 1997; Ochoa, 1999, 2003). The same is true for the relative frequencies of botanical species identified. S. tuberosum subsp. andigena, S. chaucha and S. goniocalyx are most abundant followed by S. stenotomum, S. juzepczukii and S. curtilobum. The number of diploid accessions belonging to

S. goniocalyx and S. stenotomum represented about a guarter (24.9%) of the total samples, confirming previous reports that central Peru is a center of genetic diversity of these two species. It is interesting to note that what farmers identified as native cultivar stocks also contained S. tuberosum subsp. tuberosum. Old improved cultivars of hybrid origin, while having disappeared from regional markets, are still maintained by farmers who have incorporated them in their "native" cultivar collections. There is no evidence of species loss with the notable exception of S. phureja. It seems that cultivation of S. phureja has diminished drastically, possibly because of direct replacement by improved cultivars which nowadays predominate in production areas below 3,400 m where S. phureja was traditionally grown. Limited dormancy, which farmers report to have led to the loss of seed when they had to temporarily abandon their homes during the years of rural violence, may have been another factor contribution to the species scarcity.

Morphological characterization suggests the overall regional cultivar pool consists of at least 557 unique cultivars. Individual households maintain as much as 160 unique cultivars contributing significantly to the overall regional total. In some villages such as Villa Hermosa, where high numbers of unique cultivars are conserved, numerous families living in the higher parts of the community (> 4,000 m) grow large numbers of cultivars. Yet, in other communities, such as Allato, relatively few locally recognized families conserve large cultivar stocks representing most of the diversity found in that particular community. Even in communities that are highly market integrated, such as Huayta Corral, total morphological diversity is still high. This can be partially explained by farmer consumer preferences. While farmers produce few commercial cultivars for the market they prefer complete cultivar mixtures (chaqru) for their own consumption. These complete cultivar mixtures are associated with quality traits such as texture and taste.

Molecular characterization with 18 highly polymorphic SSR microsatellite markers suggests the overall regional cultivar pool consists of at least 406 unique cultivars. The difference with morphological characterization can be partially explained by the total sample size used. While molecular characterization was done for 8 farmer family collections from 6 communities (n=989), morphological characterization was applied to 38 farmer family collections from 8 communities (n=2,481). However, results obtained through molecular characterization confirm that farmer family populations, geographically distanced subpopulations and the overall regional population are highly diverse in their cultivar content.

Analysis of Molecular Variance (AMOVA) shows that the principal source of variation is encountered within rather than between the farmer family subpopulations. Most alleles are shared among farmer family and geographically distanced populations, thus offering a buffer for stress that a particular subpopulation might be subjected to, such as hails, frosts or other extreme events that might cause the loss of specific allele combinations. On the other hand, the specific value of farmer family and geographically distanced subpopulations is also complementary in the sense that most contain both scarce to rare alleles and unique alleles restricted to particular subpopulations. Even though alleles unique to a particular subpopulation are relatively few in relation to the total number of alleles, their long-term and ongoing evolutionary contribution should be considered as potentially highly valuable. Final or "stable" subpopulations are exceptional within a context of on-farm conservation and the dynamic management of potato genetic resources in the hands of farmers, subject to seed flow, mutation and possibly gene flow, is arguably one of the principal added-values that make in-situ conservation and a proper understanding of its underlying processes so important.

Morphological versus molecular characterization of the same potato cultivar accessions is shown to have limited correlation among each other. Both result in robust dendrograms with high matrix correlation values (R) when comparing (dis)similarity against cophenetic matrices for each individual system of characterization. Yet, comparisons of dendrograms obtained with the different systems of characterization results in negative matrix correlation values. The two systems of characterization are based on different sets of tools and can be considered as separate

but complementary. As expected, the use of 18 SSR microsatellite markers for characterization of the same (sub)populations resulted in a more rigid classification of unique cultivars when compared with characterization based on environmentally stable morphological character states. Morphological characterization is more sensitive to human error and potentially results in artificial higher diversity indices compared to molecular characterization when studying large cultivar populations. Yet, a comparative added-value of morphological descriptor use relates to its relative accessibility and inexpensive application by groups of researchers or crop conservationists without access to molecular technologies.

A comparison of the molecularly characterized *in-situ* population from Huancavelica with a geographically delimited subset of CIP's ex-situ core collection from central Peru shows that a high proportion of allelic diversity (98.84%) is shared between both collections. The in- and exsitu gene pools are highly complementary and at the allelic level the geographically delimited ex-situ core collection is highly representative of the contemporary on-farm potato genetic diversity maintained in Huancavelica. Genetic erosion, when defined as the loss of alleles in an on-farm setting, seems to be non-existent. On the other hand, farmer in Huancavelica conserve numerous cultivars or genotypes characterized by specific allele combinations not present in the geographically restricted ex-situ core collection. Part of this difference is likely related to the size of the two populations compared: 989 accessions in-situ versus 173 accessions ex-situ. Within the ex-situ collection this difference is probably covered by accessions from origins other than central Peru as duplicates and similar morphotypes have been excluded from the core collection (Huamán et al., 1997). Further, in-situ conservation of potato genetic resources by Andean farmers is dynamic. It is probable that seed flows between Peru's departments within the period of original acquisition of the ex-situ collection, 20 to 30 years ago, and the time of collection of the in-situ population must have been considerable, changing the regional composition of genotypes in the process. Evolution within an in-situ context, through mutations or possible gene flow, may also have contributed to the encountered differences at the genotype level (Celis et al., 2004; Hawkes, 1994; Johns and Keen, 1986; Quiros et al., 1992). Allelic diversity is embedded within cultivar diversity and this research shows that farmers in Huancavelica are excellent custodians of both units of conservation.

Indigenous biosystematics of Andean potatoes: folk taxonomy, descriptors and nomenclature¹

Stef de Haan¹, Merideth Bonierbale¹, Marc Ghislain¹, Jorge Núñez¹ and Guillermo Truiillo²

- ¹ International Potato Center (CIP), Avenida La Molina 1895, Lima 12, Peru, s.dehaan@cgiar.org
- ² Arkansas Biosciences Institute, Arkansas State University, 504 University Loop East 101 Jonesboro, AR 72401, USA

Keywords: potato cultivars, indigenous knowledge, *in-situ* conservation, SSR markers, Huancavelica, Peru

Abstract

Indigenous biosystematics consists of subsystems of folk taxonomy, descriptor use and nomenclature. Folk taxonomy of Andean potatoes recognizes at least five ranks. The folk generic rank is composed of three taxa: Arag Papa (semi-wild / consumed), Papa Tarpuy (cultivated / consumed), and Atog Papa (wild / not consumed). Folk specific taxa (= cultivar groups) and varietal taxa (= cultivars) are abundant within the generic taxon of *Papa Tarpuy*. Use categories and agroecological criteria do not constitute main differentiating factors. Folk varietal taxa cluster well when using formal morphological descriptors; folk specific taxa less so. A moderate concordance, albeit with considerable exceptions, exists between folk specific or varietal taxa and their genetic make-up as characterized with molecular markers (18 SSR microsatellites). The coherence of clustering in a dissimilarity tree (dendrogram) varies for each folk specific (9) or varietal taxon (2) considered.

Farmers use a repertoire of 22 plant and 15 tuber descriptors, each with specific character states in the Quechua language. Farmers are well-able to recognize specific cultivars based on aboveground plant parts only (without exposing tubers). Nomenclature is regionally consistent for common cultivars, while inconsistent for scarce cultivars. Primary cultivar names (nouns) generally refer to a folk specific taxon through predominant metaphorical reference to tuber shape. Secondary cultivar names (adjectives) predominantly provide direct reference to tuber color.

This chapter is published in a different version as a journal article: De Haan, S., Bonierbale, M., Ghislain, M., Núñez, J., and Trujillo, G. 2007. Indigenous biosystematics of Andean potatoes: folk taxonomy, descriptors, and nomenclature. Acta Horticulturae 745:89-134.

3.1 Introduction

The effectiveness and sustainability of externally driven or interventionist *in-situ* conservation efforts rely on enhanced knowledge and understanding of what farmers actually do and why they do it. Therefore a good understanding of how farmers themselves classify, identify, and name, and consequently make an inventory of their crop genetic diversity, can enhance the communication interface between insiders (farmers) and outsiders (research scientists). The interface between what insiders and outsiders talk about when they refer to agrobiodiversity is largely defined by a thorough understanding of indigenous biosystematics.

The purpose of this chapter is to compare the system of indigenous biosystematics of Andean potatoes as maintained by farmers in the department of Huancavelica, Peru, with previously reported subsystems for others regions (e.g. Brush, 1980, 2004; Zimmerer, 1996). The chapter provides new angles of structural comparison for the folk taxonomical subsystem based on characterization with formal morphological descriptors, highly polymorphic molecular markers, and species identification. Moreover, special attention is given to the use of folk descriptors for cultivar recognition and naming, and the nomenclatural structure of cultivar names.

3.1.1 Defining and comparing indigenous biosystematics

While formal biosystematics of cultivated potatoes is still under dispute (see Huamán and Spooner, 2002; Spooner et al., 2007), Quechua farmers in the Peruvian Andes employ an indigenous classification system that is based on hundreds of years of intense in-situ management of potato genetic resources. Human nature and instinct favor the classification of all things that surround us, be it our family structure, the foods we eat, or the natural environment. This is equally true for past and present civilizations, and scientific or "folk" communities and their inherent knowledge systems. The classification of the world around us, either in tangible (e.g. potato cultivars) or intangible (e.g. spiritual) representations, allows us to communicate its existence and define relative disorder as to make it more compliant with specific sociocultural contexts. Useful classification almost automatically implies a minimal level of group consensus. The basic terms and rules of systematic order have to be agreed upon and communicated. Objects have to be recognized and afterwards defined. This in turn implies that object definitions have to be communicable and transferable, through either language or symbols.

Indigenous biosystematics can be defined as the commonly applied and recognized folk wisdom of identifying, classifying, naming, and relating living organisms as practiced by a particular culture or ethnic group. Indigenous biosystematics consists of the following subsystems: folk taxonomy, folk descriptors, and indigenous nomenclature. Folk taxonomy consists of an increasingly inclusive or exclusive set of orders: folk ranks and taxa. Folk descriptors are morphological or complementary character states used to identify cultivars. Indigenous nomenclature involves systems of naming: logic, consistency, linguistic structures. Indigenous biosystematics is used in thisd chapter as the overarching term that pulls together the theoretical and practical basis of otherwise dispersed, and often synonymous, systems of folk taxonomy (Bellon and Taylor, 1993; May, 2005; McGuire, 2005, p.161; Zimmerer, 1996, p.197), folk botany (Berlin, 1999), folk botanical classification (Cozzo, 2002), folk classification (Martin, 2004, p.218), folk biological classification (Hunn, 1999b), folk biological taxonomy (Atran, 1999; Brown, 1985), ethnobiological classification (Berlin, 1992), ethnotaxonomy (Ballón Aguirre et al., 1992, p.36; Cotton, 1996, p.256), ethnobotanical classification (Cotton, 1996, p.257), native taxonomy (Gade, 1975, p.205), and indigenous taxonomy (Rajasekaran and Warren, 1995). Scientific studies of indigenous biosystematics seek to unravel the categorization of folk ranks and taxa, the morphological character states, use, and other criteria applied in categorization, and the inherent meaning and logic as consistently applied to vernacular nomenclatures.

² Cultivar group = a group of properly named cultivars, based on one or more criteria (Spooner et al., 2003).

Table 3.1 compares and contrasts formal and indigenous biosystematics. The two systems can be combined to assess the relationships between them for specific populations, either by relating vernacular names with formal species identification (e.g. Borgtoft et al., 1998; Brack Egg, 1999; Wong et al., 2002) or by comparing the genetic relatedness of cultivar groups² recognized by local informants (e.g. Emshwiller, 2006; Quiros et al., 1990). Formal and indigenous biosystematics are arguably complementary, as they can be combined in order to obtain insights into the links of categorization rationales and systems applied to ex-situ collections maintained in genebanks and in-situ populations managed by farmers.

Table 3.1: Formal and indigenous biosystematics compared

	Formal biosystematics	Indigenous biosystematics
Origin	Linnaean taxonomy; Carolus Linnaeus (1707–1778 A.D.) publications of Systema Naturae (1735) and Species Plantarum (1753)	Probably as old as human history itself; Theophrastus (372–287 B.C.) recorded early Greek folk taxonomy
Epistemology	Disimbedded from social relations and thus considered to be objective and universal	Imbedded in sociocultural relations and specific contexts with a certain level of universal principals
Methodology	Taxonomy and botany based on predefined ranks and binomial nomenclature	Based on regional experience, expertise, and criteria
Tools	Diverse, ranging from the use of herbarium specimens, morphological descriptors, genetics, biochemistry, bioinformatics, and statistics	Mostly morphological character states based on characters visible to the eye, although other criteria such as use or taste may also be of importance
Regulation	International Code of Botanical Nomenclature (ICBN), International Code of Nomenclature of Cultivated Plants (ICNCP)	Imbedded within a culturally agreed upon system of "rules of the game" maintained by its users
Aims	Classifying living organisms, their taxonomic relationships, and evolutionary origin for scientific purposes and by universals criteria	Classifying living organisms and their perceived relationships by localized and culturally defined criteria
Language Transfer	Botanical Latin (universal) Written	Multilingual (context specific) Mostly oral

Source: own elaboration

3.1.2 Indigenous biosystematics as indigenous knowledge

Indigenous knowledge (IK), also sometimes referred to synonymously as traditional environmental knowledge (TEK) or collective knowledge (CK), is a valuable resource and priceless part of the world's cultural heritage (Alcorn, 1995; Hunn, 1999a; Laird, 2002; Prain, 1993; Slikkerveer, 1999). Indigenous biosystematics is a subsystem of the indigenous knowledge system associated with the potato (see fig. 3.1 for a simplified scheme). Indigenous knowledge systems are typically dynamic and adaptive to changing sociocultural environments. Newly invented or exotic knowledge can become incorporated, while other components may be replaced or become lost (McClatchey, 2005). Knowledge transfer from parents to children is experience-based and occurs predominantly in practical settings (Stobart and Howard, 2002). Depending on the specific knowledge domain, it may be linked to age, gender or social status (Howard, 2003).

Global concern about the state of indigenous knowledge has resulted in changing global and national policy and legislative environments (Brush, 1996). Debate about indigenous

knowledge has also brought about dichotomies, at the center of which is a perceived divide between, for example, so called Western "scientific" and Andean "contextual" knowledge (Van der Ploeg, 1989). Where these two knowledge systems collide, a new reality emerges, which is neither necessarily ideologically neutral nor detrimental.

■ Folk taxonomy (folk Resistance Food systems ranks & taxa) Storage Seed systems Local descriptors Medicine Exchange systems Nomenclature Others Others Biosystematics Traits Use systems Potato - Indigenous Knowledge System Land use and Ritual, cultural and Learning, adaptation cultivation practices and transfer subsystem predictive practices Field scattering Offerings IK transfer Sectoral fallowing Textile and Reinvention art Field preparation dances Incorporation Others Others Astrology Others

Figure 3.1: Simplified scheme of the potato indigenous knowledge system in the Andes

Source: own elaboration

3.1.3 Indigenous biosystematics of Andean potatoes in literature

Folk taxonomy

Weston La Barre (1947) provided one of the first written accounts of the "folk taxonomy" of Andean potatoes. Linguistic analyses of the nomenclature of 209 cultivar names led him to conclude that potato taxonomy is based upon a simple binomial scheme. Indeed, La Barre (1947, p.84) is concerned with linguistic taxonomy, something he clarifies in his article when writing "a nomenclature in which (linguistically speaking) a well developed native taxonomy inheres". La Barre (1947), like Hawkes (1947), draws attention to the logic structure³ of indigenous variety names with a descriptive word (noun) for the (cultivar) group and a modifying adjectival word (often a color name) to distinguish the specific cultivar. La Barre (1947) also points out that potatoes are often divided into two major kinds, those used for simple cooking and those used for preparing freeze-dried *chuño*. This basic use-based classification into two groups is commonly considered a major differentiation factor within the folk taxonomical systems of Andean potatoes (e.g. Towle, 1961, p.85; Zimmerer, 1992, p.65; Zimmerer, 1995, p.136).

Zimmerer (1991b, p.31-33; 1996, p.195-197) reports potato folk taxonomy in Paucartambo (Cusco, Peru) to consist of four metacategories based on utilitarian objectives: boiling potatoes (native mealy cultivars), soup or peeling potatoes (watery improved cultivars), freeze-drying potatoes (native bitter cultivars), and money potatoes (watery improved cultivars). Furthermore, Zimmerer (1996) argues that because criteria such as mealy versus watery happen to match several traits that are key to the taxonomic divisions set out by biological science, the use

³ Harrison (1989, p.181-184) draws attention to the ethnocentric nature of this kind of "logic", arguing that it reveals more about Hawkes's and our own thought patterns than those of the Andean peoples.

categories of Quechua cultivators actually correspond to scientific units. These scientific units in turn also fit with clearly defined farm spaces or production zones. Zimmerer (1996) also observes a gap or absence of folk ranks between the grand scale of use categories and the fine-scale distinction at which individual cultivars are identified.

Stephen Brush has reported widely on the folk taxonomy of Andean potatoes (Brush, 1980, 1992, 1998, 2004; Brush et al., 1980; Brush and Taylor, 1992). Brush (2004, p.102-104) reports four ranks within Andean potato folk taxonomy: genus (*Papa*), species (*Atoq Papa*, *Araq Papa*, *Mikhuna Papa*, *Haya Papa*), variety, and subvariety. Furthermore, he points out that Andean potato farmers distinguish potatoes by tuber phenotype, ecology, and use. Varieties are distinguished primarily according to tuber characteristics while subvarieties are contrasted only by tuber color (Brush, 2004). Brush (2004) also notes that farmers contrast modern potato varieties that have been introduced since 1950 with local or native varieties.

Folk descriptors

Accounts of the use of folk descriptors (plant morphological character states) and their importance as a component of the indigenous biosystematics of Andean potatoes are scarce. Formal descriptors for Andean potatoes had already been developed early in the twentieth century (Soukup, 1939) and have been improved at several instances (Huamán et al., 1977; Huamán and Goméz, 1994; Gómez, 2000). However, morphological characters used and recognized by farmers, either for flowering plants or tubers, have been little studied. It has been suggested that Andean farmers are not able to recognize potato cultivars without exposing tubers. Hawkes (1947, p.222) literally states "when seeing a plant growing in the field and wishing to know the variety, very few Indians are able, in my experience, to name it without exposing some of the tubers". Gade (1975, p.205) mentions that the flower, leaf, or plant form are of no significance in the folk botany of Andean potatoes. Brush (2004, p.103) points out that varieties are distinguished primarily according to tuber characteristics and that only in rare cases nontuber characteristics such as stem or flower color are involved. The literature suggests that native cultivar names are largely based on tuber characteristics (La Barre, 1947; Ballón Aguirre et al., 1992; Ballón Aguirre and Cérron-Palomino, 2002). However, this does not necessarily imply that farmers do not use other plant characters to distinguish and recognize cultivars.

Nomenclature

Registers and accounts of vernacular nomenclature are among the earliest and most abundant evidence of indigenous potato biosystematics. A few years after the conquest of the Inca Empire, chroniclers provided written evidence of nomenclature applied to potatoes. These accounts are mostly registers of general names applied to the potato. Only in few cases did they include references to infraspecific diversity such as cultivars (e.g. Bertonio, 1612). At the time of the conquest, just as today, Quechua and Aymara were the most widely spoken Andean languages (Chirinos, 2001; Rojas, 1998). General Quechua words applied to potato are *Papa* and *Akshu* (table 3.2). The word *Papa*, referring to the Quechua word for the cultivated potato, was reported by Cieza de León (1553), De Acosta (1590), De la Vega (1609), De Molina (c. 1570–1584), De Ondegardo (c. 1560), De Zárate (1555), González Holguín (1608), Guamán Poma de Ayala (1583–1613), Polo de Ondegardo (c. 1560), and Vázquez de Espinoza (c. 1629). *Papa* is still the most common Quechua⁴ word used for the potato crop. It is used throughout the Andes and has been incorporated more widely into the Latin American Spanish vocabulary.

The word *Papa* is also commonly used as a direct reference to wild or semi-wild potato species (*Solanum* sect. *Petota*). At the same time it is also used to refer to a broader group of plants, most of which produce roots and tubers. Examples, mentioned by Soukup (1994) and Brack Egg (1999),

⁴ Hawkes (1947) and Ballón Aquirre and Cerrón-Palomino (2002) provide ample discussion on the origin and use of the word *Papa* in Quechua.

include Papa Caribe (*Dioscorea bulbifera*), Papa Ckora (*Stachys* spp.), Papa China (*Colocasia* spp., *Xanthosoma* spp.), Papa Cholón (*Dioscorea* spp.), Papa de Cantón (*Colocasia* spp.), Papa de Montaña (*Dioscorea trifida*), Papa Semitona (*Dioscorea* spp.), Papa Japonesa (*Colocasia* spp., *Xanthosoma* spp.), Papa Lisa (*Ullucus tuberosus*), Papita de San Juan (*Begonia* spp.), and Sacha Papa (*Philodendron lechlerianum*). Therefore, it is a generic term that is most commonly but not exclusively applied to the cultivated potato.

Table 3.2: Quechua and Aymara generic names for the potato

Language	Term	Written variants	Present-day use
Quechua	Рара		Throughout the Andean region, commonly used both by Quechua and Spanish speakers
	Akshu	Ajsu, Acsu, Acczu	Used only in the department of Junin, central Peru. ⁵ Used by Quechua speakers (Chinchaysuyo dialect)
Aymara	Choque	Choke, Cchoqque, Chu'ugi	Altiplano region: southern Peruvian highlands and Bolivia. Used by Aymara speakers
	Amqa	Amka, Amcca, Amkha	Scarcely used in some local Aymara dialects

Sources: Ballón Aguirre and Cerrón-Palomino, 2002; Hawkes, 1947

The term *Akshu*, in reference to the Quechua word for the cultivated potato, has been reported in literature (see Ballón Aguirre and Cerrón-Palomino, 2002; Brack Egg, 1999, p.467; Brack Egg, 2003, p.120; Brush, 1980, p.41-42; Brush *et al.*, 1980, p.10-12; Cárdenas, 1989, p.35; Carranza Romero, 2003, p.33; Krenmayr *et al.*, 2000; Patrón, 1902; Soukup, 1994, p.382). Its use is limited to central Peru and originates⁶ prior to 1560. Brush (1980, p.41-42) and Brush *et al.* (1980, p.10-12) initially used the term *Akshu* in a description of potato folk taxonomy, but changed *Akshu* for *Papa* in later publications while maintaining the same basic scheme of folk ranks and taxa (Brush, 1992; Brush, 1998, p.123; Brush, 2004, p.104; Brush and Taylor, 1992, p.233).

General terms for the potato in the Andean Aymara language are *Choque*⁷ (*Ch'uqi* in modern orthography) and *Amqa* (table 3.2). The word *Choque* (potato) is cited in Arnold and De Dios Yatipa (1996), Brack Egg (1999, p.467; 2003, p.120), Cárdenas (1989, p.35), Christiansen (1967, p.15), Hawkes (1947, p. 212), La Barre (1947, p.87), Patrón (1902), and Soukup (1939, p.63; 1994, p.382). Reported by Bertonio⁸ (1612), its meaning was translated in Spanish as "papas, comida ordinaria de los indios", which in turn translates in English as "potatoes, ordinary food of the Indians" (Ballón Aguirre and Cerrón-Palomino, 2002, p.38). Contemporary use of the word *Amqa* (Ballón Aguirre and Cerrón-Palomino, 2002, p.48–49; Bertonio, 1612; Cárdenas, 1989, p.35; Hawkes, 1947, p.212)

⁵ Carranza Romero (2003, p.33) also reports the use of Akshu in the department of Ancash, while Quesada (1975) mentions its use in the department of Cajamarca (Northern Peru).

⁶ Hawkes (1947, p.211) mentions that: "in a vocabulary of the Chinchaysuyo language (1603) [should be dialect], Jean de Figueredo mentions the word Acsu = papas'. Ballón Aguirre and Cerrón-Palomino (2002, p.36), when referring to the Lexicón o Vocabulario de la Lengua General del Peru written by Fray Domingo de Santa Tomas and published in 1560, mention that the text includes <Acssu> "papas, manjar de los indios", which roughly translated as "potatoes, delightful food for the Indians".

Hawkes (1947, p.212) indicates that Choque may refer specifically to the raw (uncooked) potato. This is contradicted by Arnold and De Dios Yatipa (1996, p.434) who mention that the word means both potato and raw things in general. La Barre (1947, p.87) also considered a specific meaning for the word Choque when writing: "Aymara divide all potatoes in two major kinds, Chchoqhe (which may be eaten after simple cooking) and Lukki (which are bitter and inedible unless frozen, fermented, and dried into food called chuñu)". This in turn is contradicted by Hawkes (1947, p.212), who wrote "I encountered the word choke eight times; these sorts were bitter and were also known as Luki". However, common opinion considers the word Choque to be a general term for potato.

One of the most cited works, because of its importance as an early register of Aymara potato nomenclature, is Bertonio's (1612) dictionary of Aymara. This dictionary lists several potato and cultivar names, and other terms related to the crop. More than half a century ago, Hawkes (1947, p.206) wrote "certain classes of potatoes mentioned by Bertonio are still in use at present day." Brush (2004, p.102), referring to the same dictionary, points out that "while it is unlikely that similarly named varieties grown today are biologically the same as those mentioned four centuries ago, the persistence of varietal names for fifteen to twenty generations of farmers is remarkable."

seems to be extremely rare⁹. Other general Aymara terms reported for the cultivated potato are Kea (Christiansen, 1967; Patrón, 1902) and Apharu (Brack Egg, 1999; Soukup, 1994). Both cases concern incorrect translations from Bertonio's (1612) dictionary¹⁰.

General words for the cultivated potato in numerous indigenous Latin American languages other than Quechua or Aymara have been reported (table 3.3). Quechua, Aymara and Spanish names applied to diverse semi-wild potato species and special cases, such as escapes from cultivation, also offer a rich sample of Andean vernacular nomenclatures (see appendices II, III, and IV).

Table 3.3: General names for the potato in other indigenous languages

Language / ethnic group	Reported names for potato	Source
Aguaruna (Peru)	Moy Papa, Pua, Quinqui	Brack Egg (1999); Soukup (1994)
Araucano (Chile)	Poñi, Poñu	Cardenas (1989), Christiansen (1967)
Asháninka/Campa (Peru)	Catzari, Impari, Maona, Mojaqui,	Brack Egg (1999); Hawkes (1947);
	Moski, Mutza, Tseri, Zanaro	Soukup (1994)
Chibcha (Colombia)	lomuy, lomza, Yomsa, Yomuy	Hawkes (1947), Cardenas (1989)
Colorado/Cayapa (Ecuador)	Pulu, Pulyu	Hawkes (1947)
Jacaru (Peru)	Papa	Belleza Castro (1995)
Páez (Colombia)	Caca, Kaca	Hawkes (1947)
Uru-Chipaya (Bolivia)	Curao Kara, Kesia	Brack Egg (1999); Soukup (1994)
Yuracare (Bolivia)	Cotohue, Cuinire, Obe, Pospo, Puspu, Some	Hawkes (1947)

Source: own elaboration

The rich nomenclature applied to potato cultivar groups and individual cultivars is especially relevant as a component of indigenous biosystematics because it is here where notable diversity is found. Unfortunately, early chroniclers did not register the Ouechua and Aymara nomenclature of cultivar groups and individual cultivars in great detail. Some chroniclers did notice, but not list, infraspecific variability; for example Cieza de León (1553), quoted in Cabieses (1995, p.77), described various types of potatoes when writing "round, large ... white, yellow, purple ... excellent dish for the Indians and for some Spaniards".

Bertonio's (1612) list of cultivars is an exception. His list of Aymara cultivar names included Puma Coyllu, Amajaa, Ahuachucha, Ppatticcalla, Nayrappoco, Vlla Talla, Allca Hamacorani, Allca Phiñu, Kusku, Vila Kapi, Huatoco, Apichu, and Ccullukauna. Several aspects of this list are worth analyzing. First, some of the names are remarkably or exactly the same as those reported by La Barre (1947) and Soukup (1939). For example, *Phiñu* is considered a (cultivar) group by La Barre (1947) and includes the cultivar Algha Phiñu reported as Allca Phiñu by Bertonio (1612). Second, some of the basic principles of assigning cultivar names are reflected in Bertonio's list of cultivar names. These include references to animals and animal parts, e.g. the puma as reflected in *Puma* Coyllu (Bertonio, 1612) and contemporary Quechua cultivar names such as Puma(pa) Makin (puma paw). Another example is the naming of cultivars after look-alike plant parts of other crop species, e.g. Apichu, the original Quechua name for the sweet potato, Ipomoea batatas

⁹ Hawkes (1947, p.212) wrote "the word Amka seems to have died out". The possibility of the word Amqa still being used today is raised by Ballón Aguirre and Cerrón-Palomino (2002, p.39) when they state "for reasons that we ignore, the term < Amca>, which subsists in some local dialects on both sides of the Peruvian-Bolivian border, has been replaced in the general Aymara of Puno by < Choque>, which is the present general designation of the potato in this language".

¹⁰ Bertonios (1612) original translation of the word Kea was "potatoes that emerge when others are planted, for having remained below the soil". So the term Kea is specific and refers to reemerged potatoes from last years plantings, nowadays referred to as Papa(s) Wacha(s) or Papa(s) Kipa(s) in Quechua. The word Apharu was reported by Bertonio (1612) as meaning "wild potato" and has as such been correctly copied in other dictionaries (e.g. De Lucca, 1983).

(Herrera, 1923, p.446; Herrera, 1942, p.180; Towle, 1961). This is also still applied in contemporary Quechua potato cultivar naming practices; e.g. in the case of the common potato cultivar *Camotillo*, named so after its resemblance with *Camote*, the current popular name of Mexican origin for sweet potato (Hawkes, 1947, p.219; Herrera, 1942, p.180).

Extensive lists of Quechua, Aymara, and Spanish cultivar names have been compiled from the beginning of the twentieth century onward, when potato collection expeditions in the Andes started. These include lists of original passport data, which accompanied the establishment of early genebank collections (e.g. Hawkes, 1947; Ochoa, 2003; Vargas, 1949, 1956). These lists are valuable sources of information for the structural or linguistic comparison of potato cultivar group and cultivar names. While some lists are stored in databases as passport data belonging to genebank collections, other regional lists have been published in literature (e.g. Ascue Muñoz, 2003, p.34; Asociación Urpichallay, 1999, p.82-83; La Barre, 1947, p.88-99; Pérez Baca, 1996, p.69-76; Schulte, 1996, p.139; Soukup, 1939; Tapia, 1999, p.43-45; Valdizán and Maldonado, 1922, p.307-323; Vargas, 1936, p.217-223).

3.2 Materials and methods

Research was conducted in 8 farmer communities from the department of Huancavelica (see Chapter 1).

3.2.1 Folk taxonomy

Folk taxonomy was researched with the use of: a. grouping exercises with farmers, b. participant observation, c. comparison of farmer-recognized groups with formal classification. Grouping exercises with farmer families were methodologically adapted from ethnobotanical field inquiries (Cotton, 1996; Grenier, 1998; Martin, 2004; Prance et al., 1997). The farmer family was the basic unit of inquiry and therefore discussion and consensus among family members was allowed. A total of 68 participatory grouping exercises were conducted with farmer families (June till Septemer 2004). Farmers were presented with a mixed fixed sample of tubers from cultivated, wild, and semi-wild potato species. Farmers and their families were asked to classify the sample into what they considered to be its taxonomic structure. The basic taxonomic structure was referred to as a "family structure" in order to make the basic question, about relative (non)relatedness and in- or exclusiveness, simple and in reference to a well-known institution. In addition to the physical grouping exercise, participants were asked about the names and characteristics of higher ranks, which cannot necessarily be represented by real samples. The constituents of each group, rank, or taxa, as recognized by the informants, were recorded, as were the main characteristics that defined these. Aditionally, participant observation as a social research method was applied (Jorgensen, 1989; Spradley, 1980).

Families with appreciable diversity were identified and seed-tubers of each farmer-recognized cultivar stored in net-bags. Accessions were labeled and on-farm trials with a minimum of five and a maximum of ten plants per accession installed (2003-2004 agricultural season). A total of 8 farmer family stocks from 6 research communities, representing a total of 1007 accessions or farmer-recognized cultivars, were morphologically and molecularly characterized. A subset of 165 accessions representing 16.4% of the total population and belonging to 11 farmer-recognized folk taxonomic entities - nine folk specific taxa or cultivar groups and two folk varietal taxa or unique cultivars - were selected for comparison with formal morphological descriptor data. The nine common folk specific taxa or cultivar groups, each represented by diverse cultivars, were *Gaspar*, *Ipillu*, *Llumchuy Waqachi*, *Masa Waqachi*, *Ñata*, *Pasña*, *Ritipa Sisan*, *Suytu*, and *Wayru*. The two common folk varietal taxa or individual cultivars, each represented by accessions from various farmer families, were *Peruanita* and *Sirina*. Farmers considered these cultivars as unique units and not part of a specific cultivar group. Morphological

description was done with the International Potato Center's descriptor list, including its standard color card (Gómez, 2000; Huamán and Gómez, 1994). This formal list consists of 17 morphological descriptors with a total of 32 morphological character states, 18 of which are considered to be environmentally stable (appendix I). Berry color and berry shape were not recorded because of early frosts and consequent abortion of berries. A similarity analysis with an average taxonomic distance coefficient (DIST), Sequential Agglomerative Hierarchal Nested (SAHN) cluster analysis, and Unweighted Pair Group Method Arithmetic Average (UPGMA) clustering method was carried out for all 165 accessions using NTSYS-pc 2.1 software; none of the accessions had missing data.

A subset of 190 accessions¹¹ representing 18.9% of the total population was selected for comparison with molecular marker data. A total of 18 highly polymorphic microsatellite (SSR) loci were used for genetic fingerprinting: STM0019a, STM0019b, STGBSS, STM0037, STM0031, STM1052, STM1106, STM5127, STG0006, STG0010, STG0020, STI0003, STI0014, STI0022, STI0023, STI0030, STI0032, and STI0036 (Feingold et al., 2005; Ghislain et al., 2004; Milbourne et al., 1998; Núñez et al., 2005). The microsatellite loci covered the whole genome (12 chromosomes), covering a range of 6 to 17 alleles per SSR loci (average 10) and a PIC (Polymorphism Index Content¹²) range of 0.584 to 0.834 (average 0.726). Table 3.4 provides a summary of the SSR markers used, the number of alleles, allele sizes, and PIC encountered within the total population. Standard procedures as practiced at the International Potato Center (CIP) were applied, including DNA extraction with DNeasy 96 plant kits, high throughput genotyping with a LI-COR 4300 DNA Analysis System, and SSR allele scoring with SAGA Generation 2 software (LI-COR). A dissimilarity

Table 3.4: Summary of SSR marker coverage - number of alleles, range of alleles, and **Polymorphic Information Content**

SSR Name	Source (*)	Number of Alleles	Range of Alleles (bp)	PIC
STM0019a	SCRI	17	159– 213	0.756
STM0019b	SCRI	11	93–116	0.584
STGBSS	SCRI	10	140–157	0.813
STM0037	SCRI	11	89-133	0.728
STM0031	SCRI	8	185–211	0.702
STM1052	SCRI	7	226-263	0.783
STM1106	SCRI	10	130–196	0.800
STM5127	SCRI	13	248-291	0.834
STG0006	TIGR	8	148–178	0.610
STG0010	TIGR	7	176–186	0.630
STG0020	TIGR	13	139–169	0.800
STI0003	IDAHO	11	149–188	0.678
STI0014	IDAHO	7	136–154	0.688
STI0022	IDAHO	6	131–151	0.670
STI0023	IDAHO	14	172-230	0.726
STI0030	IDAHO	9	104–125	0.801
STI0032	IDAHO	10	127–148	0.717
STI0036	IDAHO	11	133–164	0.747

Source: Ghislain et al., 2004; * SCRI (Scottish Crop Research Institute; Dundee, Scotland, UK), TIGR (The Institute of Genomic Research; Rockville, USA), IDAHO (University of Idaho; Moscow, USA)

¹¹ These 190 accessions are from the same original population (1007 accessions) from which the 165 accessions for comparison with morphological data were originally selected. The difference is caused by a lack of complete descriptor data in the case of the subset used for morphological comparison.

¹² The Polymorphism Index Content (PIC) was calculated with Nei's statistic (Nei, 1973, 1987): PIC= $1-\sum(p^2)$, where "p" is the frequency of the i-th allele detected in all individuals of the population.

tree was built with complete data from all 190 accessions using an Unweighted Neighbor Joining (NJ) clustering method for a dissimilarity matrix calculated with the Jaccard's coefficient using DARwin 4.0 software¹³.

3.2.2 Folk descriptors

Folk descriptors were researched with the use of:a. free and indicated listing exercises in farmer's mixed cultivar plots at flowering stage, b. free and indicated listing exercises with tuber samples of mixed cultivars (Cotton, 1996; Martin, 2004). Free listing involves informants (farmers) naming samples of flowering plants or tubers representing different cultivars, along with all characters (folk descriptors) used for recognition, according to their own order of priority without major researcher intervention. Indicated listing requires informants to provide the name and characters used for recognition of plants or tubers randomly pointed out by the fieldworker. These exercises involved independent sets of family-owned cultivar samples, except for indicated listing of tuber samples.

At flowering stage, individual informants (farmers) were asked to free list samples (flowering plants representing different native cultivars) growing on their own respective mixed cultivar plots (chagru fields). First, informants were asked to identify and name (free list) any sample without exposing tubers. Second, for each sample listed, farmers were asked how they were able to identify it. All characters or farmer descriptors used for each individual sample were recorded. Third, each sample (plant) was labeled and at harvest time the farmer and fieldworker returned to the specific field to check the identity of each previously labeled sample while exposing the tubers. The match between initial identification at flowering stage and verification at harvest was recorded, either as correct or incorrect. Free and indicated listing exercises at flowering stage were conducted between January and March 2004 and 2005 respectively while verification of labeled plants through the exposure of tubers was conducted between May and June 2004 and 2005 respectively. A total of 101 informants free listed 879 samples, an average of 8.7 samples per farmer. Aditionally, separate indicated listing exercises at flowering stage were done with samples (flowering plants) randomly selected by the field workers. A total of 75 informants were shown 370 indicated samples, an average of 4.9 samples per farmer. The informants identified 297 samples by name using their own set of folk descriptors, an average of 4.0 samples per farmer. Again, for each sample the initial identity (local name) and farmer descriptors were recorded while the identity was verified against tuber samples at harvest.

Additional separate free and indicated listing exercises using tuber samples of mixed cultivars were done after harvest (May and August 2004 and 2005 respectively). Informants free listed (identified and named) samples (tubers representing different native cultivars) from family-owned stocks based on tuber characters only. Farmers were asked how, or by which tuber characteristics, they were able to identify and name each sample. All the names and tuber descriptors used by the different informants for each of the samples were registered. A total of 160 informants free listed and characterized 1351 samples, an average of 8.4 samples per farmer. Additionally a separate indicated listing exercise, using a fixed locally collected sample of 15 native cultivars consisting of five tubers per cultivar, was applied. A total of 160 informants listed and characterized 1766 indicated samples, an average of 11.0 samples per farmer.

3.2.3 Nomenclature

Nomenclature was researched applying: a. nomenclature surveys with regional fixed samples (tuber samples of 30 distinct native cultivars; May and August 2004 and 2005 respectively), b. basic ethnolinguistic analysis of regional names, c. participant observation. Informants (n=193)

CIRAD-FLHOR, DARwin for windows version 4.0, Équipe de Mathématiques et Informatique Appliqées, 34398 Montpellier, Cedex 5, France, 2003.

were shown a regional fixed sample of 30 cultivar (minimum of five tubers per sample) and individual farmers were asked to name the samples they knew. All names reported were registered. Furthermore, a total of 1267 names corresponding to the native cultivar collections of 15 informants (farmers) from all eight communities were registered for basic ethnolinguistic analysis considering language, structure, and meaning. Duplicate names were considered as a single unit, leaving a total of 751 unique names for basic ethnolinguistic analysis. Additionally the practice of cultivar naming was observed during inventories, seed fairs, harvests, and conversations with farmers. During multiple instances general, specific, and directed questions were posed to farmers in order to obtain a better understanding of the logic of cultivar naming practices.

3.3 Results

3.3.1 Folk taxonomy

Folk taxonomical system

Figure 3.2 provides a basic scheme of the predominant folk taxonomical system as commonly recognized and used by Quechua farmers in Huancavelica. Ranks are ordered according to the universal scheme proposed by Berlin (1992). At the intermediate level Papa (potato) appears as a taxon that includes cultivated and wild species, cultivar groups, and specific cultivars. The same rank is shared with other taxa and includes general terms for other wild and cultivated plant complexes such as olluco (*Ullucus* spp.), mashua (*Tropaeolum* spp.), quinoa (*Chenopodium* spp.), and others. At the level of life forms, a more inclusive and higher rank, Papa (potato) is considered to belong to the taxon of Yura (herbaceous plants).

At the more exclusive level of folk generics, Quechua farmers commonly and widely recognize three well defined taxa. First, the folk taxon of Papa Tarpuy, which includes all cultivated potatoes, both its bitter and non-bitter variants, all of which are used for human consumption; second, the folk taxon of Arag Papa, consisting of a particular group of potatoes that grows in the wild, yet is collected for consumption; and third, the folk taxon *Atog Papa*, which includes all wild relatives and is not consumed. These folk generic taxa were recognized by 54 of 68 families (79.4%) having participated in the ethnobotanical grouping exercises.

The taxon of Papa Tarpuy includes the cultivated species as commonly recognized by formal taxonomy of the cultivated potato and encountred in Huancavelica: Solanum tuberosum subsp. tuberosum, S. tuberosum subsp. andigena, S. goniocalyx, S. stenotomum, S. chaucha, S. juzepczukii, and S. curtilobum. All potatoes belonging to the taxon of Papa Tarpuy are domesticated and human-managed, and can normally not be found in the wild. An exception is leftover tubers that sometimes survive in the field and are classified as Kipa Papa or Wacha by farmers. The taxon is characterized by the fact that it entirely consists of domesticated or cultivated potatoes. Use aspects implied by relative bitterness and consequent end use for either fresh consumption or freeze-drying weren't important differentiating criteria at the folk generic level.

The folk taxon Araq Papa¹⁴ consists of wild potatoes that are commonly collected and consumed by farmers. According to formal taxonomy these potatoes belong to the "cultivated" species Solanum tuberosum subsp. andigena (Ochoa, 2001, p.446). It is common to find Araq Papa as a weed in areas where maize is produced. The plant's root system typically has long stolons and thick tuber skin. The folk taxon is specifically characterized by its weediness or wild

Araq Papa as a folk taxonomic entity is known throughout the Andes by different vernacular names, including Papa Gentil (central Peru), Papa Curao (Junin, Peru), Chayka Papa (Yauyos, Peru), Tipono (Venezuela), and Lelekkoya (Bolivia). See annex III.

Kingdom Life-form YURA MAYKI SACHA KORA Herbaceous Tree Shrub Herb plant Intermediate PAPA OLLUCO MASHUA QUINOA Potato ARAQ PAPA PAPA ATOQ PAPA Generic **TARPUY** Semi-wild Cultivated Wild Consumed Not consumed Consumed Kipa Papa Escape Specific Pasña, Suytu, Wayru Ipillu, Ñata, Llumchuy Wagachi, Manwa, Rosas, Siri, Qanchillu, etc Varietal Atoqpa Siri Yana Lastash Yuraq Lastash Atogpa Araq Peruanita Kumpus Yuraq Pasña Muru Wayru Ajo Suytu Alqay Ipillu Puka Pasña Amaru Suvtu Yuraq Wayru Yana Ipillu Yuraq Ipillu Cheqche Pasña Yana Suytu Puka Wayru Ftc Etc.

Figure 3.2: Basic folk taxonomic scheme of the potato in Huancavelica

Source: grouping exercices (n=68)

state while at the same time being a significant source of food for collectors. Only on rare occasions is *Araq Papa* purposely planted or grown by farmers.

The folk taxon of *Atoq Papa*, literally meaning "fox potato", consists of wild potatoes that are not consumed by farmers. They may be used in traditional medicine but are not part of the food system. *Atoq Papa* is the generic Quechua name farmers commonly give to wild potato species found in Huancavelica, which are *Solanum amayanum*, *S. acaule*, *S. bill-hookeri*, *S. bukasovi*, *S. gracilifrons*, *S. medians*, and *S. huancavelicae* (Fuentealba, 2004; Ochoa, 1999, 2003; Salas, pers. comm.; Spooner *et al.*, 1999). The Quechua term *Atoq Papa*, or *Papa del Zorro* in Spanish, is commonly applied throughout the Peruvian Andes and relatively well registered in literature compared to other vernacular names (appendices II and III).

Informants generally recognized only one additional specific rank below the generic ranks of *Araq Papa* and *Atoq Papa*. Within *Araq Papa*, farmers recognized what they considered to be varieties, particularly in communities where farmers had access to maize-producing zones and consequently were familiar with *Araq Papa*. Names were specific to each community and only few informants were able to list 2 to 4 cases, e.g. *Yana Lastash* (black tubers), *Yuraq Lastash* (white tubers), and *Araq Peruanita* (yellow white tubers) in the case of the Allato community (fig. 3.2). Within *Atoq Papa* farmers also recognized few variants. This may be partially related to the fact that most wild potato species as recognized by formal taxonomy are endemic with limited distribution within Huancavelica. Also because regional morphological variability within the

more widely distributed wild species Solanum acaule and Solanum bukasovii is limited. Informants generally were able to list only 2 to 3 cases, e.g. Atoqpa Siri and Atoqpa Kumpus in the case of the Villa Hermosa community (fig. 3.2).

Genetic and morphological diversity within Papa Tarpuy is exceptionally high and consequently the numbers of folk taxa and the diversity of vernacular names at the more specific levels - the folk specific and folk varietal ranks - were abundant. The folk specific rank contains multiple cultivar groups that are to a large extent named in accordance with their tuber shape. Table 3.5 provides a list with some exemplary common folk specific taxa (cultivar groups) and their respective folk varietal taxa (specific cultivars) as commonly recognized by farmers from Huancavelica. Depending on the specific family and community, a farmer may recognize 5 to 30 folk specific taxa (cultivar groups). Although many cultivars belong to a farmer recognized cultivar group, this is not necessarily always the case. The designation of a cultivar to a cultivar group varies among farmer families. The most numerous taxa within the folk taxonomical system are found at the level of the varietal rank. Folk varietal taxa are as numerous as the total amount of specific cultivars recognized by farmers; this may well be over 100 for some conservationist families. Figure 3.3 provides examples of 6 common folk specific taxa (cultivar groups) according to their typical tuber morphology while figure 3.4 shows 6 folk varietals (cultivars) belonging to the folk specific taxon *Pasña*.

Table 3.5: Examples of some folk specific and varietal taxa of cultivated potatoes (papa tarpuy)

Folk specifics					Folk varietals	
Cultivar group	Vernacular nomenclature based on tuber morphology				Examples of some typical varietal taxa (native cultivars)	
	Yes No Dir.		Indir.			
Gaspar	Χ	.,		Х	'Morado Gaspar', 'Muru Gaspar', 'Puka Ñawi Gaspar 'Yana Gaspar', 'Yuraq Gaspar'	
Ipillu Llumchuy Waqachi	X	Х		Χ	'Allqa Ipillu', 'Qillu Ipillu', 'Yuraq Ipillu' 'Azul Llumchuy Waqachi', 'Morado Llumchuy Waqachi', 'Muru Llumchuy Waqachi'	
Manwa		Χ			'Yana Manwa', 'Yuraq Manwa'	
Masa Wagachi	Χ			Χ	'Guinda Masa Wagachi', 'Puka Masa Wagachi'	
Ñata	Χ		Χ		'Azul Ñata', 'Ugi Ñata', 'Yana Ñata'	
Pasña	Χ			Х	'Azul Ñawi Pasña,' Chiqchi Pasña', 'Pillpintu Pasña', 'Puka Pasña', 'Qillu Pasña', 'Uqi Pasña', 'Yana Pasña'	
Ritipa Sisan	Χ			Χ	'Ugi Ritipa Sisan', 'Yana Ritipa Sisan'	
Rosas	Χ			Χ	'Muru Rosas', 'Puka Rosas', 'Qillu Rosas'	
Siri		Χ			'Kumpus Siri', 'Yana Siri', 'Yuraq Siri'	
Suytu	Χ		Χ		'Acero Suytu,' 'Ajo Suytu,' 'Amaru Suytu,' 'Qala Suytu,' 'Qillu Suytu,' 'Suytu Alianza,' 'Yana Suytu'	
Tumbay		Χ			'Qillu Tumbay', 'Urqu Tumbay', 'Yuraq Tumbay', 'Puka Ñawi Tumbay', 'Qatun Tumbay'	
Wayru		Х			'China Wayru', 'Muru Wayru', 'Pichi Wayru', 'Puka Wayru', 'Qillu Wayru', 'Yana Wayru'	

Figure 3.3: Six common folk specific taxa from Huancavelica

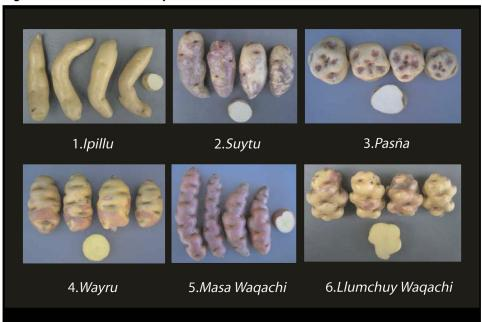
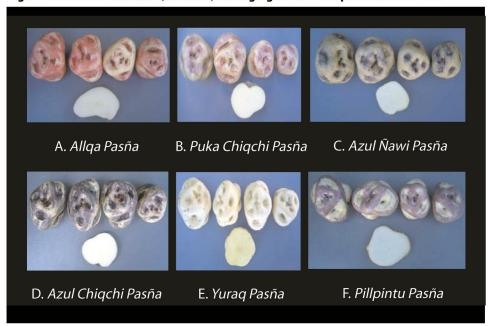


Figure 3.4: Six folk varietals (cultivars) belonging to the folk specific taxon Pasña



Folk specific and varietal taxa versus formal classification

A similarity analysis with 165 accessions belonging to 9 commonly recognized folk specific taxa (cultivar groups) and 2 folk varietal taxa (cultivars) was used to determine links between folk taxonomic classification and morphological characterization. Analysis of the similarity tree (dendrogram) focused on the level of coherent grouping of the accessions according to the folk taxa to which they belong (fig. 3.5). Two types of clusters were recognized in order to determine the coherence of grouping: single predominant clusters and subclusters. The first was used for a strict analysis that considers only accessions belonging to a single predominant cluster¹⁵ per folk taxonomic entity. The second considers accessions belonging to the single predominant cluster and clear subclusters¹⁶ per folk taxonomic entity. Figure 3.6 expresses the levels of coherent grouping per folk taxonomic entity as a percentage of the accessions belonging to a single predominant cluster or predominant and subclusters. Clustering by morphological similarities within a single predominant cluster is limited for all folk taxonomic entities with exception of the folk varietal taxa Peruanita and Sirina at 87.5% and 73.3% respecticely. Accessions belonging to folk specific taxa (cultivar groups) clustered at low levels of coherence, varying between a mimimum of 18.2% (Gaspar) and maximum of 62.5% (Nata), for single predominant clusters. Thus overall morphological similarity within folk specific taxa, based on complete stable descriptor data, is limited.

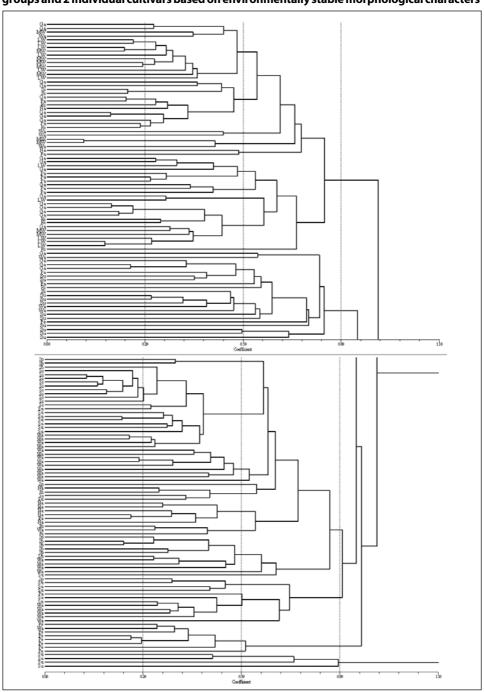
Several subclusters dominated by accessions from folk specific taxa can be observed in the dendrogram (fig. 3.5). These range from 5 subclusters for Gaspar and Suytu (maximum) to 1 subcluster for Nata (minimum). The level of coherent grouping generally increases when all subclusters dominated by accessions from a single folk taxonomic entity are accounted for (fig. 3.6). This indicates that most folk-specific taxa are made up of small subpopulations that are morphologically distinct, yet share certain key characteristics that farmers use to distinguish them as belonging to a group. An additional similarity analysis with the same folk taxonomic entities using only tuber descriptors did not show higher levels of coherence when compared against the use of all stable morphological descriptors.

A dissimilarity analysis with microsatellite (SSR) data for 190 accessions belonging to the same 9 folk specific and 2 folk varietal taxa is shown in figure 3.7. Analysis focused on the level of coherent clustering of the accessions according to the folk taxa to which they belong. Figure 3.8 expresses the levels of coherence per folk taxonomic entity as a percentage of the accessions belonging to a single predominant cluster or predominant cluster and clear subclusters. These two types of analysis only resulted in different levels of coherence for the folk specific taxa Gaspar, Suytu, and Wayru. While each of these 3 cultivar groups had one predominant cluster, the Suytu group had 3 subclusters, the Gaspar group 2 subclusters, and the Wayru group 1 subcluster (fig. 3.8).

¹⁵ Single predominant cluster = cluster with the highest (absolute) number of accessions of a specific folk taxonomic entity belonging to it and at the same time dominated by accessions of this entity (>50%).

¹⁶ Clear subclusters = secondary clusters with most of its pertaining accessions (>50%) belonging to the folk taxonomic entity concerned.

Figure 3.5: UPGMA dendrogram (DIST coefficient) for 165 accessions belonging to 9 cultivar groups and 2 individual cultivars based on environmentally stable morphological characters



^{*} Ga=Gaspar, lp=Ipillu, LW=Llumchuy Waqachi, MW=Masa Waqachi, Na=Nata, Pa=Pasña, Pe=Peruanita, Ri=Ritipa Sisan, Si=Sirina, Su=Suytu, Wa=Wayru

90.0 80.0 73.3 0.9 70.0 62.5 5 Percentage (%) 50.0 30.0 22.2 20.0 10.0 0.0 lpillu (n=9) Llumchuy Masa Ritipa Suytu Waqachi (n=30) Waqachi Sisan (n=15) (n=31)(n=165)

Figure 3.6: Level of coherent clustering of folk specifics and varietals with morphological descriptors

Overall, there is a moderate concordance between accessions recognized by folk taxonomy and microsatellite (SSR) markers. Over half (55.8%) of the total population (n=190) analyzed groups coherently when considering single predominant clusters, while over two-thirds (69.5%) of the total population groups coherently when considering both predominant and subclusters. In general, the consistency of clustering of accessions belonging to folk taxonomic entities in a single predominant cluster with SSR markers was higher compared to the same analysis based on morphological descriptor data. The folk varietal taxa *Peruanita* and *Sirina* clustered relatively well with 100% and 76.5% respectively (fig. 3.7 and 3.8).

Folk specific and varietal taxa ■ Only predominant clusters □ Predominant & sub-clusters

(n=9)

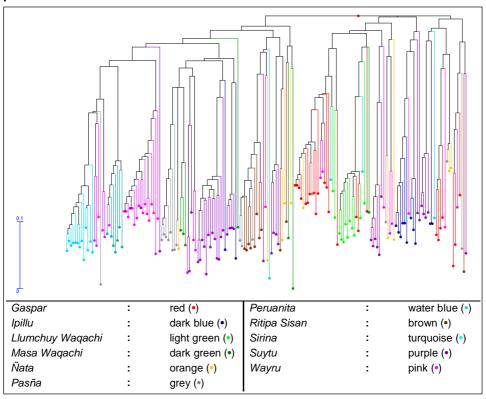
(n=11)

(n=10)

Folk specific taxa also group, but with considerable exceptions. At a level of coherence higher than 50% for single predominant clusters this applies to 4 out of 9 folk specific taxa: Gaspar, Ipillu, Llumchuy Waqachi and Ritipa Sisan. In addition it applies to Suytu and Wayru when considering both predominant and subclusters. Accessions belonging to the folk specific taxa Masa Wagachi, Ñata, and Pasña show very limited levels of coherent clustering. A proportion equal to or higher than 50% of the total number of accessions belonging to each of these 3 cultivar groups is scattered along the dissimilarity tree and consequently genetically dissimilar when compared against the total population (fig. 3.7 and 3.8). The concordance between folk taxonomy and genetic relatedness is imperfect and specific for each folk specific taxon studied. The folk specific taxon *Llumchuy Wagachi* consists of a relatively large proportion (83.3%) of genetically similar cultivars, even though, at the folk varietal level, it consists of different entities like Puka Llumchuy Waqachi (red), Rosada Llumchuy Waqachi (pink), and Muru Llumchuy Waqachi (two-colored). Yet, the same does not hold true for the folk specific taxon \tilde{N} ata, which is genetically diverse within the cultivar group. Accessions of this folk specific taxon, however, clustered relatively consistently at 62.5% with morphological descriptors, thus suggesting complementarity of both tools (SSR markers versus morphological descriptors). Accessions

belonging to each of the folk specific taxa do not necessarily coincide neatly with formal taxonomic species classification (fig. 3.9).

Figure 3.7: Unweighted Neighbor Joining (NJ) dissimilarity tree (Jaccard's coefficient) for 190 accessions belonging to 9 cultivar groups and 2 individual cultivars based on 18 SSR primers



^{*} The scale bar (0-0.1) represents the level (percentage) of dissimilarity

Figure 3.8: Level of coherent clustering of folk specifics and varietals with 18 SSR markers

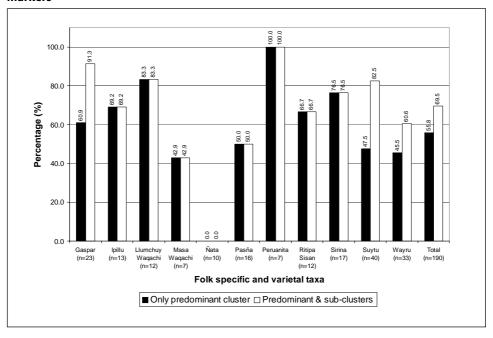
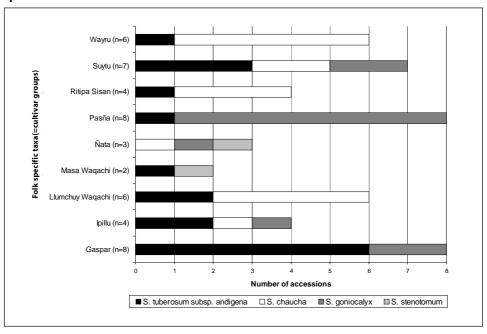


Figure 3.9: A total of 48 accessions from 9 folk specific taxa compared with formal species identification



3.3.2 Folk descriptors

Informants used a total of 22 characters for the identification of cultivars at flowering stage without exposing tubers. Most characters (20) were based on direct observation of plant morphology and development: plant habit, plant size, speed of vegetative development, abundance of foliage, leaf shape, leaf color, leaf pigmentation, abundance of stems, stem thickness (diameter), stem color, stem pigmentation, stem wing color, abundance of flowering, earliness of flowering, distribution of secondary flower color, flower shape, color of the anthers, absence or presence of berries, and earliness (production). Most of these folk descriptors consisted of several character states, many in the Quechua language (table 3.6). Indirect characteristics used by farmers were resistance to frost and diseases (Phytopthora infestans); these were used only for identification when potato fields were actually affected by these pressures. The most frequently used folk descriptors for aboveground plant parts, in order of importance, are flower color, leaf shape, stem thickness (diameter), stem color, plant habit, plant size, leaf color, abundance of flowering, and stem pigmentation. Figure 3.10 shows the frequencies (relative importance) of descriptor use as a percentage of the total number of plants identified and characterized by informants, both for free listing (FL) and indicated listing (IL) exercises. Farmers manage a relatively large repertoire of descriptors for aboveground plant parts. Yet, certain descriptors such as flower shape, color of anthers, abundance of foliage and stems, stem wing shape, absence or presence of berries, and earliness of production were used only rarely by a small group of farmers.

Table 3.6: Sample of Quechua terms used for characterization

Plant parts	alpuntu (berry), papa (tuber), raphi (leaf), sapi (root), killu or sisa (tuber sprout), sungu (tuber flesh), tullu (stem), wayta (flower),
Colors	kulli (purple), puka (red), qamya kulli (violet), qamya puka (pink), qillu (yellow), qumir (green), ugi (brown), yana (black), yurag (white)
Color combinations	allqa (two-colored), chiqchi (pigmented, sparkling), muru (two-colored),
	tullpuyasqa (pigmented), qanrachasqa (spotted)
Stem thickness	raku tullu (thick stem), tullu sapa (thick stem), yanu tullu (thin stem),
	qaqay tullu or qari tullu (strong stem), wañu wañu tullu (weak stem)
Abundance stems	achka tulluyuq (abundant stems), asya tulluyuq (few stems)
Leaf shape	gatun raphi (big leaf), tagsaya raphi or uchuya raphi (small leaf)
Tuber shape	suytu (long), ruyru (round), ñata (compressed), palta (flat)
Eye depth	gasper (deep-eyed), qawalla ñawiyuq (shallow-eyed)
Eye size	uchuya ñawi (small-eyed), ñawi sapa or qatun ñawi (big-eyed)
Others	manchaq (susceptible; e.g. diseases), qala (smooth; e.g. tuber skin), quyu (green
	tuber), sipu (wrinkled; e.g. tuber skin), waytaq anaqta (late flowering)

In addition farmers used a total of 15 morphological descriptors to identify cultivars based on tuber characteristics: general or primary tuber shape, secondary tuber shape, eye-depth, eye-shape, eye-size, abundance of eyes, distribution of eyes, primary tuber skin color, intensity of primary tuber skin color, secondary tuber skin color, distribution of secondary tuber color, primary color of tuber flesh, intensity of primary color of tuber flesh, secondary color of tuber flesh, and distribution of secondary color of tuber flesh. Again, mant of these general folk descriptors contained an inherent group of morphological keys, often expressed in Quechua (table 3.6). Figure 3.11 shows the frequencies (relative importance) of descriptor use as a percentage of the total number of tuber samples described by informants, both for the free listing (FL) and indicated listing (IL) exercises. The most frequently used folk descriptors for tubers, in order of importance, are primary tuber skin color, general tuber shape, eye depth, primary color of tuber flesh, secondary tuber skin color, eye size, and secondary tuber shape. The other folk descriptors are less frequently used and only by a relatively small group of farmers.

100.0 90.0 80.0 70.0 8 60.0 50.0 40 O 30.0 sec noner color Entres Doductor Lead strape idence noneil AUS. I DIES. DET

■ Free Listing (n=101 farmers / 865 plants) ☐ Indicated Listing (n=75 farmers / 284 plants)

Figure 3.10: Frequencies of folk descriptor use for aboveground plant parts (FL1 & IL2)

^{1 =} free listing; 2 = indicated listing

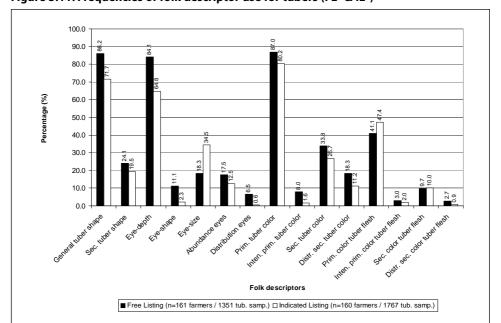


Figure 3.11: Frequencies of folk descriptor use for tubers (FL1 & IL2)

^{1 =} free listing; 2 = indicated listing

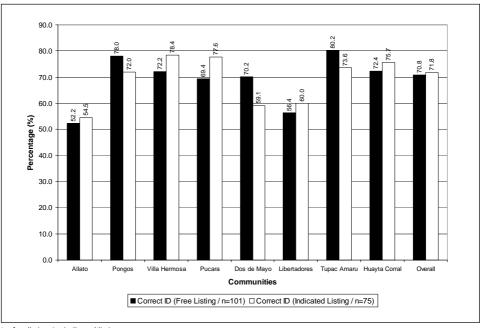
Farmers used a total average repertoire of 8.2 (FL) and 7.0 (IL) different folk descriptors in order to identify cultivars at flowering stage without exposing tubers, and an average of 2.9 (FL) and 3.1 (IL) plant descriptors in order to identify and name a single cultivar. The repertoires of different plant descriptors used varied between communities. Farmers from the community of Allato used a total average of 2.6 (FL+IL) different plant descriptors (minimum registered) while farmers from Tupac Amaru used a total average of 9.7 (FL+IL) different descriptors (maximum registered). Such differences also existed for the average number of folk descriptors used per individual plant sample. Farmers from Allato used an average of 1.4 folk descriptors (FL+IL) to identify and name each sample (minimum registered), while farmers from Tupac Amaru used an average of 3.8 folk descriptors (FL+IL) per sample (maximum registered).

Farmers used an average total repertoire of 9.1 (FL) and 9.4 (IL) different tuber descriptors. On average, informants used 4.2 (FL) and 3.5 (IL) folk descriptors per tuber sample (cultivar). Small differences existed between communities with a minimum average repertoire of 8.3 (FL+IL) different tuber descriptors being used in the community of Pucara and a maximum average repertoire of 12.2 (FL+IL) different tuber descriptors in Dos de Mayo.Farmers from the community of Pongos used an average of 3.2 (FL+IL) descriptors per tuber sample (minimum registered) while farmers in Dos de Mayo used an average of 5.0 (FL+IL) descriptors per tuber sample (maximum registered).

Generally, farmers were well able to identify specific cultivars through the use of aboveground plant parts only (without exposure of tubers). An overall average of 70.8% of the 865 plant samples used for free listing and 71.8% of the 284 samples used for indicated listing were identified correctly (fig. 3.12). Against expectations, correct identifications obtained with the indicated listing method were slightly higher in comparison with free listing. Notable differences exist between communities. Communities where farmers used a larger repertoire of different plant descriptors and a higher average number of folk descriptors per plant also obtained higher levels of correct cultivar identification.

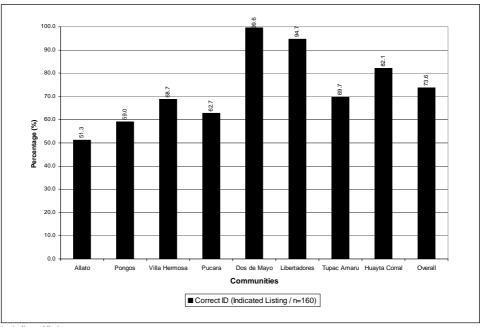
Farmers (n=160) also recognized most cultivars belonging to the fixed sample of 15 local cultivars (5 tubers per cultivar) used for the indicated listing method (fig. 3.13). A total average of 73.6% was recognized, yet considerable differences existed between communities. Communities where farmers used a larger repertoire of different tuber descriptors and higher average number of folk descriptors per tuber sample also obtained higher levels of recognition. No big differences for correct cultivar identification, either from plant or tuber samples, were found for gender or age. This suggests that basic descriptor knowledge is obtained at a young age and equally shared between men and women.

Figure 3.12: Percentage (%) of correct cultivar identifications by exposure to above ground plant parts only (FL1 & IL2)



^{1 =} free listing; 2 = indicated listing

Figure 3.13: Percentage (%) of correct cultivar identification by exposure to tubers (IL1)



^{1 =} indicated listing

3.3.3 Nomenclature

Consistency of cultivar naming practices

The 30 fixed native cultivar samples used for the regional nomenclature survey (n=193) resulted in the registration of 345 different names applied to the total sample. This is an average of 11.5 names (synonyms) per cultivar sample, a figure that, at first sight, pleads against the consistency of coherent naming practices. Figure 3.14 shows the total number of different vernacular names assigned to each native cultivar sample. There is considerable variability between samples, ranging from a minimum of three names for sample M31 to a maximum of 25 names for sample M60. Cultivar samples with few names such as M31 or M41 were recognized and named by a comparatively high number of informants. On the other hand, samples that received many names such as M60 or M52 were recognized and named by few informants, indicating that fewer farmers were familiar with these cultivars.

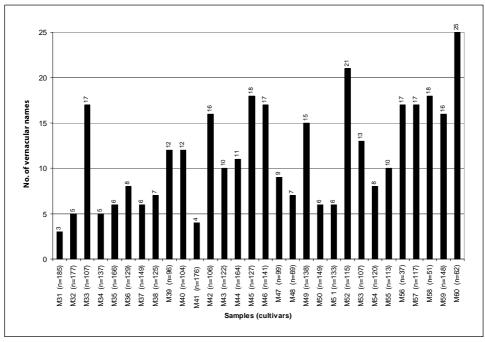


Figure 3.14: Total number of different vernacular names assigned to each cultivar sample

Figure 3.15 shows the relative importance of the predominant name assigned to each cultivar sample. It shows that, in general, samples with few names assigned by a high number of informants also tend to have a high regional predominance of a single name. By contrast, samples that received many names assigned by a limited number of informants tend to have low regional predominance of a single name. However, there are exceptions such as sample M55; it received 10 different names assigned by 113 farmers, but was regionally known by 70.8% of the informants as *Qanchillu*. Another contrasting exception is sample M37; it received only 6 names assigned by 149 farmers, yet its predominant name *Trajin Waqachi* was accounted for by only 46.3% of the informants. In general, cosmopolitan commercial and well-known cultivars receive consistent, regionally recognized names while scarce cultivars generally receive different names within and among communities.

Figure 3.15: Relative importance of the predominant name assigned to each cultivar sample

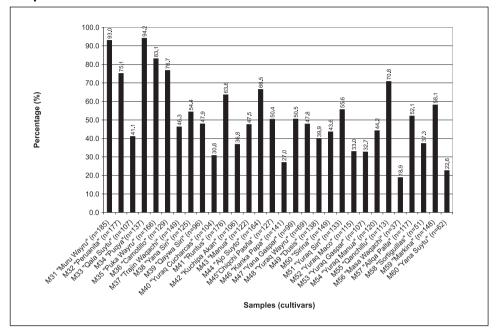


Figure 3.16 shows the relative importance of the total number of names assigned to each sample (cultivar) as a percentage of the total number of respondents having named each sample. Each color represents a different name, while the length of each color band indicates the relative importance or predominance of the name. Commercial native-floury cultivars are generally regionally well-known by a single predominant name; these include *Muru Wayru* (M31) and *Puka Wayru* (M35). Also common non-commercial native-floury cultivars such as *Puqya* (M34) are known by a single predominant name in all communities. Figure 3.16 shows that certain cultivar samples have a clear, single, predominant, regional name, while others samples such as M38, M43, M50, M51, and M54 have two predominant names. The former is mainly related to differences of cultivar naming between communities. Differences may be extremely small, such as in the case of sample M43, which is simply called *Manwa* in the communities of Allato (100%) and Dos de Mayo (91.3%), *Yana Manwa* in Villa Hermosa (95.2%) and Pucara (78.6), and *Yana Panwa* in Tupac Amaru (71.4%). Names can also be quite different, such as in the case of the well-known cultivar sample M32; it is known in most communitiess as *Peruanita* (63.6 - 100%) and only in the community of Allato predominantly as *Limeña* (92.6%).

Some cultivars are consistently named in some communities while inconsistently named in others. This is the case for sample M46, which received the predominant name *Kanka Papa* in Dos de Mayo (72.7%) and *Yuraq Ipillu* in Villa Hermosa (59.1%), while receiving 10 inconsistent names in the community of Huayta Corral. The differences probably depend on the relative abundance of a specific cultivar within a particular community. Regionally scarce cultivars such as represented by sample M60 receive many names, few of which were consistently applied within communities. The use of homonyms is common for similar morphotypes (folk varietal taxa) belonging to the same cultivar group (folk specific taxon).

M60 (n=62) M59 (n=148) M58 (n=51) M57 (n=117) M56 (n=37) M55 (n=113) M54 (n=120) M53 (n=107) M52 (n=115) M51 (n=133) M50 (n=149) **@** M49 (n=138) M48 (n=69) M47 (n=99) M46 (n=141) M45 (n=127) M44 (n=164) M43 (n=122) M42 (n=106) M41 (n=176) M40 (n=104) M39 (n=96) M38 (n=125) M37 (n=149) M36 (n=129) M35 (n=166) M34 (n=137) M33 (n=107) M32 (n=177) M31 (n=185)

Figure 3.16: The relative regional importance of the total number of names assigned to each sample

Ethnolinguistic structure of cultivar names

A basic and quantitative linguistic analysis of language, structure, and meaning was conducted for non-duplicate names (n=751) registered in Huancavelica. Most farmers, especially male inhabitants, are bilingual (Quechua and Spanish) and this is reflected in the languages inherent to potato nomenclature. A total of 53.9% of names analyzed were pure Quechua, 27.3% a mix of Quechua and Spanish, 17.7% pure Spanish, 0.7% a mix of Aymara and Spanish, 0.3% a mix of Quechua and Aymara, and only 0.1% pure Aymara. The scarce use of Aymara words is associated with cultivars that have their origin in Southern Peru or Bolivia and have maintained their cosmopolitan names. An example is the cultivar group *Imilla*, meaning "girl" in the Aymara language.

The basic structure of most cultivar names consist of two-worded names (68.3%) followed by three-worded names (16.8%). Single-worded cultivar names represented 14.2% of the total sample analyzed, while four-worded names are rare (0.7%). As noted early on by Hawkes (1947) and La Barre (1947), a considerable proportion of cultivar names consist of a noun and one or two qualifying adjectives. This is most obvious in names of cultivars from Huancavelica such as *Puka Pasña* (red girl), *Muru Wayru* (two-colored *Wayru*), *Chiqchi Runtu* (sparkling egg), or *Qillu Qala Maqta* (yellow naked youngster). The noun is generally the word that refers to the folk specific taxon (cultivar group), while the qualifying adjective(s) specifies the folk varietal taxon (specific cultivar). In the case of the abundant metaphorical references to animal body parts, such as *Wakapa Qallun* (cow's tongue), *Wachwapa Qallun* (goose's tongue), *Pumapa Makin* (puma's paw), and *Misipa Makin* (cat's paw), it is generally the body parts that represent a folk specific taxon (cultivar group), e.g. *qallun* (tongue) or *makin* (paw), and the animal species, e.g. *wakapa* (cow's), *wachwapa* (goose's), *pumapa* (puma's) or *misipa* (cat's), that constitute the qualifying adjective.

Other cases of cultivar nomenclature require a minimal level of knowledge of the total population structure in order to be able to define the noun(s) and qualifying adjective(s). Participant observation and discussion with farmers helped to clarify many of the difficult cases, such as two-worded metaphorical names for a folk specific taxon. These are an exception to the general rule that the noun is single-worded and include common cultivar groups as Llumchuy Waqachi (make daughter-in-law cry) and Ritipa Sisan (snow glint). In these cases the folk varietal taxa (specific cultivars) often consist of three-worded names, e.g. Yana Llumchuy Waqachi (black make daughter-in-law cry) or Ugi Ritipa Sisan (brown snow glint). Insights such as these were used for a detailed analysis of cultivar names, considering the word(s) that compose primary names (folk specifics and often nouns) and secondary names (adjectives).

Of all 751 primary names (nouns) analyzed, 74.6% had a specific known meaning while 25.4% did not have a specific known meaning. Names without a specific known meaning mostly included well-known cultivar group names such as Siri, Waña¹⁷, Manwa, or Wayru. The actual meanings of these names have become lost or, in any case, are not remembered by farmers in Huancavelica. Primary names with a specific known meaning (n=560) are extremely diverse and subdivided into those names with a direct (non-metaphorical) meaning and those with an indirect (metaphorical) meaning. Indirect or metaphorical meanings of primary cultivar names are most common, representing 68.4% of all names with a specific known meaning. About a third, or 31.6%, of primary cultivar names with a specific known meaning actually had a direct or non-metaphorical meaning. Table 3.7 shows the basic categories that define the meaning of primary cultivar names with a direct (non-metaphorical) specific known meaning. Direct references to tuber shape and supposed origin compose the most important direct naming categories.

Table 3.7: Categories of primary cultivar names with direct (non-metaphorical) known meanings (n=177)

Relat		Category	Con	nponents	Exemplary / illustrative name(s)		
Rank	%		No.	Sample types			
1 2 3 4 5	51.7 31.7 8.8 2.9 2.4 2.4	Tuber shape Origin Tuber parts Plant parts Tuber color Tub. color comb.	5 3 3 2 3	long, deep-eyed, flat, compressed nationality, region or place eyes, flesh, sprouts flower, stem yellow, black, orange two-colored	'Puka Palta' 'Peruanita', 'Tarmeña' 'Azul Sisa' 'Puka Wayta' 'Amarilla', 'Naranjillo' 'Murunki'		

The naming categories for indirect (metaphorical) primary cultivar names with specific known meanings are tuber shape, tuber color (combination), gender, state of being, and others. Reference to tuber shape constitutes the main naming category for indirect (metaphorical) primary cultivar names with a specific known meaning, representing 79.5% of all cases analyzed (table 3.8). The diversity of metaphorical naming subjects for tuber shape is abundant and therefore this category is subdivided into subcategories and components. The category "tuber shape" (n=289) consists of the following subcategories: body parts (24.8%), objects (23.0%), plants and crops (18.4%), persons (14.5%), animals (10.0%), and others (9.3%). Each of these subcategories contains numerous components commonly used for primary cultivar names (nouns), including runtus (testicles), uman (head), ruyru (kidney), gaywa (weaving tool), tugra

¹⁷ Gose (1994, p.126) translates *waña* as "dead" or "dry". Farmers in Huancavelica, however, assign no meaning to the word *waña* and just consider it a name for a cultivar group.

(supplement for chewing coca leafs), *rumi* (stone), *uchu* (pepper), *rosas* (roses), *maqta* (male youngster), *ñusta* (female youngster), *chaywa* (fish), *sirina* (mermaid), and *llumchuy waqachi*¹⁸ (make daughter-in-law cry) among others.

Table 3.8: Categories of primary cultivar names with indirect (metaphorical) known meanings (n=383)

Relativ		Category	Subc	ategory	Components		
Rank	%		No.	Sample types	No.	Sample types	
1	79.5	Tuber shape	>6	body parts animals plants & crops persons objects others	>22 >13 >15 7 >28 >5	testicles, paw, tongue, etc. bull, cricket, snake, etc. rose, sweet potato, etc. girl, youngster, widow, etc. skirt, dress, tool, egg, etc. mermaid, etc.	
3 4 5 2	4.9 1.9 0.5 13.2	Tub. color (comb.) Gender State of being Others			>8 2 2 >10	flag, rainbow, etc. male, female bursting, pregnant floury, roasted, etc.	

A total of 630 cultivar names or 83.9% of the total sample were used for analysis of secondary cultivars names (qualifying adjectives; indicators for folk varietal taxa). Single-worded names and two-worded names representing a primary name were excluded. A majority of 94.4% (n=620) of the cultivar names considered had a specific known meaning. In turn, 71.5% of the subsample with a specific known meaning consisted of direct or non-metaphorical names (n=443). In contract to primary names, only 28.5% of the secondary cultivar names were indirect or metaphorical (n=177).

Table 3.9 shows the basic categories that define the meaning of secondary cultivar names with a direct (non-metaphorical) specific known meaning. Direct references to tuber color and tuber color combinations compose the most important direct naming categories for secondary cultivar names, representing 82.5% of the subsample analyzed. The naming categories for indirect (metaphorical) secondary cultivar names with specific known meanings are diverse (table 3.10). Animals constituted the most important category with abundant components referring to specific animal species that constitute secondary cultivar names. Most of these are linked to primary names referring to body parts.

¹⁸ This name refers to a cultivar group with very deep-eyed tubers that were apparently used in the past to test the ability of the daughters-in-law. The test consisted in peeling the potatoes, an impossible job that would make the daughter-in-law cry.

Table 3.9: Categories of secondary cultivar names with direct (non-metaphorical) known meanings (n=443)

Relativ	_	Category	C	Components	Exemplary names
Rank	%		No.	Sample types	
1	69.5	Tuber color	11	purple, white, black, brown, pink	'Yurag Pasña'
2	13.0	Tub. color comb.	2	two-colored (<i>muru</i> , <i>allga</i>)	'Muru Wayru'
3	6.7	Tuber shape	4	long, round, flat, compressed	'Tumbay Ĺarga'
4	5.9	Potato (name)	1	potato (<i>papa</i>)	'Pasña Papa'
5	2.5	Tuber size	2	small (<i>pichi</i>), big (<i>gatun</i>)	'Pichi Runtu'
6	2.1	Origin	2	nationality, region or place	'Manwa Peruana'
7	0.3	Commonness	1	common	'Maco Común'

Table 3.10: Categories of secondary cultivar names with indirect (metaphorical) known meanings (n=177)

Relative Importance		Category	C	Components	Exemplary names
Rank	%		No.	Sample types	
1 3 4 5 6 7 8 9	27.2 15.4 15.0 6.6 5.7 4.8 2.2 1.7 21.4	Animals Tuber eyes Tub. color comb. Tuber skin Gender TS Plant & crops Tuber flesh TS Object Other	>19 7 >7 1 2 >5 4 2 >14	puma, eagle, lama, pig, donkey big-eyed, blood-eyed, blue-eyed decorated, rainbow, football team smooth or naked (<i>qala</i>) male (<i>urqu</i>), female (<i>china</i>) cucumber, oca, sweet potato hart, black-hart, purple-hart tools (<i>qaywa</i>) roasted, salted, floury, old lady's	'Ankapa Sillun' 'Yawar Ñawi Pasña' 'Killi Wara' 'Qala Wawa' 'Urqu Tumbay' 'Pepino Suytu' 'Yana Sunqu Dusis' 'Qaywa Siri' 'Payapa Ankun'

3.4 Discussion and conclusions

Potato folk taxonomy in Huancavelica, Peru, recognized at least five ranks: life-form (Yura), intermediate (Papa), generic (Araq Papa, Papa Tarpuy, Atoq Papa), specific (cultivar groups), and varietal (cultivars). Taxa within the folk generic taxon Papa Tarpuy (cultivated potato), at the folk specific and varietal rank, are particularly abundant. This is characteristic for domesticated and cultivated plants when compared to wild flora, which is generally reported to have most folk taxa at the generic rank (Berlin, 1992). The folk generic taxa Araq Papa (semi-wild/consumed) and Atoq Papa (wild/not consumed) do lack folk specific taxa and only have a limited number of folk varietal taxa that are recognized by relatively few farmers. The main differentiating factor between the three folk generic taxa is based on a combination of relative state of wildness and aptitude for consumption.

In contrast to other reports on Andean potato folk taxonomy (Brush, 1980, 2004; Zimmerer, 1996), use criteria and agroecology did not constitute main differentiating factors. Use and agroecology constitute different systems of categorization for specific purposes that, in the case of Huancavelica, cannot necessarily be accommodated under the umbrella of folk taxonomy. Yet, farmers from the research communities do differentiate well between categorization for the purpose of taxonomic relatedness (communication) and for the purpose of utilization (use

categories) or environmental fit (cultivation zones). The folk taxonomical system is used for regional and trans-generational communication. Classifications based on use or agroecology serve a different purpose.

Although native-bitter folk specifics (cultivar groups such as Siri, Waña, and Qanchillu) were considered to be more closely related among each other when compared with their numerous non-bitter (native-floury) equivalents, bitterness did not offer a sufficient base for informants to consider additional specific ranks or taxa. This is partially related to the fact that native-bitter cultivar groups and specific cultivars are a very small portion of the total diversity classified by farmers as Papa Tarpuy. Farmers certainly recognize groups of potatoes that are used for boiling, freeze-drying, soups, barter, sales, and medicine. For example, farmers in Huancavelica do differentiate between floury ("machga machga"; good for boiling) and watery ("luglu"; good for soups) cultivars for utilitarian purposes. However, these characteristics do not determine the folk taxonomic system perse. Several primary use categories, e.g. boiling, soups, and sales, may apply to a single cultivar making it difficult for farmers to make use-based categorization rigid for the purpose of taxonomical classification and communication. Native-bitter cultivars are not only used for freeze-drying, but also for soups (fresh and freeze-died). Yungay, an improved cultivar commonly used for boiling and frying, has also become a favorite *chuño* cultivar in Huancavelica. Therefore use categories of Andean potatoes are far from absolute and constitute a specific classification system for utilitarian purposes. Similarly, agroecology is a complementary criterion for categorization and is not strictly used for folk taxonomy.

Folk varietal taxa cluster relatively well when using formal morphological descriptors: *Peruanita* (87.5%) and *Sirina* (73.3%). Yet, folk specific taxa do not cluster well with the same set of environmentally stable descriptors when levels of consistency are based upon a single predominant cluster without considering clear subclusters. A folk specific taxon is made up of small subpopulations that are morphologically distinct, yet share certain key characteristics that farmers use to group them. A basic ethnolinguistic analysis showed that folk specific taxa are mainly classified by tuber shape, while folk varietal taxa are additionally differentiated by tuber color and tuber color combinations. Yet, a similarity analysis based on tuber morphology did not show higher levels of coherent clustering when compared with environmentally stable descriptors. This suggests that folk specific taxa have overlapping tuber morphologies and that very particular combinations of characters define a folk taxonomic entity.

The use of highly polymorphic microsatellite markers (SSR) coherently grouped folk varietal taxa: Peruanita (100%) and Sirina (76.5%). Certain folk specific taxa, such as the Llumchuy Waqachi cultivar group, also clustered relatively consistently (83.3%). Yet, while some folk specific taxa show a moderate concordance for molecular relatedness, there are considerable exceptions. Folk specific taxa such as *Pasña* showed intermediate to low levels of coherent clustering (50.0%). while yet others, such as Nata, did not cluster at all (0%) and had individual accessions scattered along the dissimilarity tree. The level of coherent clustering for the whole population was moderate with 55.8% for single predominant clusters and 69.5% for predominant clusters and subclusters. So, the relation between folk specific taxa and genetic relatedness determined by SSR markers is certainly not perfect and the specific level of coherent clustering depends on the particular folk specific taxon considered. This contrasts with findings from Quiros et al. (1990), reporting a general high degree of correspondence between farmer identification (names) and electrophoretic phenotypes. The present study, however, does confirm the finding reported by Quiros et al. (1990) that phenotypes with the same name can be genetically different, possibly leading to a slight underestimation of genetic variability maintained by some farmers. This case is exemplified by the folk varietal taxon (cultivar) Sirina with 23.5% of accessions genetically dissimilar from the single predominant cluster (76.5% of accessions). Zimmerer and Douches (1991) also allude to this when they conclude that major allelic variation is contained within cultivar populations. Indeed, our results confirm that genetic diversity within a folk specific taxon (cultivar group) can be considerable.

Folk varietal taxa (cultivars) belonging to the same farmer-recognized folk specific taxon do not necessarily belong to the same formal taxonomic species. Depending on the folk specific taxon, it may be composed of folk varietals belonging to two or three formal species. This is partially a consequence of morphological similarity as even for trained potato taxonomists and curators it is difficult to separate formal species based on morphology only. Yet, this situation is not assigned to a dynamic open state of the genepool as sustained by Quiros et al. (1992). Andean farmers only very rarely consciously use and manage botanical seed and even though spontaneous hybridization between species and cultivars is common, the resulting progenies are rarely incorporated into farmers' seed stocks. This is particularly true for high-altitude potato cropping systems where rotation practices (grain crops after potato) and climate (frost in June and July) restrict the emergence of new genotypes from botanical seed.

Farmers used a total of 22 folk descriptors for recognizing and naming a cultivar based on plant characteristics and without exposing tubers. In addition farmers used 15 folk descriptors to identify and name cultivars based on tuber characteristics. The total set of descriptors used by farmers is based on 35 morphological characters and 2 resistance traits. Some of the morphological farmer descriptors coincide while other differ from formal descriptors (see Gómez, 2000; Huaman and Gómez, 1994). Frequently used farmer descriptors which are not formal descriptors include leaf shape, stem thickness, plant size, leaf color, and tuber eye size; each of which contains several character states with inherent Quechua terminology.

Contrary to earlier reports (Gade, 1975, p.205; Hawkes, 1947, p.222), farmers were generally well able to recognize and name specific cultivars based on flowering plants and without exposing tubers with overall correct identification rates of 70.8% for free listing and 71.8% for indicated listing at flowering stage. Farmers from the various communities managed different total repertoires and average numbers of descriptors for the identification of a single cultivar sample, indicating that knowledge varies among communities. Communities where farmers used a larger total repertoire and average number of descriptors per sample, both for plants and tubers, also obtained higher ratios of correct identification. This suggests that farmers from particular communities are generally more knowledgeable compared to others. This, in turn, may be a consequence of local tradition or even the relative levels of infraspecific diversity maintained within communities. No differences for correct cultivar identification, either from plant or tuber samples, were found for gender or age. This suggests that basic descriptor knowledge is generally obtained at a young age and equally shared among men and women.

A regional survey with 30 fixed cultivar samples identified and named by 193 informants showed differences in the consistency of naming practices for each of the cultivars. Well-known commercial cultivars and regionally important cultivars were identified consistently with a predominant regional name. Other cultivars were consistently named within communities while receiving different names between communities. Scarce cultivars were named by few informants and showed higher ratios of inconsistency, both within and between communities. So the consistency of naming practices depends to a large extent on the relative commonness or abundance of a particular cultivar. This implies that scarce cultivars of interest for conservation efforts will be difficult to identify via nomenclatural surveys and therefore additional complementary tools are needed. The use of homonyms is common for similar morphotypes (folk varietal taxa) belonging to the same cultivar group (folk specific taxon).

The basic ethnolinguistic analysis of 751 non-duplicate cultivar names unraveled a predominant structure of naming categories applied to direct and metaphorical primary (noun) and secondary (adjective) cultivar names. Two-word and three-word cultivar names were predominant. Primary cultivar names (nouns) generally refer to a folk specific taxon, while the secondary name specifies the folk varietal taxon. Metaphorical primary cultivar names are abundantly used; they represented 68.4% of the entire sample of primary names with a specific known meaning. In general, tuber shape constitutes the principal naming category for direct

and indirect primary cultivar names. A total of 71.5% of the secondary cultivar names with a specific known meaning were direct or non-metaphorical. These secondary cultivar names predominantly provide direct (non-metaphorical) reference to tuber color or color combination. Nevertheless, there are exceptions to these general rules. While many old cultivar names are still maintained, there is evidence to suggest that nomenclature is highly dynamic. Some cultivar names refer to animals, such as cows, pigs, and cats, which were introduced after the arrival of the Spanish conquistadors five centuries ago. References to Peruvian football teams, e.g. *Alianza* (cultivar name is *Suytu Alianza*, old name is *Suytu Amaru*), suggest that new names are continuously invented and incorporated.

The selected conclusions outlined above offer relevant lessons for the communication interface between research and development- (R&D) oriented conservation efforts and farmerdriven in-situ conservation. First, there is a difference of scale between folk and formal taxonomy. While formal taxonomy predominantly focuses on botanical species, folk taxonomy of the cultivated potato concentrates on infraspecific diversity with the highest number of taxa found within the folk specific (cultivar groups) and folk varietal (cultivars) ranks. As shown here, moderate overlap between the two systems exists. Yet, the overlap is far from perfect and different for each folk taxonomical entity. Therefore, formal and folk taxonomy should be treated as complementary and R&D-orientated conservation practices should preferably take both systems into account. Second, farmers' ability to classify their cultivar stocks with folk descriptors should not be underestimated. Farmers manage a sizeable repertoire of folk descriptors, some of which coincide with formal descriptor lists. An effort should be made to incorporate folk descriptors into the future evaluation of infraspecific diversity in order to validate these additional criteria of classification. Third, cultivar nomenclature is based on a consistent set of linguistic categories. Yet, while naming practices between and within communitiess are relatively consistent for common cultivars, they are generally not coherent for rare cultivars of interest for conservation efforts. Therefore nomenclatural surveys and cultivar names cannot be used as a single indicator for diversity, but can help to determine the relative abundance of cultivars and prioritize conservation efforts. More generally, indigenous biosystematics of Andean potatoes, and its inherent subsystems of folk taxonomy, folk descriptors and nomenclature, constitutes an important complex of evolving, context-specific, and dynamic indigenous knowledge that is highly relevant for conservation efforts.

Annual spatial management of potato diversity in Peru's central Andes¹

Stef de Haan¹, Merideth Bonierbale¹, Henry Juárez¹, José Poma² and Elisa Salas¹

¹ International Potato Center (CIP), Avenida La Molina 1895, Lima 12, Peru, s.dehaan@cgiar.org

Key words: potato, genetic diversity, Huancavelica, cropping calendars, field scattering, GxE interaction

Abstract

Farmers in the department of Huancavelica - Peru manage a large repertoire of improved, native-floury and native-bitter potato cultivars belonging to six botanical species. This genetic diversity is annually cultivated in dispersed fields covering several altitude-differentiated agroecologies. Annual spatial management consists of cropping and labor calendars, field scattering practices, and genotype by environmental management. This article investigates these three dimensions of potato management. Complementary methods of research were applied: structured surveys, a participatory "field scattering" sampling and cartography exercise, and a genotype by environmental (GxE) experiment along an altitudinal transect.

The annual distribution of tasks and labor is primarily an adaptation to the rain-fed character and climate extremes of high-altitude agriculture while different footplough based tillage systems allow farmers to efficiently manage scarce labor availability for soil preparation. Native-floury, native-bitter and improved potato cultivars show considerable overlap concerning their altitudinal distribution patterns. The notion that these cultivar categories occupy separate production spaces (so-called "altitudinal belts") is rejected. Farmers annually install numerous scattered potato fields (4.9 ± 2.9) with different cultivar compositions. Field scattering is based on a combined logic which results in patchy distribution patterns of potato genetic diversity across the agricultural landscape. Andean farmers manage high levels of genetic diversity, but not because of fine-grained cultivar adaptations. Most cultivars are versatile. Rather, farmers consciously manage combined tolerance and resistance traits according to perceived level of risks in specific agroecologies.

² Universidad Nacional del Centro del Perú (UNCP), Faculty of Agronomy, Carretera Central Km. 35, El Mantaro, Jauja, Peru

Part of this chapter has been submitted in a different version for publication as congress proceedings: De Haan, S., Bonierbale, M, Juárez, H., Poma, J. and Salas, E. forthcoming. Temporal and spatial dimensions of potato genetic diversity in Huancavelica, central Peru. In: CIP (ed.), Potato Science for the Poor: challenges for the new millennium (working conference to celebrate the International Year of the Potato; Cusco, Peru, 25-28 March 2008), International Potato Center (CIP), Lima.

4.1 Introduction

4.1.1 Agroecosystems

Agrobiodiversity of the potato in its center of origin, when conceptualized at different scales, consists of agroecological, species and genetic diversity. The latter two are comprised of specific genotypes which at the same time represent species and genetic diversity. Yet, agroecology, when perceived as the distribution of genotypes within the agricultural landscape, is typically a consequence of multiple factors. Relatively little is known about the yearly distribution of diverse potato cultivars within agroecosystems and how farmers manage environmental interaction. Andean agroecosystems are both diverse and extreme in the sense that they are the highest in the world, prone to weather extremes such as frost and hail, subject to private and communal decision making, subdivided by fragmentized and relatively small holdings, and interconnected by an overall management regime that provides individual households with access to multiple production zones. It is within this complex spatial and social environment that Andean farmers annually manage high levels of potato genetic diversity. Annual spatial management of the potato is subject to the basic rhythms inherent to cropping and labor calendars, field scattering practices, and farmer management of cultivars, environments and the interaction among them.

4.1.2 Cropping and labor calendars

Potato cropping cycles in the central Andean highlands are predominantly rain-dependent. The basic rhythm of annual events have seemingly changed little when comparing contemporary cropping cycles with those described by Guamán Poma de Ayala (c. 1583-1613). The central and southern Peruvian highlands have two common cropping calendars. The more humid northern and eastern Peruvian Andes and irrigated valley bottoms often have additional calendars. Characterization of cropping and labor calendars allows for better knowledge of labor distribution patterns and peaks, gender divisions and variations through specific management options. The latter typically includes different tillage systems based on the use of the Andean footplough (chakitaklla²) which are commonly applied to potato cropping (Cook, 1918; Gade and Rios, 1972, 1976; Rivero Luque, 1990, 2005). Though traditional footplough-based tillage systems have been interpreted from an adaptation perspective for managing different types of slopes, soils and moisture regimes (Bourliaud et al., 1988), little attention has been given to their role in distributing demand for labor. Andean smallholder agriculture is characterized by the participation of both man and women (Deere and León de Leal, 1985; Weismantel, 1988). Yet, gender based labor divisions for Andean potato cropping systems have been scarcely documented.

4.1.3 Field scattering

Field scattering is common to the Andes and farmers often manage space by planting several dispersed potato fields rather than a single consolidated one. Scattered and fragmentized land holding as extreme as a few rows per family resulting from traditional inheritance rights and ever growing rural population sizes have been reported throughout the southern Peruvian Andes (Alfaro et al., 1997; Bergman and Stroud Kusner, 2000). Although field scattering may reduce the risk of crop failure (Camino, 1992; Goland, 1993; Morlon, 1996a), there is no unequivocal empirical evidence to show that it is actually undertaken with this express purpose (Campbell and Godoy, 1986, p. 326). It has also been suggested that farmers purposefully plant scattered fields because native cultivars are narrowly adapted to tailored niches (Bernbaum, 1999; Soleri and Smith, 1999).

² Chakitaklla= Andean footplough; a tool of pre-Columbian origin developed for turning and breaking the soil and still commonly used throughout the Andes.

Indeed, field scattering may be based on a combined rationale including factors such as differential management of fields for distinct production objectives (consumption, sales, processing), risk management, fragmentized property regimes, or narrow genotype by environmental (GxE) adaptation of native cultivars. From a crop conservationist perspective a better understanding of field scattering may provide insights into the spatial distribution of genetic diversity.

4.1.4 Spatial patterning of species and cultivars

Cultivated potato species are characterized by a globally uneven geospatial distribution pattern (table 4.1). S. tuberosum subsp. tuberosum is the only (sub)species with large cultivated areas outside of South-America. S. tuberosum subsp. andigena, with few exceptions (see Barandalla et al., 2006; Harris and Niha, 1999; Ríos et al., 2007) is mainly cultivated in the Andean region, as are S. curtilobum, S. chaucha, S. juzepczukii, S. stenotomum, S. goniocalyx, S. phureja and S. ajanhuiri. Some of the Peruvian departments have most of the cultivated potato species within their territory; such is the case for Huancavelica where all species except S. ajanhuiri have been reported (CIP, 2006; Ochoa, 2003). Little is known about the spatial patterning of genotypes at a finer scale, particularly how diverse potato cultivars are distributed within the agricultural landscape. Different cultivar categories are generally considered to be separated by altitude with native-floury³, native-bitter⁴ and improved cultivars⁵ reportedly occupying different production spaces. However, it is not clear whether this is true for contemporary potato production spaces in the central Peruvian Andes as socioeconomic change has the potential to redistribute the spatial arrangements of cultivar groups. Zimmerer (1998) observed that native cultivars had largely disappeared from the low-altitude cropping areas of the Paucartambo province in Southern Peru. Indeed, the gradual replacement of native potato populations is likely to have been a common process throughout the Peruvian Andes after the initial successful dissemination of improved cultivars about five decades ago.

A zone model is commonly used to account for the spatial and environmental organization of Andean land use (Zimmerer, 1999). Several ecological classifications for the Andean environment have been proposed (e.g. Holdridge, 1967; Pulgar Vidal, 1996; Tapia, 1996; Tosi, 1960; Troll, 1968). High levels of infraspecific diversity are often considered to be linked to the existence of diverse microhabitats and the tailored local adaptation of cultivars to specific niches (Bernbaum, 1999; Harlan, 1975). A niche is the multidimensional space that is unique and exclusive to a species or cultivar (Brush, 2004). Zimmerer (1998, 1999) has questioned the zone and niche models by drawing attention to a more flexible reality with a high degree of overlap and patchiness between farm spaces, versatile ecological adaptation and coarse-grained distribution patterns of potato allowing for cultivation across heterogeneous environments. The relation between potato cultivar diversity and altitude differentiated cropping environments in the central Peruvian Andes needs clarification. Are native cultivars indeed narrowly adapted to specific agroecological niches or is their spatial distribution the result of a different logic?

³ Native-floury cultivars commonly belong to *S. tuberosum* subsp. andigena, *S. chaucha, S. stenotomum* and *S. goniocalyx*.

⁴ Native-bitter cultivars commonly belong to S. juzepczukii, S. ajanhuiri and S. curtilobum.

⁵ Improved cultivars commonly have *S. tuberosum* subsp. *tuberosum* within their pedigree.

Table 4.1: The general geographic distribution of cultivated potato species

Species ¹	Ploidy	Infrasp. diversity ²	Areal range³	Geographic d Countries ³	istribution Regions ³	Altitude ^a (m)
S. curtilobum	2 <i>n</i> =5 <i>x</i> =60	Low (6)	Medium	PER, BOL	Central Peru to Bolivia	3,800-4,050
S. tuberosum subsp. andigena	2 <i>n</i> =4 <i>x</i> =48	High (2864)	Ample	VEN, COL,ECU, PER, BOL, ARG	Whole Andes	1,950-4,050
S. tuberosum subsp. tuberosum	2 <i>n</i> =4 <i>x</i> =48	Med. (147)	Worldwide	Multiple	Multiple	0-3,600
S. chaucha	2 <i>n</i> =3 <i>x</i> =36	Med. (163)	Medium	PER, BOL	Central Peru to Bolivia	3,300-4,000
S. juzepczukii	2 <i>n</i> =3 <i>x</i> =36	Low (36)	Medium	PER, BOL	Central Peru to Bolivia	3,800-4,000
S. stenotomum	2 <i>n</i> =2 <i>x</i> =24	Med. (267)	Medium	PER, BOL	Central Peru to Bolivia	3,200-4,000
S. goniocalyx	2 <i>n</i> =2 <i>x</i> =24	Low (87)	Medium	PER	Central-Southern Peru	3,100-4,000
S. phureja	2 <i>n</i> =2 <i>x</i> =24	Med. (196)	Medium	COL, ECU, PER	Eastern Andes and inter-Andean valleys	1,800-3,400
S. ajanhuiri	2 <i>n</i> =2 <i>x</i> =24	Low (14)	Limited	PER, BOL	Altiplano Peru and Bolivia	3,800-4,000

¹ = taxonomy based on CIP genebank system; cultivars categories: a. improved (*S. tuberosum* subsp. *tuberosum*), b. native-bitter (*S. juzepczukii*, *S. curtilobum*, *S. ajanhuin*), c. native-floury (*S. tuberosum* subsp. *andigena*, *S. chaucha*, *S. goniocalyx*, *S. stenotomum*, *S. phureja*); ² = numbers between brackets represent the number of accessions held at CIP; ³ = based on Hawkes (1990), Hawkes and Hjerting (1989), Ochoa (1999, 2001); ³ based on Hawkes (1990), Ochoa (2003).

4.1.5 Objectives

The objectives of this article are to investigate three specific components of the annual spatial dimensions of potato diversity in Peru's central Andes. First, the potato cropping and labor calendar(s) with particular emphasis on the role of different footplough-based tillage systems. Second, field scattering practices and their link to the employment of cultivar diversity within potato fields. Third, the relation and interaction between on-farm conservation of infraspecific diversity and the notion of microhabitat adaptation within the Andean cropping environment.

4.2 Materials and methods

This study was conducted in 8 farmer communities following a north-south transect through the department of Huancavelica, Peru (see Chapter 1).

4.2.1 Cropping and labor calendars

A structured surveys was conducted between 2004 and 2005 in order to investigate the potato cropping (n=158 households) and labor calendars (n=137 households). The survey inquired about dates when specific tasks are conducted, time investments, and gender divisions for each of the different footplough-based tillage systems. A team of 3 Quechua speaking fieldworkers was

trained in conducting the survey. Descriptive statistics were used to analyze and interpret the data obtained.

4.2.2 Field scattering

A participatory "field scattering" sampling and cartography exercise was conducted in each of the 8 research communities (2004-2005). All potato fields of a total of 122 households were mapped using a Garmin GPSMAP76S global positioning system. An average of 15 households per community participated in the exercise. A total of 601 potato fields were sampled and key parameters, including cultivar composition, end-uses of field content, area (m²), altitude (m), latitude and longitude registered. Samples of 200 random plants per field were taken during at harvest in order to establish the cultivar composition of each field. The data obtained was interpreted using descriptive statistics, correlation analysis and GIS.

4.2.3. Genotype by environmental management

A genotype by environment (GxE) experiment was conducted following an altitudinal transect in the community of Villa Hermosa. A total of 31 cultivars, consisting of 25 native-floury cultivars, 3 native-bitter cultivars and 3 improved cultivars belonging to S. goniocalyx (5), S. stenotomum (4), S. chaucha (4), S. juzepczukii (1), S. tuberosum subsp. tuberosum (3), S. tubersosum subsp. andigena (13) and S. curtilobum (1), were planted in 4 altitude differentiated environments (F) in on-farm trials covering a total altitude difference of 574 meters (F1= 3,496 m; F2= 3,633 m; F3= 3,729 m; F4= 4,070 m; tables 4.2 and 4.3).

Table 4.2: The four environments along an altitudinal transect

No. field	Farmer field	Sector	Altitude (m)	Coordinates
1	Juan Matamoros Soto	Anco Pico Pampa	3496	18L0515021 / 8587768
2	Antonio Condori Bastides	Qillu Kullu Pampa	3633	18L0513832 / 8588460
3	Juan Ramos Condor	Lirio Cucho	3729	18L0513217 / 8589074
4	Timoteo Ccanto Paytan	Ccochapampa	4070	18L0511573 / 8588514

In each farmer field a completely randomized block design with 3 replicates was installed. Management was homogenous for each of the environments. Soil analyses were conducted and basic climate data measured during the growing season for each of the 4 fields. The effect of environment and genotype by environment interaction (GxE) were analyzed with a two-way AMMI (Additive Main Effects and Multiplicative Interaction; Gauch, 1990, 1992) considering "genotypes" as fixed and "sites" as a random effect. The SAS GLM procedure was used to perform the AMMI analysis using values for potato tuber yield and numbers of tubers obtained per plot across environments.

⁶ SAS Institute Inc., 1999. SAS OnlineDoc®, Version 8.2, cary, NC: SAS Institute Inc.

⁷ The GLM procedure uses the method of least squares to fit general linear models and includes the statistical method of analysis of variance.

Table 4.3: Cultivars included in the genotype by environmental experiment

No.	Name	CIP Number	Cultivar Category	Species *	Seed Source
1	'Chingos'	703317	Native-floury	Stn	CIP
2	'Leona'	704058	Native-floury	Adg	CIP
3	'Qeqorani'	703287	Native-floury	Stn	CIP
4	'China Runtus'	703825	Native-floury	Gon	CIP
5	'Morada Taruna'	703312	Native-floury	Stn	CIP
6	-	700234	Native-floury	Adg	CIP
7	'Maria Bonita'	-	Improved	Hybrid	Farmer
8	'Mariva'	-	Improved	Hybrid	Farmer
9	'Perricholi'	-	Improved	Hybrid	Farmer
10	'Huamantanga'	-	Native-floury	Cĥa	Farmer
11	'Camotillo'	_	Native-floury	Gon	Farmer
12	'Saco Largo'	-	Native-floury	Adg	Farmer
13	'Tarmeña'	-	Native-floury	Adg	Farmer
14	'Qullu Papa'	-	Native-floury	Adq	Farmer
15	'Yana Manwa'	-	Native-bitter	Adg	Farmer
16	'Yana Siri'	-	Native-bitter	Juz	Farmer
17	'Qaywa Siri'	-	Native-bitter	Cur	Farmer
18	'Pugya'	-	Native-floury	Stn	Farmer
19	'Ajo Suytu'	-	Native-floury	Cha	Farmer
20	'Wayru Amarillo'	-	Native-floury	Cha	Farmer
21	'Wayru Rojo'	-	Native-floury	Cha	Farmer
22	'Algay Palta'	-	Native-floury	Adg	Farmer
23	'Trajin Wagachi'	-	Native-floury	Adg	Farmer
24	'Peruanita'	-	Native-floury	Gon	Farmer
25	'Runtus'	-	Native-floury	Gon	Farmer
26	'Ayrampu'	-	Native-floury	Adg	Farmer
27	'Puka Lagarto'	-	Native-floury	Adg	Farmer
28	'Puma Makin'	702395	Native-floury	Adg	CIP
29	'Sullu'	701997	Native-floury	Adg	CIP
30	'Runtus'	708985	Native-floury	Gon	CIP
31	'lpillu'	-	Native-floury	Adg	Farmer

^{*} Adg= S. tuberosum subsp. andigena; Cha= S. chaucha; Cur= S. curtilobum; Gon= S. goniocalyx; Juz= S. juzepczukii; Stn= S. stenotomum

4.3 Results

4.3.1 Labor and cropping calendars

Figure 4.1 shows the basic potato cropping calendars with tasks and time frames as commonly managed by farmers in Huancavelica. The main season (*qatun tarpuy*; literally "big plantings") generally involves numerous potato fields and relatively large areas when compared with the secondary season (*michka*; "small plantings"). Its basic calendar, with planting at the start and harvesting at the end of rainy season, applies to most crop species. The main season (*qatun tarpuy*) involves the cultivation of all potato cultivar categories with high levels of infraspecific diversity while the secondary season (*michka*) generally prioritizes few improved or native-floury cultivars with well-known market demand. The secondary season generally involves a single field per family and one common tillage system (*barbecho*). *Michka* fields are often installed close to the homestead or, in any case, in a well protected area within range of irrigation water. *Michka* plantings are generally small-scale with field sizes ranging between 50 and 350 m²; this is a consequence of limited water availability and high production risks. The secondary season

fulfils an important double purpose. First, it provides fresh produce during a time of relative food scarcity more than six months after the *gatun tarpuy* harvest. Second, it commonly provides a means for obtaining high value income as market prices for potato tend to be relatively high between January and March.

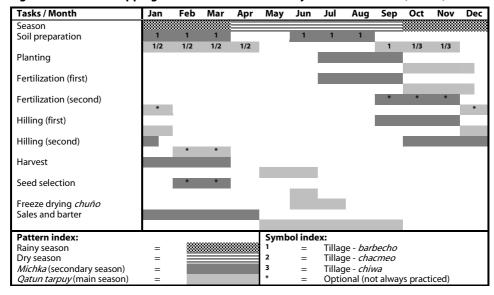


Figure 4.1: Potato cropping calendar for the secondary and main season (n=158)

Table 4.4 provides an overview of four different labor calendars, one for the michka and three for the qatun tarpuy season, each of the later corresponding to a different footplough-based tillage system: barbecho, chacmeo and chiwa. The grey-shaded area indicates the time frame wherein a task is commonly realized. The value in the center of the grey-shaded area refers to the average number of full-time-equivalent (FTE) labor days¹ needed to fulfill the specific task based on survey data.

Barbecho is a well-known system of tillage and consists of turning, breaking and loosening the soil before the actual act of planting tubers, followed by two separate moments of hilling at intermediate stages of vegetative plant development. Barbecho tillage is commonly practiced for improved cultivars and commercial native-floury cultivars. The system is labor intensive with a total average of 117 and 121 FTE labor days required for cropping one hectare during the michka and gatun tarpuy season respectively. Labor peaks for tillage during the main season are concentrated between January - April (24 FTE days / ha; turning), September - November (18 FTE days / ha; breaking), December - January (14 FTE days / ha; first hilling), and February - March (10 FTE days / ha; second hilling).

Table 4.4: Potato labor calendar for the main and secondary seasons (n=137)

	Tasks	Avera	age Nu	ımber	of Ad	ult FTI	E Work	cing C	ays p	er He	ctare		.1:	Labor
		Jan	Feb	Mar	Apr	May	Jun	Jul	Aug	Sep	Oct	Nov		vision (%) ♀ ♂
спка	SP: turning SP: breaking Planting Fertiliz. I		24					18	8 ¥					0 100 14.7 85.3 47.8 52.3 47.8 52.3
	Fertiliz. II Hilling-up I Hilling-up II Crop prot.	1									8 14	9		27.6 72.4 1.2 98.8 2.9 97. 1.7 98.3
24	Cutting fol. Harvesting Selection TOTAL	20.3	20 5 18.3	16.3			6.0	8.7	8.7	10.0	10.3	11.8	6.5	78.6 21.4 43.2 56.8 67.3 32.3 117 day s
	SP: turning		24 *											0 100
DANDECHO CALUII IAIPUY	SP: breaking Planting Fertiliz. I											8 ¥		13.1 86.9 48.8 51.3 48.8 51.3
atun	Fertiliz. II Hilling-up I	4 7											4 7	24.3 75. 2.3 97.
5	Hilling-up II Crop prot.		2	0									1	2.9 97. 5.2 94.
ב	Cutting fol.				9	22.8	v						•	76.9 23.
BAR	Harvesting Selection						7							38.8 61.3 56.4 43.0
	TOTAL	17.7	11.7	14.7	9.0	16.5	13.5			6.0	10.0	10.0	12.0	121 day
CHACIMED CALUIT IAIPUY	SP: turning Planting Fertiliz. I		18	* a								3 ¥		29.2 70. 47.1 52. 47.1 52.
	Fertiliz. II Hilling-up I	4 8											4 8	32.6 67. 1.9 98.
Š	Crop prot.	Ü	2										1	6.7 93.
	Cutting fol. Harvesting				9	18	**							85.3 14. 40.3 59.
Ę	Selection TOTAL	17,2	5,2	8,2	7,5	7 15,5	12,5				4,0	4,0	13,0	62.1 37. 87 days
and	Opening hole Planting										8	§ 8		47.8 52. 47.8 52.
Fert Fert Hilli Cro	Fertiliz. I Fertiliz. II Hilling-up I	4 10									4	¥	4	47.8 52. 34.8 65. 0 100
	Crop prot. Cutting fol.		2		9								1	10.9 89. 92.1 7.9
5	Harvesting Selection TOTAL	14.7	0.7	3.7	3.0	7	3 ** 7 15.0				4.0	4.0	15.0	27.7 72. 70.3 29. 78 days

SP= soil preparation; ¥= first fertilization (handful of dung) is done simultaneously with planting; §= opening a hole with the footplow to deposit seed is done simultaneously with planting; *= main task and moment for practicing apn/(labor sharing between families; symmetrical exchange). **= main task and moment for practicing minka (help at harvest for payment in potatoes; asymmetrical exchange); *= main moment for the traditional yupanakuy (competition between farmer groups and communities in chacmeo tillage).

Chacmeo9 is a type of minimal-tillage and consist of turning two clods of soil on top of the pasture. This is done in a continuous and rhythmic fashion in order to form a row, generally with two man turning the clods in opposite directions with their chakitaklla and one person (man or woman) accommodating the clods on top of the pasture. Tubers are planted in between the clods and the potato crop actually grows above the pasture level. Chacmeo tillage is mostly practiced for native cultivars, but sporadically also for improved cultivars. The system is moderately labor extensive with a total average of 87 FTE labor days required for a hectare. Labor peaks for tillage are concentrated between January - April (18 FTE days / ha; turning) and December -January (16 FTE days / ha; first and only hilling).

Chiwa¹⁰ is another type of minimal-tillage which starts with a man making an opening in the pasture with his chakitaklla while another person, often a woman, deposits a seed potato in the opening and covers it up by stepping on it. Chiwa is often practiced as a kind of last-minute planting and provides an easy way of planting potatoes during a period when labor availability is scarce. The system is commonly practiced for both native-bitter and native-floury cultivars. Chiwa is least labor demanding when compared with barbecho and chacmeo; an average of 78 FTE labor days are needed for cropping one hectare. Labor peaks for tillage are concentrated between October - November (8 FTE days / ha: opening hole and planting) and December -January (20 FTE days / ha; first and only hilling).

Table 4.5 shows the relative importance of the different tillage systems for the cultivation of 8 different potato cultivars. Improved cultivars are predominantly grown using the barbecho tillage system while native-bitter cultivars are generally cultivated using the chiwa tillage system. Commercial native-floury cultivars such as Peruanita and Runtus are more frequently subjected to barbecho tillage compared to non-commercial native-floury cultivars such as Pugya and Pumapa Makin. The latter are more frequently grown under the chiwa tillage regime. Chacmeo tillage is infrequently applied to any of the cultivars.

Table 4.5: Percentages (%) of fields managed with specific tillage systems (8 different cultivars)

	N	lative-flou	ry cultiva	rs	Native-bitt	er cultivars	Improved cultivars		
	Peruanita (n¹=255)	Runtus (n=223)	<i>Puqya</i> (n=115)	Pumapa Makin (n=22)	<i>Siri</i> (n=53)	<i>Manwa</i> (n=92)	Yungay (n=201)	Canchan (n=116)	
Barbecho Chacmeo Chiwa	64.3 9.0 26.7	53.4 6.3 40.4	30.4 11.3 58.3	40.9 13.6 45.5	11.3 9.4 79.2	25.0 9.8 65.2	72.1 7.0 20.9	70.7 4.3 25.0	

^{1 =} potato fields

Gender based labor divisions for specific tasks exist. Heavy work such as turning and breaking of the soil and hilling are predominantly done by man. Typical female tasks are cutting of the potato foliage for animal feed and to hasten ripening, and to a lesser extent seed selection. The actual tasks of planting and harvesting are often shared between man and women with the exception of the chiwa harvest which is predominantly done by man.

4.3.2 Field scattering

Field scattering strongly shapes Huancavelica's agricultural landscape. Overall, households

Depending on the specific region within Huancavelica chacmeo is also known as chacma or suca.

Depending on the specific region within Huancavelica chiwa is also known as gagi, imicha, tipka or yakuycha.

manage a yearly average of 4.9 (\pm 2.9) scattered potato fields per family during the main season. A total of 93.4% of the households cultivated native-floury cultivars, 66.4% improved cultivars and only 26.2% native-bitter cultivars. Generally more fields and area are planted with nativefloury cultivars compared to native-bitter or improved cultivars, except in the community of Allato where families tend to dedicate more fields and area to improved potato cultivars. Considerable differences concerning the number of potato fields per household, the total potato cropping area per household, the potato cropping area per field, and the number of potato cultivars per field exist between and within communities (tables 4.6, 4.7, 4.8 and 4.9). While farmers in the more market-connected community of Huayta Corral cultivate an average of 9.1 (± 2.9) scattered potato fields and total average area of 11,301 m² (1.1 \pm 0.5 ha.) per household (maximum registered), farmers in the community of Pucara only manage an average of 3.2 (± 2.1) scattered potato fields and total average area of 2,753 m² (0.3 \pm 0.2 ha.) per household (minimum registered). None of the households in Allato and Pongos Grande grew native-bitter cultivars. Farmer family's dedication to the cultivation of improved potato cultivars also varied strongly among communities. A minimum of 18.8% and maximum of 100% of families grew improved cultivars in the communities of Villa Hermosa and Huayta Corral respectively.

The cultivation of mixed cultivar stands, called *chaqru* in the Quechua language, is common with an average of 90.4% and 84.8% of all sampled fields with native-floury and native-bitter cultivars containing complete cultivar mixtures. Mixing was less common for fields containing improved cultivars (29.8%). Regional within field diversity averaged 16.7 (\pm 18.4), 4.4 (\pm 2.4) and 2.2 (\pm 2.2) cultivars per field of native-floury, native-bitter and improved cultivars respectively (table 4.9). Overall within field diversity, independently of the cultivar category, fluctuated between a minimum of 3.2 (\pm 3.8) and a maximum of 32.0 (\pm 24.7) cultivars per field for the communities of Huayta Corral and Villa Hermosa respectively. Figure 4.2 shows the diversity profiles for all surveyed families from these 2 communities. Each bar represents an individual family (F) with the total number of cultivars grown (different colors) and their relative abundance (length of each color on the bar) in relation to the total sample size. It is clear that family cultivar stocks are more diverse in the community of Villa Hermosa when compared with Huayta Corral. Even though farmer families in the community of Huayta Corral practice intensive field scattering and manage relatively large potato cropping areas, family diversity profiles are characterized by relatively few cultivars dominating the total sample.

Table 4.6: Number of potato fields per household: total, native-floury, native-bitter, improved (*)

Community	Number of families		Number of Potato Fields per Household											
	sampled (n)		To	otal		Native-floury		Native-bitter		Improved				
		Av.	SD (±)	Min.	Max.	Av.	SD (±)	Av.	SD (±)	Av.	SD (±)			
Huayta Corral	15	9.1	2.9	4	16	5.3	2.4	1.8	0.5	3.3	1.7			
Tupac Amaru	16	5.3	2.1	1	9	3.5	1.4	1.8	1.1	1.4	0.6			
Villa Hermosa	16	5.1	3.3	2	13	3.9	2.6	1.4	1.1	2.3	1.5			
Pucara	15	3.2	2.1	1	8	3.1	2.1	1.0	0	1.8	1.2			
Dos de Mayo	15	5.3	3.2	1	13	3.7	1.9	1.6	1.3	1.6	0.7			
Libertadores	15	3.9	1.6	2	8	2.9	1.6	1.1	0.4	1.1	0.4			
Pongos Grand	e 15	4.1	1.5	2	7	2.6	1.6	0	0	2.6	0.9			
Allato	15	3.5	1.8	1	6	1.7	1.2	0	0	2.5	1.8			
TOTAL	122	4.9	2.9	1	16	3.4	2.1	1.4	0.9	2.1	1.4			

^{*=} Table based on main season (qatun tarpuy) plantings

Table 4.7:Total potato cropping area (m²) per household:total, native-floury, native-bitter, improved (*)

Community	Number of families		Potato Cropping Area (m²)										
	sampled (n)		Total I	Potato		Native-floury		Native-bitter		Improved			
	()	Av.	SD (±)	Min.	Max.	Av.	SD (±)	Av.	SD (±)	Av.	SD (±)		
Huayta Corral	15	11,301	4,692	5,430	20,363	7,804	4,895	2,143	1,417	2,925	1,363		
Tupac Amaru	16	7,138	4,236	464	18,770	5,087	3,116	1,613	1,486	1,769	979		
Villa Hermosa	16	3,340	2,136	525	9,276	2,686	2,012	749	625	1,493	1213		
Pucara	15	2,753	1,840	256	6,235	2,635	1,735	678	238	1,614	1323		
Dos de Mayo	15	5,251	4,208	642	12,872	3,482	2,949	1,833	1599	1,738	1933		
Libertadores	15	3,974	2,028	898	7,892	2,905	1,608	1,390	651	900	558		
Pongos Grand	le 15	6,408	3,134	2,333	14,137	4,781	3,104	0	0	2,219	1627		
Allato	15	4,753	4,730	944	19,792	2,502	1,757	0	0	3,175	3909		
TOTAL	122	5,609	4,303	256	20,363	4,082	3,306	1,361	1,118	2,165	2061		

^{*=} Table based on main season (qatun tarpuy) plantings

Table 4.8: Potato cropping area (m²) per field: total, native-floury, native-bitter, improved

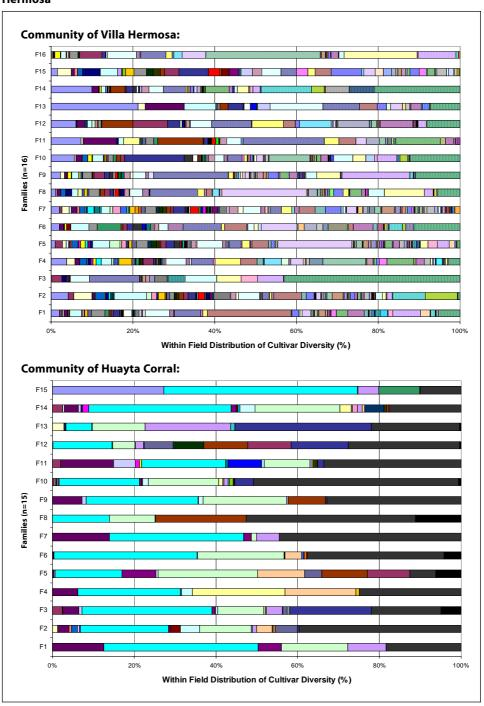
	Number		Potato Cropping Area (m²) per Field									
_	sampled (n)		Total			Native	-floury	Native	-bitter	Improved		
	()	Av.	SD (±)	Min.	Max.	Av.	SD (±)	Av.	SD (±)	Av.	SD (±)	
Huayta Corral	15	1,246	989	78	6,923	1,463	1,130	1,225	593	896	633	
Tupac Amaru	16	1,344	1,165	184	6,731	1,453	1,270	896	1,223	1,238	744	
Villa Hermosa	16	660	482	87	2,959	682	515	544	290	640	435	
Pucara	15	860	592	76	2,732	850	571	678	238	923	702	
Dos de Mayo	15	997	969	103	5,182	950	870	1,146	784	1,086	1359	
Libertadores	15	1,010	643	141	3,391	1,013	711	1,217	348	788	406	
Pongos Grand	e 15	1,576	1,143	143	4,731	1,839	1,201	0	0	1,110	875	
Allato	15	1,371	1,217	191	6,012	1,501	1,226	0	0	1,290	1,223	
TOTAL	122	1,139	980	76	6,923	1,202	1,035	947	725	1044	897	

Table 4.9: Number of potato cultivars per field: total, native-floury, native-bitter, improved (n=122)

Community		Number of Potato Cultivars per Field														
		To	otal		Native-floury				Native-bitter				Improved			
	Av.	SD (±)	Min.	Max.	Av.	SD (±)	Min.	Max.	Av.	SD (±)	Min.	Max.	Av.	SD (±)	Min.	Max.
Huayta Corral	3.2	3.8	1	26	4.1	4.5	1	26	2.4	2.1	1	7	1.7	1.1	1	4
Tupac Amaru	9.0	9.7	1	46	11.7	11.5	1	46	3.2	1.0	2	5	3.2	1.5	1	5
Villa Hermosa	32.0	24.7	2	95	38.6	23.3	3	95	6.0	2.0	4	11	3.5	1.7	2	5
Pucara	16.6	16.9	1	59	23.4	17.4	2	59	4.7	0.6	4	5	2.2	1.6	1	5
Dos de Mayo	9.8	10.0	1	61	12.0	10.7	1	61	3.8	1.9	1	7	2.2	1.6	1	5
Libertadores	8.3	6.7	1	29	9.5	7.2	1	29	6.0	3.1	1	9	1.8	0.8	1	3
Pongos Grande	13.7	11.8	1	42	18.0	12.3	1	42	0	0	0	0	2.5	1.3	1	5
Allato	14.0	20.3	1	107	28.3	26.2	1	107	0	0	0	0	2.1	1.0	1	4
TOTAL	12.3	16.2	1	107	16.7	18.4	1	107	4.4	2.4	1	11	2.2	2.2	1	5

High levels of cultivar diversity within fields, particularly for the category of native-floury cultivars, are strongly concentrated at particular altitudes. Figure 4.3 shows that the highest levels of infraspecific diversity within fields containing native-floury cultivars are found between 3,850 and 4,150 m with an average of 15.0 to 19.7 cultivars per field. Cultivar diversity within fields containing native-floury cultivars drop sharply at lower (<3,850 m) and higher (>4,150 m) altitudes. The altitudinal concentration of infraspecific diversity within fields when overlapped with additional information, including slope and land use data, was used to create maps specifying cultivar diversity hotspots (fig. 4.4). The highest levels of infraspecific diversity for native-bitter cultivars are concentrated between 4,050 and 4,150 m of altitude with an average of 4.1 cultivars per field. However, bitter cultivars only start to appear above 3,750 m and differences concerning infraspecific field diversity by altitudinal range are modest. The levels of cultivar diversity within fields containing improved cultivars only fluctuated modestly with a minimum of 1.0 (3,350-3450m; 4,250-4,350m) and maximum of 2.9 cultivars per field (3,950-4,050 m).

Figure 4.2: Average within field distribution of cultivar diversity - Huayta Corral / Villa Hermosa



20

Play 18

16

4

20


Attitude (m)

Fields with native-floury cultivars (n=387) Fields with native-bitter cultivar (n=46)

Fields with improved cultivars (n=168) - ** - All potato fields (n=601)

Figure 4.3: Average number of cultivars per field by altitudinal ranges¹ (100 m)

¹⁼ based on data from all of the eight research communities



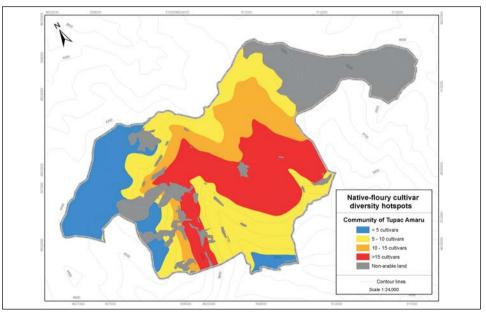
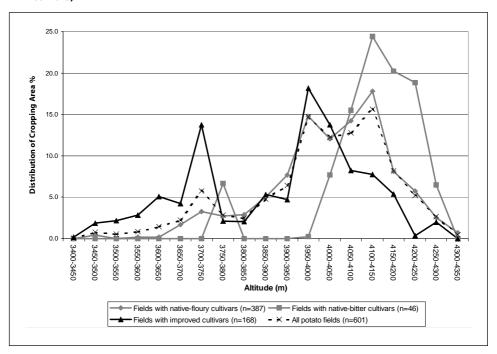


Figure 4.5 shows the altitudinal distribution of the potato cropping area by cultivar category for all the communities. Improved cultivars occupy an extensive altitude range covering areas between 3,450 up to 4,300 m. The altitudinal median for the areal distribution of improved cultivars lies between 3,950 and 4,000 m. Native-bitter cultivars occupy a restricted altitudinal range with 93.3% of the total cropping area located between 3,950 and 4,300 m. Native-bitter cultivars specifically occupy cropping areas located at the upper limits of the agricultural frontier. The altitudinal median for areal distribution of native-bitter cultivars lies between 4,100 and 4,150 m. Native-floury cultivars are characterized by a distribution pattern that lies somewhere in the middle. Native-floury cultivars occupy a fairly extensive altitudinal range and predominantly cover areas between 3,700 and 4,250 m with extreme low-altitude records at 3,400-3,450 m and high-altitude records at 4,300-4,350 m. The altitudinal median for areal distribution lies between 4,000 and 4,050 m, only 50 m higher than improved cultivars and 100 m lower than native-bitter cultivars. This clearly indicated that considerable overlap exists for the altitudinal distribution of the cultivar categories.

Figure 4.5 Altitudinal distribution (%) of cropping area (N=601) by cultivar category (50 m intervals)



This altitudinal distribution patterns for fields containing the three cultivar categories remains apparent when zooming into specific cultivars belonging to each of the categories. Figure 4.6 and table 4.10 show the distribution patterns of 4 native-floury, 2 native-bitter and 2 improved cultivars (averaged over all communities). The improved cultivars Yungay and Canchan cover an extended altitudinal range of 900 meters while the native-bitter cultivars Siri and Manwa occupy a more restricted range covering an altitude difference of 500 to 600 meters. The native-floury cultivars Peruanita, Runtus and Pugya cover intermediate ranges of 700 to 800 meters. The rare cultivar Pumapa Makin is an exception and only covers 500 meters of altitude difference. All

cultivars except *Puqya*, *Manwa* and *Siri* have their median between 3,950 and 4,050 meters above sea level. This finding reaffirms that improved and native-floury cultivars are commonly found within similar altitudinal ranges. The native-bitter cultivars *Siri* and *Manwa* have their median at a higher altitudinal range when compared with most improved cultivars and native-floury cultivars. So does the robust native-floury cultivar *Puqya*; farmers often cultivate it in similar conditions as native-bitter cultivars because of its well-known tolerance to adverse conditions such as frosts and hails.

The deployment of varying levels of cultivar diversity within scattered fields containing native-floury cultivars is also a response to different end-uses of field content (table 4.11). An overall modest positive correlation exists between high infraspecific diversity and the exclusive use of produce for home consumption: 42.4% of all fields containing native-floury cultivars were exclusively used for home consumption and overall these fields contained higher levels of infraspecific diversity when compared with the total sample size of fields containing native-floury cultivars (n=387). No significant positive or negative correlation exists between field diversity versus the exclusive use of produce for sales; this because fields containing native-floury cultivars were rarely exclusively destined for sales. An overall modest negative correlation exists between high infraspecific diversity and double purpose use of field production. So fields installed for partial sales contained lower levels of cultivar diversity when compared with fields planted exclusively for home consumption. Overall positive, albeit modest, significant correlations exist between high levels of infraspecific diversity and the use of field produce for barter, seed and *chuño* (freeze-drying).

Figure 4.6: Altitudinal distribution (%) of potato fields (N=601) for specific cultivars (100 m intervals)

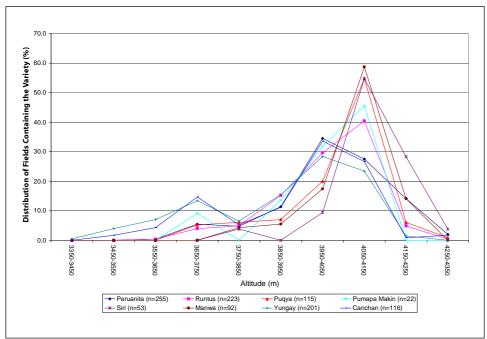


Table 4.10: Altitudinal distribution (%) of potato cropping area (N=601) for specific cultivars (100 m intervals)

Cultivar name	Cultivar category	Attitudina	Median (m)	
		Min./ Max.	Difference	
 'Peruanita' 'Runtus' 'Puqya'¹ 'Pumapa Makin'² 'Siri' 	Native-floury Native-floury Native-floury Native-floury Native-bitter	3,550 - 4,350 3,550 - 4,350 3,650 - 4,350 3,650 - 4,150	800 800 700 500	3,950 - 4,050 3,950 - 4,050 4,050 - 4,150 3,950 - 4,050
6. 'Manwa' 7. 'Yungay' 8. 'Canchan'	Native-bitter Native-bitter Improved Improved	3,750 - 4,350 3,750 - 4,250 3,350 - 4,250 3,450 - 4,350	600 500 900 900	4,050 - 4,150 4,050 - 4,150 3,950 - 4,050 3,950 - 4,050

^{1 =} robust native-floury cultivar; 2 = scarce native-floury cultivar

Table 4.11: Intended purpose of native-floury potato field produce and correlation coefficients for infraspecific field diversity (n=387)

Community	ommunity Exclusively home consumption		Exclusively sales		Double purpose: consum. and sales		Barter		Seed		Chuño	
	Perc. fields (%)	Cor. coeff. diversity (r)	Perc. fields (%)	Cor. coeff. diversity (r)	Perc. fields (%)	Cor. coeff. diversity (r)	Perc. fields (%)	Cor. coeff. diversity (r)	Perc. fields (%)	Cor. coeff. diversity (r)		Cor. coeff. diversity (r)
Huayta Corral	17.5	0.02	5.0	-0.14	73.8	-0.07	18.8	0.09	50.0	0.17	46.3	0.17
Tupac Amaru	28.6	0.53 ***	8.9	-0.03	60.7	-0.41 ***	33.9	-0.07	71.4	-0.25	44.6	-0.30 *
Villa Hermosa	66.7	-0.09	4.8	0.01	23.8	0.17	36.5	0.28 *	92.1	0.07	88.9	0.14
Pucara	22.6	-0.43 *	0	-0.22	77.4	0.43 *	45.2	-0.07	90.3	0.16	77.4	0.20
Dos de Mayo	65.5	0.37 **	3.6		25.5	-0.18	10.9	0.20	90.9	0.28 *	74.6	0.30 *
Libertadores	90.7	0.02	0	-	9.3	-0.02	18.6	0.01	88.4	-0.17	90.7	-0.17
Pongos Grande	12.8	-0.06	0		87.2	0.06	46.2	0.56 ***	61.5	0.40 *	43.6	0.38 *
Allato	25.0	-0.12	0		75.0	0.12	25.0	0.12	70.0	0.30	50.0	0.19
TOTAL	42.4	0.18 ***	3.6	-0.07	51.4	-0.13 ***	27.9	0.20 ***	75.5	0.24 ***	64.3	0.21 ***

^{***} p>0.001; ** p> 0.01; * p>0.05

4.3.3 Genotype by environmental management

The agronomic management of the GxE experiment was homogeneous, so principal sources of environmental variation included soil characteristics and climate (tables 4.12 and 4.13). The texture of soils from all fields was very similar and contained high percentages of sand. All the soils were acid and rich in organic matter with some notable differences between fields. Soils from all fields contained high values of total nitrogen (N). Soils from fields 1 and 2 contained medium-high levels and soils from fields 3 and 4 low levels of available phosphorus (P). Soils from fields 2 and 3 contained high levels of available potassium (K); soils from fields 1 and 4 medium and low levels. Considerable differences were observed between sites concerning the average temperature. As expected, differences between the low and high altitudinal extremes were particularly large with an average temperature difference of 4.7 °C. Average temperature differences between field 2 and 3 were minimal. Differences between all fields concerning the average relative humidity were modest.

Table 4.12: Basic soil characteristics for the four environments

	Field 1 Anco Pico Pampa 3,496 masl	Field 2 Qillu Kullu Pampa 3,633 masl	Field 3 Lirio Cucho 3,729 masl	Field 4 Ccochapampa 4,070 masl
Texture:				
Sand (%)	65.9	67.9	60.7	62.0
Clay (%)	12.6	14.8	20.2	11.3
Lime (%)	21.4	17.3	19.1	26.7
Chem. properties:				
рН	4.5	5.7	5.9	4.4
Organic matter (%)	4.7	11.6	10.7	11.1
Total N (%)	0.160	0.310	0.290	0.300
Available P (ppm)	7.00	9.00	5.00	5.00
Available K (ppm)	186.00	226.00	290.00	90.00
Ca (Meq/100g)	6.30	11.20	18.50	13.00
Mg (Meq/100g)	0.86	3.06	2.05	1.15
C/N	17.04	21.65	21.32	21.37

masl= meters above sea level

Table 4.13: Average, minimum and maximum temperature and humidity by environment (altitudinal transect, community of Villa Hermosa, Huancavelica)

		Field 1 Anco Pico Pampa 3,496 masl			Field 2 Qillu Kullu Pampa 3,633 masl			Field 3 Lirio Cucho 3,729 masl			Field 4 Ccochapampa 4,070 masl		
	Av.	Min.	Max.	Av.	Min.	Max.	Av.	Min.	Max.	Av.	Min.	Max.	
T (°C):													
Average	12.7	10.0	17.0	11.2	8.8	15.3	11.1	8.7	15.2	8.0	4.4	12.0	
Minimum	6.7	0.5	10.0	5.9	0.3	11.9	6.2	1.6	10.2	3.6	-2.9	8.2	
Maximum	23.3	14.9	32.1	18.7	12.3	35.1	18.3	11.4	26.5	13.8	8.5	26.3	
R.H. (%):													
Average	67.4	17.8	85.3	70.4	18.4	90.5	67.9	18.9	88.3	69.5	15.9	90.8	
Minimum	34.8	5.8	70.0	43.6	6.2	75.5	45.0	6.6	77.9	48.6	8.15	82.2	
Maximum	88.0	24.5	96.3	90.5	27.0	99.5	85.5	34.5	95.8	86.0	30.2	96.8	

Additive main effect and multiplicative interaction (AMMI) analysis of variance for total tuber yield (g/plant) of 31 genotypes in 4 environments at different altitudes showed that 41.70% of the total sum of squares was attributable to genotypic effects, 17.04% to environmental effects, and only 14.44% to GxE interaction effects. A similar tendency with primary attribution to the genotypic effect can also be observed for marketable tuber yield¹¹ (g/plant), total number of tubers per plant, and number of marketable tubers per plant (table 4.14). The small sum of squares for environments indicates that the environments did not cause most of the variation for the studied variables. The magnitude of the GxE interaction sum of squares was 6-times lower than the genotypic interaction alone, indicating that there were no big differences in genotypic responses across environments.

¹¹ Farmers in Huancavelica commonly select and separate the total potato harvest into four categories: a.) big size tubers for commercialization (*qatun* or *primera*), b.) medium-big size tubers for home consumption (*consumo* or *segundo*), c.) medium-small tubers for seed (*semilla* or *tercera*), d.) small tubers for freeze-drying (*chuño* or *cuarta*). Marketable refers to those tubers belonging to the first two categories (a + b).

The mean squares of the interaction principal component axis IPCA-1 and IPCA-2 for total tuber yield, marketable tuber yield, and the total number of tubers per plant were significant at 0.01 and cumulatively contributed 85.53%, 85.27%, and 87.09% of the total GxE interactions. Post predictive evaluation for these three variables using the F-test at 0.01 confirms that the two interaction principal component axes were significant for the model with 62 degrees of freedom. Tables 4.15 and 4.16 show mean values for the variables and coordinates of the first and second components (IPCA-1 and IPCA-2) by genotypes and environments. The significance of between site variations in these tables is based on analysis of variance (ANOVA) for genotypes and environments.

Biplots were generated using genotypic and environmental scores of the first two AMMI components (Vargas and Crossa, 2000). Genotypes and environments with similar IPCA coordinates interact positively and are grouped in the same quadrant. Figure 4.7 shows the biplot for total tuber yield. Environments F1, F2+F3 and F4 fall into a different quadrants with some specific genotypes performing best in a particular environment, e.g. the cultivar *Ipillu* (31) in the highest environment (F4) and the cultivar Qullu Papa (14) in the lowest environment (F1). The most stable genotypes with low near zero values for IPCA-1 and IPCA-2 and total yields (g/plant) above the general mean are 12, 22, 23, 26 and 29. Stable genotypes with total yield levels below the general mean are 1, 20, 25 and 28. The improved cultivar Perricholi (9) showed the highest total average yield, but was non-stable through sites. By contrast, the improved cultivar Maria Bonita (7) yielded poorly at all sites. The high-altitude environment F4 (4,070 m) showed the highest interaction effect for total yield in comparison with the other environments. The IPCA-1 and IPCA-2 scores for environment F2 and F3 showed similar interaction effects. The general tendency for the non-stable cultivars was to show lower levels of total yield by increased altitude. A gradual total yield decline by increased altitude was evident for 11 out of 19 cultivars with significant yield differences between sites based on ANOVA, including all improved cultivars (fig. 4.8). Results for marketable tuber yield were similar with 16 genotypes showing significant differences between sites based on ANOVA. Interaction for the total number of tubers per plant and number of marketable tubers per plant was modest with only 6 and 7 genotypes showing significant differences respectively.

Table 4.14: Additive main effect and multiplicative interaction analysis (AMMI) for total and marketable tuber yield (g/plant), and total and marketable number of tubers per plant

Source	d.f.		Total tuber yield (g/plant)	al tuber yi (g/plant)	pla	Mar	Marketable tuber yield (g/plant)	tube ant)	r yield	_	otal n	Total no. of tubers /plant	ubers	Ź	o. of r tube	No. of marketable tubers/ plant	able nt
		Sum of square	Mean square	Sig.	Sig. Explains (%)	Sum I of s	Mean	Sig. (%)	Mean Sig. Explains square (%)	Sum Nof s	Mea	ın Sig are	Mean Sig. Explains square (%)	Sum of square	Mea	n Sig. are	Mean Sig. Explains square (%)
Corrected tot.		11.30				17.25				272.25	10			106.06			
Rep. by Env.	8	0.36	0.04	*	3.15	0.53	1.84	*	3.07	5.73	10.8	*	2.11	13.47		*	12.70
Environment		1.92	0.64	*	17.03	2.04	89.0	*	11.85	2.52	1.23	*	0.93	2.02		*	1.91
Genotype		4.71	0.16	*	41.70	8.90	0.30	*	51.61	193.02	2 21.6	*	70.90	35.78		*	33.74
Gen. by Env.		1.63	0.02	*	14.44	2.22	0.02	*	12.89	30.87	13.88	*	11.34	22.47		*	21.19
		0.80	0.03	*	49.24	1.17	0.04	*	52.52	16.23	0.51	*	52.57	10.02		*	44.61
InteractionPCA2	30	0.59	0.02	*	36.29	0.73	0.02	*	32.75	10.66	0.36	*	34.52	6.82			30.36
		0.24	0.01		14.42	0.33	0.01		14.73	3.99	0.14		12.93	5.63			25.07
		0.00	0.00		0.00	0.00	0.00		0.00	0.00	0.00		0.00	0.00			0.00
		2.67	0.01			3.55	0.01			40.11	11.30	0		32.31	0.13		
Mean			1008.21				836.04				18.7	7			9.84		
Coeff. variation			3.55				4.23				9.64				11.87	7	
R-Square			0.76				0.80				0.85				0.70		

** p>0.01; * p>0.05

Table 4.15: Means of the cumulative variables, environments (E) and genotypes (G), and environment and genotype coordinates of the first and second IPCA axis

Genotype	C.C. Specie	cies		ĭ	otal tul	ber yie	lotal tuber yield (g/plant)	lant)				Market	Marketable tuber yield (g/plant)	er yield	d (g/pla	ıt)	
		Ε	F2	Œ			KG Si	Sig.a IPCA_	A_1 IPCA_2	Ε	23	E	F4	9X	Sig.a	IPCA_1	IPCA_2
-	NF Stn	1303	3 873		7 0 7	738 9	* 121	0.04	0.07	1162	725	643	657	797		-0.03	0.05
2 'Leona'	NF Adg	•	٠,	_	_		512	0.14		214	317	257	•	254		-0.63	-0.20
'Qeqorani'	٠,		٠.		' '		* 586	0.01	_	1200	840	581	٠,	206	*	0.00	0.14
4. 'C. Runtu'	_	•		-,			** 058	0.13	_	1014	626	478	•	685	*	0.40	90.0
		•			-,		** 196	-0.5		912	1201	709	٠,	834	*	-0.20	90.0
6. CIP-700234		•	`.	•	•		147	-0.0	•	1216	1339	910	w	1080		0.00	-0.04
7. 'M. Bonita'		-,	•		•		** 8/1	-0.26		395	533	423	`	385	*	-0.11	0.11
8. 'Mariva'	IMP Hybrid	•	`_	•			1317 **	-0.3	_	1575	1329	1128	٠,	1144	*	-0.08	0.27
9. 'Perricholi'		•	•	•	•		1634 **	-0.0	_	1936	1682	1217	`	1461	*	0.34	0.08
10.'Huaman.'		~	٠.	_	_		96,	-0.0		009	527	518	٠,	549		-0.33	-0.14
11.'Camot.'		•	_	٠.	·		342	-0.0	_	781	643	738	٠,	672		-0.07	-0.02
12.'S. Largo'		•	`_	•	~~		148 *	-0.0	Ŭ	1350	1034	693	' '	950	*	0.05	0.10
13.′Tarmeña′		•		~~	٠.		747	0.07		290	753	612	•	655		0.00	-0.24
14.'Q. Papa'		•		_			374 **	0.16	_	1176	207	536	•	721	*	0.49	0.08
15.′Y. Man.′		•			•		1278	0.14		1339	1004	1018	`	1115		0.20	-0.10
16.'Y. Siri'		•	`	٠.	_		137 *	-0.1		849	1392	906	٠.	1031		-0.28	-0.27
17.'Q. Siri'	NB Cur	Ο.	`	•	-,		** 806	-0.15	'	779	1061	846	٧	773	*	-0.17	0.10
18.'Pugya'		Ο.	•	•	Ŭ		* 648	-0.1		757	826	571	٧	657		-0.15	0.01
19.'A. Süytu'		~	٠.		٠.		379	0.12		844	807	491	' '	728	*	0.16	-0.13
20.'W. Ama.'		•	_		Ŭ		* 828	-0.10	_	1003	889	607	٠,	758	*	-0.07	0.11
21.'W.Rojo'		,	`.		•	_	** 991	0.15	_	1605	921	592	٠.	1014	*	0.32	0.08
22.'A. Palta'		•				_	328	0.0		1430	1261	868	`	1148		-0.14	-0.04
23.′T.Waq.′		•	`_		٠.		345	0.07		1286	1172	964	`	1106		-0.14	-0.08
24.'Peruan.'		•	•	_	_		** 161	0.08	_	1012	551	528	٠,	663	*	0.20	0.14
25.'Runtu'		•					399	-0.0		806	844	627	٠,	705		-0.17	-0.01
26.'Ayram.'		•	`_		~		* 080	0.02	_	1299	914	655	•	880	*	0.12	0.12
27.'P. Lagar.'		•			•	_	1233 **	0.13	Ŭ	1616	1140	989	`	1118	*	0.37	0.03
28.'P. Makin'		٠.	' '				88	0.0		731	208	635	•	629		-0.24	-0.14
29.'Sullu'		•		٠.	~		1330 *	-0.0	_	1406	1074	994	' '	1067		0.16	0.05
30.'Runtus'		·	_		Ŭ		* \$2	0.07	_	751	228	405	٠,	554	*	0.21	0.01
31.'lpillu'	-	•		•	•		1307	0.16		1003	1032	928	٥.	066		-0.22	-0.22
	XE	-	٠			30	880			1053	904	703	•	836			
	PCA_1	0.12	2 -0.37	΄.	0.28 0.	0.53				-0.36	0.43	0.35	-0.43				
	Į Į					67.7				70.0	0.00)))	_				

** p>0.01; * p>0.05; C.C.= cultivar category; a= significance for ANOVA

Table 4.16: Means of the cumulative variables, environments (E) and genotypes (G), and environment and genotype coordinates of the first and second IPCA axis

	PCA_2	0.24 0.00 0.00 0.01 0.01 0.04 0.01 0.07 0.05 0.07 0.07 0.05 0.07 0.05 0.07 0.07	
ant	IPCA_1	0.03 0.063 0.020 0.020 0.03 0.03 0.03 0.03 0.049 0.02 0.07 0.07 0.07 0.07 0.07 0.07 0.07 0.07 0.07 0.03 0.	
Marketable number of tubers / plant	Sig. ^a	* * * * * * * * * * * * * * * * * * *	
of tuk	אַפ		
ımber	×	0	
ble nu	4	8 × × × × × × × × × × × × × × × × × × ×	
arketa	£	21 10 10 10 10 10 10 10 10 10 10 10 10 10	0.90
Ÿ	5	0018811040626010608878	-0.60
	Ξ	1. 4 2 1. 2 1. 2 1. 2 1. 2 1. 2 1. 2 1.	0.24
	IPCA_1 IPCA_2	0.02 0.02 0.39 0.39 0.01 0.01 0.01 0.00 0.00 0.00 0.00 0.0	0.54 -0.54
ant		-0.22 -0.22 -0.03 -0.00 -0.03 -0.01 -0.02 -0.03 -0.03 -0.03 -0.03 -0.03 -0.03 -0.03 -0.03 -0.03 -0.03 -0.03	
ers / pl	Sig.a	* * * * * * * *	
of tube	S	82 82 82 83 84 85 85 86 86 86 86 86 86 86 86 86 86 86 86 86	
Total number of tubers / plant	F4	4 8 2 4 2 E 5 6 8 5 4 5 2 E E 5 2 2 8 E 5 7 5 6 4 4 5 E E 5 2 8 E 5 7 5 6 4 4 5 E E 5 8 5 8 5 8 5 8 5 8 5 8 5 8 5 8 5	0.12
rotal nu	£	20 20 31 31 31 31 31 31 31 31 31 31 31 31 31	-0.03
_	F2	8 6 5 7 8 9 9 9 9 9 9 9 9 9 9 9 9 9 9 9 9 9 9	-0.63
	Ε	81 81 81 81 81 81 81 81 81 81	1.08
C.C. Species		Str Str Gon Gon Adg Adg Adg Adg Adg Adg Adg Adg Adg Adg	PCA_2
Ċ		######################################	
Genotype		2. 'Chingos', 3. 'Qeqrani', 4. 'C. Runtu', 5. 'M. Taruna', 6. CIP-700234 7. 'M. Bonita', 10. 'Huaman.', 11. 'Camot, 11. 'Camot, 11. 'Camot, 11. 'Camot, 11. 'Camot, 11. 'Camot, 12. 'Y. Man.', 13. 'Tarmeña', 14. 'Q. Papa 19. 'A. Suytu' 20. 'W. Ama.', 21. 'W. Apa, 22. 'A. Palta', 23. 'T. Waq, 23. 'T. Waq, 23. 'T. Waq, 24. 'Peruan.', 25. 'Runtu', 26. 'Aymatu', 26. 'Aymatu', 26. 'Aymatu', 26. 'Aymatu', 27. 'P. Lagar.', 28. 'P. Makin', 29. 'Sullu', 30. 'Sullu', 31. 'Ipillu', 31. 'Ipillu', 31. 'Ipillu',	

** p>0.01; * p>0.05; C.C.= cultivar category; a= significance for ANOVA

Figure 4.7: Biplot for total tuber yield per plant using genotypic and environmental scores (31 potato cultivars / 4 environments)

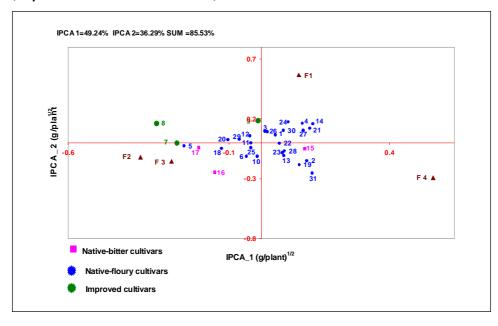
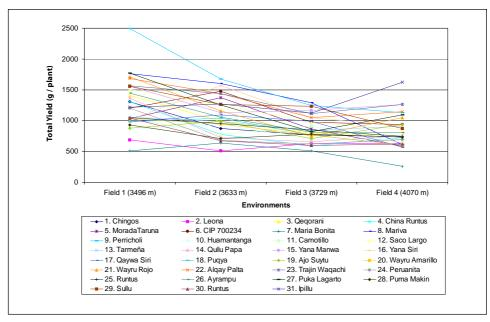


Figure 4.8: Total yield (g / plant) for all cultivars across four environments



4.4 Discussion and conclusions

Annual temporal variation of tasks and labor demand are primarily a response and adaptation to the rain-fed character and climate extremes of high-altitude cropping in the Andes. The main season (*qatun tarpuy*) is well synchronized to the seasonal nature of the climate and the secondary season (*michka*) is an additional response to the need for fresh produce during a period of relative food scarcity and high-value income. Andean tillage systems have in part evolved as an adaptive strategy to the existence of a single predominant cropping season with time-fixed labor demands for specific tasks. Footplough-based soil preparation of fallow land is labor demanding, but the combination of 3 different tillage systems, each with different temporal labor distribution patterns and peaks, allow potato farmers to respond more flexibly to a potential conflict between demand versus availability of labor and therefore manage their genetic and other resources more optimally.

Rationales other than the spread of labor alone are also likely to constitute important considerations for farmers when choosing between the different tillage systems that make use of the *chakitaklla*. The different tillage systems are modestly associated with specific cultivar categories and their typical management regimes, such as *barbecho* tillage with the cultivation of improved and commercial native-floury cultivars under semi-intensive management and *chiwa* tillage with the cultivation of native-bitter and mixed native-floury cultivars under semi-organic management. Even though this research did not explore adaptationist rationales of footplough-based tillage systems beyond the spread of labor and use of specific cultivar categories, it is likely that diverse factors influence farmer decision making when choosing between tillage systems. Indeed, farmers reported potatoes planted with *chacmeo* to develop particularly well under conditions of bad drainage or excessive rainfall and *chiwa* stands to resist prolonged droughts. This suggests that the different tillage systems are also part of an overall risk mitigation strategy in a generally extreme and unpredictable cropping environment.

Differential management of infraspecific diversity is one among multiple factors underlying the logic of field scattering. First, different cultivar categories occupy different fields. This is a consequence of the different vegetative periods, management requirements and end-uses these cultivar categories have. Second, at a more fine-grained level, individual cultivars and mixtures are also physically separated in different fields resulting in the uneven distribution of genetic diversity across the agricultural landscape. Again, differential management and diverse end-uses have their part as numerous households destine uniform stands of native-floury cultivars produced with external inputs for sales while preferring mixed stands of organically produced native-floury cultivars for home consumption. However, this does not explain why high levels of cultivar diversity within fields are concentrated between 3,851 and 4,150 m of altitude. The GxE experiment showed that most native cultivars are versatile and that the notion of tailored niche adaptation of diverse cultivars is generally weakly supported by field data. Weather extremes, particularly of hails and frosts, are frequent at the altitudinal range where high levels of cultivar diversity are employed to confront abiotic stress.

Native-floury cultivars commonly occupy more scattered fields and total cropping area compared to native-bitter and improved cultivars. However, considerable differences concerning the number of scattered fields, total potato cropping area, and levels of within-field cultivar diversity managed by households exist within and between communities. Differences between communities are likely related to numerous factors, including overall land availability, relative population densities, levels of market integration, and tradition of potato cultivation while factors underlying differences within communities are probably as multifaceted and based on a household's ability to mobilize and access resources such as labor, land and financial capital. No direct relation exists between the intensity of field scattering and overall richness of infraspecific diversity.

The three cultivar categories, each represented by a different set of cultivated potato species, do not occupy specific agroecological niches that are sharply separated by altitude (so-called altitudinal belts). To the contrary, their field and areal distribution patterns show considerable overlap even though improved cultivars have an extensive altitudinal distribution pattern, nativebitter cultivars occupy a relatively restricted altitudinal range, and native-floury cultivars represent an intermediate scenario. Differences between the altitudinal medians for areal distribution are modest, particularly for the categories of improved and native-floury cultivars which are only separated by fifty meters and not hundreds of meters as frequently thought. This reality fits Zimmerer's (1998, 1999) model of overlapping patchworks which proposes that patchiness and altitudinal overlap are shaped by broad adaptability of the potato and multifaceted cropping rationales of farmers. Improved cultivars in Huancavelica are cultivated at extremely high altitudes with their median for areal distribution between 3,951 and 4,000 m. This is much higher than generally reported for this cultivar category. Its is likely that farmers are taking higher risks by pushing improved cultivars upwards in response to internal and external socioeconomic tendencies such as increased human population densities and a growing need for cash income. Additionally, climate change may facilitate the cultivation of improved cultivars at ever higher altitudes.

The argument of narrow niche adaptation as a principal driving force behind farmer-driven in-situ conservation of infraspecific diversity within altitude-differentiated fields is not supported by the results of the genotype by environment (GxE) trial data. Even though some genotypes showed significant production differences between environments, none of them showed tailored adaptation. Indeed, with the notable exception of the improved cultivar Maria Bonita, all genotypes in all environments produced more than half a kilo per plant. A gradual and significant total yield decline by increased altitude was evident for 35.5% of the genotypes, yet most genotypes were versatile. The argument of narrow adaptation of cultivars is also contradicted by common farmer practices such as the cultivation of mixed cultivar stands (chaqru), crop rotation design (chapter 5) and seed flows across distinct environments (chapter 6), all of which suppose broad adaptability and medium to high levels of genotype by environment (GxE) insensitivity. An improved cultivar such as Perricholi, even though significantly more productive at low altitudes, still produced an appreciable yield of well over one kilogram per plant at 4,070 m of altitude. The native-bitter cultivars Yana Siri and Qaywa Siri produced significantly more at low altitudes. So, native-bitter cultivars which are generally encountered at extremely high altitudes do in fact produce well at low altitudes.

The regionally well-known native-floury cultivar *Pugya* provides an exemplary perspective on genotype by environmental management practiced by Andean farmers. The cultivar is known to be rustic and tolerate hail and frost. Total yield of *Pugya* significantly fluctuated by environment showing the lowest yield level at the highest altitude. So why do farmers go against apparent logic and generally plant Puqya at altitudes above 4,000 m? It seems evident that farmers take advantage of tolerance and resistance traits by planting the most rustic genotypes in the highestrisk environments. Farmers recognize and consciously exploit tolerance and resistance traits in environments where these characters can be useful. Cultivar mixtures (chaqru) are purposefully installed in high risk environments because of their combined tolerance and resistance to environmental extremes. Such mixtures are not less frequently grown at low altitudes because they are not adapted and thus do not produce. Rather, it comes back to their combined rusticity and comparative advantage in a particular environment. Improved cultivars at low altitude often do better because of bred-in resistance to late blight and earliness which helps these cultivars to partially "escape" severe disease pressure. So, farmers may manage genotype by environmental adaptation. Yet, not for maximum yield output nor for fine-grained niche adaptation, but rather for yield stability or for a genotype's ability to produce under extreme conditions.



Land use and potato genetic resources in Huancavelica, central Peru¹

Stef de Haan¹ and Henry Juárez¹

¹ International Potato Center (CIP), Avenida La Molina 1895, Lima 12, Peru, s.dehaan@cgiar.org

Key words: land use tendencies, rotation designs, sectoral fallow systems, infraspecific diversity, *in-situ* conservation, Huancavelica

Abstract

Three specific dimensions of potato land use were researched in order to gain insights into possible contemporary changes affecting the *in-situ* conservation of potato genetic resources: land use tendencies, rotation designs and their intensity, and sectoral fallowing systems. The main research method involved participatory cartography combined with in-depth consultation through interviews and focus group meetings with members of 8 Andean highland communities.

Land use tendencies between 1995 and 2005 shows that the total cropping area dedicated to improved cultivars has grown fast while the area reserved for native-floury and native-bitter cultivars has remained more or less stable. Reduced fallow periods for existing fields and the gradual incorporating of high-altitude virgin pasture lands sustain areal growth. While areas of improved cultivars are proportionally growing fastest at extremely high altitudes between 3,900 and 4,350 m of altitude, overall cropping intensity or fallowing rates are inversely related to altitude. No evidence of a straightforward replacement of one cultivar category by another was found. Inquiry into the dynamics of sectoral fallow systems over a 30 year period evidences the gradual disintegration and abandonment of these systems rich in cultivar diversity. Where sectoral rotation designs survive local innovations have been adopted.

5.1 Introduction

A major difference between the *in-situ* conservation of wild *Solanum* populations and cultivated potato genetic resources resides in the fact that the latter needs to be used in order

¹ This chapter has been submitted for publication as a journal article: De Haan, S. and Juárez, H. *under review*. Land use and potato genetic resources in Huancavelica, central Peru. Journal of Land Use Science.

to maintain viable populations. Viability refers to a minimal population size needed in terms of the area dedicated to the different potato cultivars categories (native-floury, native-bitter and improved) and individual cultivars. Agricultural land use involves the human modification of uncultivated and cultivated areas for the purpose of food production. This paper will deal with three specific components of potato land use in this crop's center of origin: land use tendencies, rotation designs and their intensity, and sectoral fallowing systems. These selected dimensions of land use were researched in order to obtain a better understanding of the medium term temporal-spatial dynamics of potato genetic resources.

The contemporary Andean landscape is highly worked and shaped by human activity. Pre-Columbian Indians managed more landscapes than previously thought, including areas which are nowadays perceived as untouched or wild (Mann, 2006). Changes of Andean land use have historically been driven by diverse overarching processes such as politics, climate change and demographics (Cook, 1981; Dillehay and Kolota, 2004; Hastorf and Johannessen, 1993; Seltzer and Hastorf, 1990; Young and Lipton, 2006). These same processes, although notably different in character, remain important drivers for agricultural and land use change today. Yet, little is known about how infraspecific diversity is affected by changes in agriculture (Brush, 2004, p. 105).

Land use tendencies concern temporal and spatial (re)arrangements of cropping areas, including the area dedicated to a particular crop or cultivar category and the incorporation or abandonment of agricultural land. Data sets and studies of land use tendencies do generally not allow for inference about infraspecific diversity, altitudinal ranges and intra-provincial scales. National, departmental and provincial potato statistics and time-series are available for area and yield (see FAO, 2008; INEI, 1994, 2004; OIA-MINAG, 1998; Rubina and Barreda, 2000). However, these are of little value for inferences about genetic variability within the crop. Knowledge of higher-resolution land use tendencies, such as the cropping area dedicated to cultivar categories, potentially allows for the identification of trends that can either be favorable or detrimental for the sustainable *in-situ* conservation of potato.

Crop rotation designs can either be based on household or communal decision-making and tend to follow a dynamic logic that takes into account such factors as crop-crop and crop-livestock ecological complementarities, subsistence demand for foods and fodder, market trends, among other factors. Indeed, tradeoffs between diverse environmental and economic indicators generally shape farmer decision making concerning crop sequences and fallowing. Characterization of crop rotations can provide valuable insights into designs (crop sequences and their frequencies) and land-use intensity (fallowing rates) to which potato genetic resources are subjected.

The origin of sectoral fallowing systems in the Andes is disputed. Erickson (2000, pp. 326-327) considers the system to be pre-Columbian based on archeological evidence while Denevan (2002, p.45) suggests a colonial origin. Campbell and Godoy (1986, p. 325) and Godoy (1991, p. 396) have suggested that Andean common field agriculture has pre-Hispanic roots and undergone modifications after the Spanish conquest. Biological advantages of sectoral fallowing systems include the recuperation of soil fertility, pest and disease control, risk avoidance, and the availability of pasture during fallow periods (Hervé *et al.*, 1994; Pestalozzi, 2000). Social advantages include the reduction of labor time demands² for land use and intergenerational access to land (Godoy, 1991; Zimmerer, 2002). An additional function of the sectoral fallowing system is the (informal) delimitation and control of community boundaries (Allen, 2002).

Sectoral fallow systems are characterized by predefined sectors within a community (6-12 sectors typically constitute a circuit), a common rotation design defined by the community with

² Godoy (1991, p. 409) points out that it is not mere coincidence that common field agriculture attained its most complex form and survived the longest in the same regions that faced heaviest labor-tribute liabilities during the colonial era, such as the department of Huancavelica, Peru.

a predefined crop for an entire sector, intermixed household assigned plots within a particular sector, regulation and supervision of access by the community³, and prolonged fallow after cultivation with use as communal pastureland. Additionally, sectoral fallow systems, commonly called *laymis*⁴ in central Peru, are production spaces recognized for their rich content of diverse potato cultivars. They are "diversity hotspots" as farmers traditionally use these spaces to plant mixed cultivar stands (*chaqru*). Native potatoes are typically the initial crop to break the fallowing period and occupy the land during the first year's cropping cycle (Orlove and Godoy, 1986). Sectoral fallow systems are increasingly abandoned as a consequence of socioeconomic change and uncoordinated intensification (Mayer, 1985; Zimmerer, 2002), a process which possibly implies the gradual disintegration of important potato "diversity hotspots". Little is known about this disintegration, potential adaptations and effects on potato cultivar conservation.

The purpose of this article is to investigate land use of potato genetic resources in Peru's central Andes. First, land use tendencies for an 11-year time span with particular emphasis on the dynamics of cropping areas dedicated to each of three cultivar categories. Second, contemporary crop rotation designs and their intensity for each of three cultivar categories. Third, long-term changes for a 30-year timeframe for sectoral fallow systems.

5.2 Materials and methods

This research was conducted between 2005 and 2006 in 8 communities following a north-south transect through the department of Huancavelica, central Peru (chapter 1). Land use tendencies and rotation designs were researched applying participatory cartography, also commonly referred to as participatory GIS (Bussink, 2003; Voss et al., 2004), with printed poster-size highresolution Quickbird satellite images for each community (table 5.1). Cartography and visual representation can be useful research tools in human ecology (Zimmerer, 1999, p. 153) and Geographical Information Systems (GIS) platforms provide an adequate framework to systematically document local geospatial and temporal-change data (Chapin and Threlkeld, 2001; Craig et al., 2002; Tripathi and Bhattarya, 2004). Household members older than 27 years of age identified their fields on the base maps. The crop species and potato cultivar contents by field were recorded for an 11-year period (1995-2005) based on the household's collective memory. Field identification and contents were cross-checked using focus group meetings, site visits, triangulation, and repeat inquiries. A total of 196 households participated in the exercise (39.8% of the total population). A total of 4,343 fields and their 1995-2005 crop contents were mapped (table 5.1). The data was digitalized using MS-access, Arc-view and Arc-info software, and stored at the International Potato Center's GIS-laboratory.

The evolution over a 30-year time-span (1975-2005) of sectoral fallow systems was investigated through participatory cartography and in-depth consultation through interviews and focus group meetings with community members older than 50 years of age. Former and contemporary sectoral fallow systems were mapped with community member and authorities through site visits and walks along boundaries. Georeferenced sectoral fallow systems were visualized using Arc-view and Arc-info software. Processes of change, management and adaptive innovation were documented building case studies for each of the research communities.

³ Generally the community assembly takes decisions concerning dates of planting and harvesting, access of newly founded families, etc. A special type of supervision is done by assembly-appointed guards in charge of supervising fields, preventing animals from entering fields, guarding against theft, levying fines, and performing practices to prevent damage from hails or frosts. These guards generally receive payment in kind and are known as inspectores (Chopcca) or varayoqs (Pongos) in Huancavelica, and maranis, arariwas, camayoqs, pachacas, campos or muyucamas in other parts of the indigenous Andes.

Sectoral fallowing systems are also known by other diverse regional names, including aisha, aynoqa(s), chutta(s), manda(s), muyuy(s), surt'i(s) or suerte(s), suyu(s), and turno(s); see Cahuana et al., 2002; De Haan, 2000; Erickson, 2000; Fernández, 1990; Godoy, 1988; Wiegers et al., 1999; Zimmerer, 1999, 2002.

Table 5.1: Sample sizes obtained with participatory cartography

Community	Transect		Sample Size (n)
		Households	Fields	Fields / household
Huayta Corral	North	28	558	19
Tupac Amaru	North	30	796	27
Villa Hermosa	Center	30	832	28
Pucara	Center	17	370	21
Dos de Mayo	Center east	20	364	18
Libertadores	Center east	30	655	22
Pongos Grande	South	20	414	21
Allato	South	21	354	17
TOTAL		196	4343	22

5.3 Results

5.3.1 Land-use tendencies

The total annual area dedicated to selected crop species, particularly potatoes, cereals, legumes and Andean root and tuber crops (ARTC's), increased steadily between 1995 and 2005 (table 5.2). Additionally, the total area of cultivated pasture and trees also expanded. The total potato cropping area increased by 63% between 1995 and 2005. The 88% areal increase of cereals particularly involved barley (Hordeum vulgare) while the 242% areal increase of legumes was spearheaded by tarwi (Lupinus mutabilis) and to a lesser extent fababeans (Vicia faba). The total area dedicated to ARTC's had grown spectacularly with an areal increase of 1362%. Increased market demand for maca (Lepidium meyenii) was the main driver behind this expansion. Forestations with eucalyptus (Eucalyptus globulus), especially on eroded soils, increased considerably (352%) and a similar tendency was also notable for cultivated pasture, particular oats (Avena sativa), with a total increase in area of 342%. This gradual but steady expansion of the before mentioned species was possible because of reduced fallow and the incorporation of previously uncultivated native pasture lands (table 5.2). The later implies a gradual expansion of the agricultural frontier towards higher altitudes where soils were previously untilled. Intensified land use allows for fewer years for land to recover fertility. Indeed, growing areas of barley, a crop well adapted to poor soils, and trees suggest that the overall soil fertility may be declining.

The areal dynamics of the potato crop is characterized by a more or less stable area dedicated to native-floury and native-bitter cultivars, and a steady increase of the total area dedicated to improved cultivars (table 5.3). Native-floury cultivars proportionally occupied most of the total potato cropping area: 72.7% in 1995 and 64.5% in 2005. A sharp increase in the area of native-floury cultivars can be observed for 2005. The expansion of improved cultivars was considerable with an overall areal increase of 182%.

Table 5.2: Tendencies for crop areal distribution in 8 communities (1995-2005; n= 1961/43432)

Field content				Cropp	ing Are	a / Year -	- Hectai	es			
	95	96	97	98	99	00	01	02	03	04	05
Potato	71.8	81.7	90.2	81.2	93.5	97.2	95.4	83.6	95.2	91.3	117.1
Cereals	47.8	55.5	67.5	73.5	71.1	74.5	79.8	80.3	70.0	79.2	89.8
Legumes	11.0	12.0	18.5	17.5	20.8	24.1	17.8	21.8	19.1	24.3	37.6
Vegetables	0.2	0.4	0.6	0.5	0.6	1.0	1.4	1.7	1.3	1.1	1.0
ARTC's (*)	2.9	5.5	4.8	7.9	8.2	13.9	14.6	18.7	20.2	33.3	42.4
Cult. pasture	6.9	5.7	5.8	7.0	7.1	9.5	12.4	13.6	17.1	24.7	30.5
Forestry (trees) Fallow land Native pastures Others (**)	2.3	2.6	2.7	3.1	3.1	3.4	4.5	6.4	7.2	8.2	10.4
	441.9	426.7	400.8	404.0	403.4	388.7	389.6	401.3	411.4	389.5	338.9
	222.1	216.0	214.2	210.5	197.5	193.1	190.7	178.0	163.6	149.2	133.3
	2.0	2.8	3.8	3.7	3.6	3.5	2.7	3.5	3.8	8.1	7.9

¹⁼ households; 2=fields; *= Andean root and tuber crops, dominated by maca (Lepidium meyenii); **= associated crops

Table 5.3: Tendencies for the areal distribution of potato cultivar categories in 8 communities (1995-2005; n= 196¹ / 4343²)

Field content				Cropp	ing Are	a / Year	– Hecta	res			
	95	96	97	98	99	00	01	02	03	04	05
Native-floury cvs Native-bitter cvs Improved cvs		15.2	54.5 11.9 23.8	50.7 11.8 18.7	54.8 12.7 26.0	60.3 10.5 26.4	61.7 12.3 21.4	47.6 9.8 26.2	56.3 8.3 30.6	54.8 7.6 28.9	75.5 9.7 31.9

¹⁼ households; 2=fields; cvs = cultivars

Comparison for specific potato cultivars shows that selected commercial cultivars have increased in area (table 5.4), particularly the improved cultivar Yungay (240%) and commercial native-floury cultivar Peruanita (512%). The cropping area dedicated to other cultivars has remained more or less stable between 1995 and 2005. The time series for the area dedicated to genetically diverse cultivar mixtures (chaqru) shows no evidence of replacement or decline. Although the area of chaqru fluctuated between 1995 and 2005, it had a general tendency to expand between 2002 and 2005.

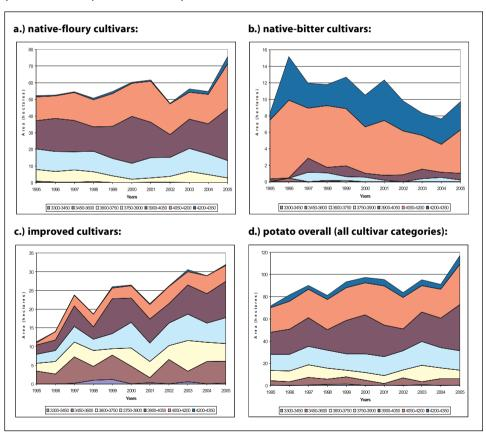
Table 5.4: Tendencies for the areal distribution of specific potato cultivars in 8 communities (1995-2005; n= 196¹)

Cultivar	Category				Crop	ping A	rea / Y	ear – H	ectares	;		
		95	96	97	98	99	00	01	02	03	04	05
'Peruanita'	Native-floury	1.7	2.5	0.9	2.4	3.3	4.8	7.8	7.0	8.7	9.6	10.4
'Runtus'	Native-floury	0.1	0.2	0.1	0.2	0.6	0.5	0.1	8.0	1.5	0.9	0.9
'Puqya'	Native-floury	1.2	0.9	2.6	2.3	1.7	1.3	1.8	0.3	1.2	1.2	2.0
'Camotillo'	Native-floury	1.9	3.2	2.0	2.0	3.0	3.6	4.1	2.3	2.8	2.9	3.4
Chaqru (*)	Native-floury	41.9	38.3	40.0	35.8	37.7	41.1	37.9	29.2	31.4	33.4	49.4
'Yuraq Siri'	Native-bitter	7.4	11.2	9.2	8.1	10.9	9.0	11.2	9.0	5.8	5.5	6.3
'Y. Manwa'	Native-bitter	0.6	3.1	2.5	3.5	1.8	1.3	1.1	0.8	1.5	1.9	2.6
'Canchan'	Improved	0.6	0.1	0.8	0.4	1.0	1.0	1.2	3.1	2.5	1.5	1.9
'Yungay'	Improved	6.2	7.0	15.1	10.5	15.9	15.6	10.6	14.5	18.9	17.6	21.1

¹⁼ households; * = complete cultivar mixtures

When mapping the yearly cropping area of potato and its 3 cultivar categories by altitudinal ranges of 150 meters it becomes evident that areas, especially of improved cultivars, are proportionally increasing more rapidly at high altitudes; particularly so between 3,900 and 4,350 meters above sea level (fig. 5.1). The overall potato cropping area increased by 63% between 1995 and 2005; yet, rates of increase were proportionally higher at increased altitudes: 110% between 3,900-4,050 m, 65% between 4,050-4,200 m, and 339% between 4,200-4,350 m. This rapid increase at high altitudes is particularly fueled by improved cultivars. The yearly proportion of native-floury cultivars by altitudinal belts has been relatively constant between 1995 and 2004 with a sharp areal increase between 3,900 and 4,350 m in 2005. In 2005 the total area of native-bitter cultivars was similar to 1995 with the notable difference that also native-bitter cultivars had proportionally gone up in altitude. Figure 5.1 clearly shows that improved cultivars have ample and native-bitter cultivars restricted altitudinal distribution patterns. The data also shows that there is considerable overlap between the altitudinal belts where the 3 cultivar categories are grown and that they are certainly not sharply separated by altitude.

Figure 5.1: Tendencies for total area planted with cultivar categories by altitudinal range $(150 \text{ m intervals}; n= 196^1 / 3514^2)$



^{1 =} households; 2 = fields containing potato

5.3.2 Rotation designs and intensity

Farmers in Huancavelica manage many different crop rotation designs involving the potato crop (table 5.5). A total of 84, 21 and 93 different rotation designs were recorded for native-floury, native-bitter and improved cultivars respectively. It is common practice to start cropping cycles with potato as a fallow breaker. Designs with grain crops are common for all cultivar categories. Between 54.6% and 61.8% of the fields, depending on the specific cultivar category, either included barley or oats after potato and before fallow.

Table 5.5: Most frequent rotation designs by cultivar category

Native-floury cultiv (n=1531¹)	ars	Native-bitter culti (n=314¹)	vars	Improved cultiva (n=656¹)	nrs
Rotation designs	%	Rotation designs	%	Rotation designs	%
F-NFC-BA-F	41.0	F-NBC-OA-F	39.5	F-IC-BA-F	40.1
F-NFC-OA-F	13.6	F-NBC-BA-F	22.3	F-IC-BA-BA-F	14.9
F-NFC-F	8.6	F-NBC-F	20.4	F-IC-FB-BA-F	7.8
F-NFC-FB-F	4.4	F-NBC-OA-OA-F	4.5	F-IC-F	7.6
F-NFC-BA-BA-F	3.2	F-NBC-NBC-F	2.2	F-IC-FB-F	3.8
F-NFC-FB-BA-F	2.5	F-NBC-BA-OA-F	1.9	F-IC-OA-F	3.0
F-NFC-NFC-F	1.8	F-NBC-MA-F	1.6	F-IC-BA-FB-F	1.5
F-NFC-MA-F	1.7	F-OA-NBC-F	1.0	F-IC-BA-OA-F	0.9
F-NFC-BA-FB-F	1.5	F-NBC-OA-BA-F	1.0	F-IC-MA-F	0.9
F-NFC-BA-OA-F	1.3	F-OA-MA-NBC-F	0.6	F-BA-IC-F	0.8
F-NFC-BA-TA-F	1.3	F-NBC-BA-BA-OA-F	0.6	F-IC-BA-FB-BA-F	0.8
Others	19.1	Others	4.4	Others	17.9

^{1 =} fields; BA= barley; F= fallow, FB= fababeans; IC= improved cultivars (potato); MA= maca (Lepidium meyenii); NBC= native-bitter cultivars (potato); NFC= native-floury cultivars (potato); OA= oats; TA= tarwi (Lupinus mutabilis)

Table 5.6 provides and overview of fallowing rates⁵ by altitudinal range and cultivar category for all mapped fields containing potato (n=3514). The overall average fallowing rate for the potato crop in Huancavelica is 0.63, meaning that fields generally lay fallow for 6.3 years within a 10 year period (3.7 years of cultivation). Potato cropping regimes are more extensive at high altitudes as fallowing rates gradually increase. Fields containing improved cultivars have relatively low fallowing rates and are consequently cultivated more intensively compared to fields containing native-floury or native-bitter cultivars. Native-bitter cultivars are managed extensively and have high average fallowing rates compared to the other cultivar categories. Overall fallowing rates for potato also vary between communities with a minimum of 0.59 for Villa Hermosa and maximum of 0.70 for Pongos Grande. Villa Hermosa is increasingly densely populated and arable land per inhabitant is scarce while rotations in Pongos Grande are still defined by community authorities following a sectoral fallow circuit.

Most fields, independent of their altitudinal range, were exclusively dedicated to cropping sequences containing a single potato cultivar category (fig. 5.2 and 5.3). Overall, only 14.5% of fields had non-exclusive rotation sequences for the eleven-year period; that's to say these fields at different moments in time contained more than one of the potato cultivar categories. Depending on the altitudinal range, non-exclusivity for cultivar categories by field fluctuated between a minimum of 1.3% (3,451-3,600 m) and maximum of 22.2% (4,051-4,200 m). So, farmers

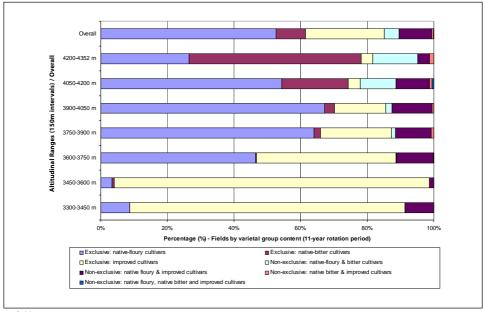
⁵ F.R.= $\sum Yf/(\sum Yf + \sum Yc)$; F.R.=fallowing rate, Yf=years under fallow, Yc=years under cultivation.

predominantly dedicate fields exclusively to one of the three cultivar categories with increased rates of non-exclusivity at altitudes between 4,051 and 4,350 meter above sea level. This, in combination with the fact that farmers also manage exclusivity by altitudinal range, i.e. with more field-specific rotation sequences exclusively dedicated to improved cultivars at low altitudes and native-floury cultivars at high altitudes, indicates that farmers consciously manage field content by cultivar category.

Table 5.6: Fallowing rates for potato by altitudinal range and cultivar category (n=3514)

		Fallowi	ng Rates	
	Average	SD (±)	Minimum	Maximum
Potato overall: 3,300-3,450 m	0.56	0.18	0.09	0.82
Potato overall: 3,450-3,600 m	0.61	0.14	0.09	0.91
Potato overall: 3,600-3,750 m	0.57	0.22	0	0.91
Potato overall: 3,750-3,900 m	0.61	0.19	0	0.91
Potato overall: 3,900-4,050 m	0.65	0.16	0	0.91
Potato overall: 4,050-4,200 m	0.66	0.15	0	0.91
Potato overall: 4,200-4,350 m	0.75	0.14	0.27	0.91
Potato: overall	0.63	0.17	0	0.91
Potato: floury cultivars	0.66	0.16	0	0.91
Potato: bitter cultivars	0.72	0.13	0.27	0.91
Potato: improved cultivars	0.59	0.20	0	0.91

Figure 5.2: Fields and their cultivar category content for an 11-year rotation sequence - exclusivity and non-exclusivity for cultivar category content by altitudinal range (n=35141)



^{1 =} fields containing potato

Figure 5.3: Fields and their cultivar category content for an 11-year rotation sequence - exclusivity / non-exclusivity profile map for the community of Tupac Amaru

5.3.3 Sectoral fallow systems

In 1975 all of the present-day research communities maintained sectoral fallow systems (*laymis*) with circuits consisting of 5 to 11 sectors. Communities such as Tupac Amaru, Dos de Mayo, Libertadores and Pongos Grande did not yet exist; at the time they were part of larger mother communities. Without exception, in each of the communities, mixed native potato cultivars were employed as fallow-breakers (table 5.7). Therefore sectors cropped immediately after prolonged fallow were "diversity hotspots" with all families planting their mixed cultivar stands (*chaqru*) predominantly in a single *laymi* sector. Thirty years later, in 2005, only one of the communities (Pongos Grande) maintains a sectoral fallow circuit consisting of 7 consecutive sectors and 1 flexible sector. The traditional annual communally-driven concentration of mixed cultivars in geographically delimited sectors shifted to patchier distribution patterns characterized by household decision-making.

The gradual disintegration of *laymis* was fueled by diverse socioeconomic changes, including population growth, separation from larger mother communities, tendencies favoring individualistic household-based management practices and a breakdown of communal decision-making structures. In all communities the process was the result of a combination of causes; each specific case was unique in its own. The communities of Tupac Amaru and Libertadores didn't adopt a new independent sectoral fallow system when they separated from their original mother communities (see box 5.1).

Table 5.7: Characteristics of the 1975 sectoral fallow systems and their posterior abandonment

Community	No. sectors (1975)	Rotation design (1975)	Year of definite abandonment	Selected causes of abandonment
Huayta Corral	5	F-NP-BA1-F	1995	Population growth
Tupac Amaru	11	F-NP-BA-F	1976	Separation from mother community
Villa Hermosa	10	F-NP-BA ² -F	1985 -1988 a	Migration, rural violence
Pucara	8	F-NP-BA ² -FB ¹ -F	1990 a	Migration, rural violence
Dos de Mayo	9	F-NP-BA-F	1997	Population growth, separation from mother community
Libertadores (*)	-	n.a.	n.a.	n.a.
Pongos Grande	8	F-NP- BA2-F	**	n.a.
Allato	8	F-NP-BA ² -F	1983	Population growth

 $F = fallow; NP = native potatoes; BA = barley; FB = fababeans; ^1 = optional (in some sectors); ^2 = sometimes altered with wheat, oats, olluco or fababeans (optional); ^a = flexible (non-sectoral) communal system property regime maintained to date; * = community was only founded in 1992 and its territory previously belonged to two different mother communities; ** = sectoral fallow system is maintained till date; n.a. = not applicable$

Box 5.1: The case of the abandonment of Tupac Amaru's sectoral fallow system

The territory of the present-day community of Tupac Amaru occupies what used to be a single sector of a *laymi* circuit with a total of 11 sectors. The *laymi* sector used to be called Itaña Ccasa, meaning "stinging-nettle place", referring to the abundance of this species (*Cajophora* spp.). Before the land reforms initiated by the military government of General Juan Velasco Alvarado (1968-1975) the present-day community of Tupac Amaru was part of the hacienda "Santa Cruz de Esperanza" belonging to the *hacendado* family Loret de Mola. The hacienda managed the *laymi* circuit using the local families as a free source of labor. The rotation design started with native potatoes (year 1) followed by barley (year 2) and nine years of fallow. Native-bitter cultivars for *chuño* would be cultivated in a highalitude sub-sector of a *laymi* sector while native-floury cultivars would be grown in a lower sub-sector. Local families were allowed to cultivate the steep and rocky sub-sectors within a *laymi* sector; fields would be assigned by the hacienda management.

After the land reforms Tupac Amaru became part of a state run cooperative (SAIS;*) which covered the ex-hacienda territory and maintained the *laymi* system. Frictions between different settlements were common during the initial period after the land reforms, but it was only in 1976, after the fall of the Velasco government, that Tupac Amaru became an independent community. Tupac Amaru claimed the territory of the Itaña Ccasa *laymi* sector, abandoning the wider *laymi* circuit which had included sectors that were distant from the newly formed community, dividing the land between local families wishing to reside in the new community. Nowadays fields are managed by individual households whom exercise autonomous decision-making over their property. Permanent pasture lands are still communally managed. The community also maintains three sectors which are cropped communally by means of *faenas* (communal working parties). Funds obtained through the sales of harvests from these communal fields are used by the community for the provision and maintenance of public services.

Source: interviews and focus groups 2004-2005; * = Sociedad Agraria de Interés Social, literally meaning "Agrarian Society of Social Interest" this was the main type of state cooperative installed in the Peruvian Andes between 1968 and 1975 (see Guillet, 1974, 1979; Long and Roberts, 1979)

The community of Dos de Mayo did establish a new laymi circuit when it got independent, but limited field space, reduced fallows and an increased population size caused the new system to be abandoned soon after the community gained autonomy in 1995. Population growth in Huayta Corral and Allato in combination with the desire of young families to increasingly invest resources in more intensive agricultural practices requiring individual usufruct rights triggered the abandonment of sectoral fallow systems. In Villa Hermosa and Allato young males, potential recruits for the army and the shining path, migrated to cities during the late 1980's. Remaining households from both communities clustered together, often along family ties, for increased security. Distanced laymi circuits were abandoned and when peace was reestablished rotations collectively managed by groups of families on communal land remained. Nowadays these communal areas do not follow a clear inter-sectoral rotation; in practice each area is treated as an independent unit.

Sectoral fallowing survived in the community Pongos Grande (box 5.2; fig. 5.4 and 5.5). Currently the community manages eight sectors: seven in a sectoral system and one flexibly (table 5.8). The adoption of several innovations was essential for the survival of the sectoral fallow system. These innovations were a response of the community to market demands and population growth. One of the innovations consists of more flexible crop compositions, especially for second year cropping cycles (table 5.8). Potato is still the common fallow-breaker to initiate the cropping cycle (year 1). However, stands of mixed native cultivars are nowadays accompanied by improved cultivars. The later have become predominant in the lower altitude sectors of Carca Sunto, Habas Huaycco and Pampaway. Depending on the specific laymi sector, second year crop choices are currently less strict and can include barley, oats, fababeans, olluco and peas. Only the high altitude laymi sectors of Checchi Huaccta, Lima Ccocha, Totora Ccocha and Suytu Rumi predominantly maintain the more traditional sequence of native potatoes, barley and fallow.

Box 5.2: The case of the survival of Pongos Grande's sectoral fallow system

The present-day community of Pongos Grande (*), founded in 1993, was part of a hacienda owned by the landowner Eduardo Larrauri and his four children before Peru's land reforms. A the time of the hacienda, before the year 1969, Pongos Grande hosted 6 sectors of a laymi circuit with a total of 11 sectors; five sectors were part of the neighboring community of Tuco. The 6 sectors within Pongos Grande's territory, in order of their rotation sequence, were: a. Carca Sunto, b. Totora Ccocha, c. Limacc, d. Pucaccocha, e. Tambo Huaccta, f. Pampawaya. This sectoral fallow system was managed by the hacienda owner and his capataz (**). The peasant households of Pongos Grande had to plant and maintain the crops for the hacienda. These were generally planted on the best soils. The four sectors Carca Sunto, Totora Ccocha, Limacc and Pucaccocha were only used for a single cropping cycle with native potatoes followed by ten years of fallow. The two sectors Tambo Huaccta and Pampawaya were cropped with potato (year 1), barley or olluco (year2), followed by nine years of fallow. The hacienda used the fallowing period to pasture livestock, while local households were allowed to cultivate temporarily assigned plots within a laymi sector and permanently assigned plots that had to be fenced in order to prevent the haciendaowned cattle from doing damage.

After the land reforms Pongos Grande became part of the community and district of Ccochaccasa and a state promoted cooperative: SAIS Huancavelica. The previous hacienda *laymi* sectors became available for cultivation by local households and a new *laymi* circuit was defined excluding the sectors previously belonging to the community of Tuco and with two additional sectors within the territory belonging to Pongos. The new *laymi* system had 8 sectors: a. *Carca Sunto*, b. *Totora Ccocha*, c. *Suytu Rumi*, d. *Lima Ccocha*, e. *Checchi Huaccta*, f. *Tambo Huaccta*, g. *Habas Huaycco*, h. *Pampaway*. The rotation design in 1975 would start with native-floury potato cultivars (year 1) followed by barley and/or olluco (year 2) and 6 years of fallow. Before June 1993 all community members (*comuneros*) from the bigger community of Ccochaccasa had access to this *laymi* circuit. Yet, after separation from Ccochaccasa, a consequence of population growth and desire for independence, the *laymi* circuit only remained accessible for *comuneros* from Pongos Grande. The 8-sector *laymi* circuit, with modifications, is presently still maintained by the community of Pongos Grande.

Source: interviews and focus groups 2004-2005; * = Pongos derives from the term *pongo*, a common name for a servant working directly and obligatorily for the hacienda owner without salary or legal rights; ** = supervisor of the work to be delivered by common peasants for the hacienda

Figure 5.4: Laymi sectors of the neighboring communities of Pongos Grande and Allato -1975

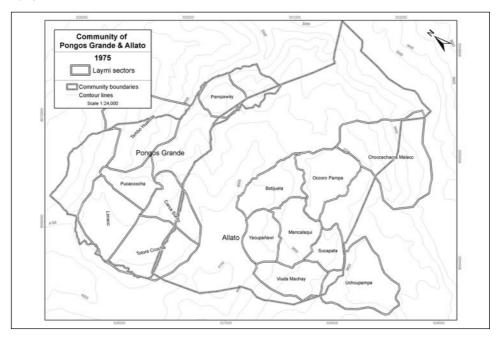
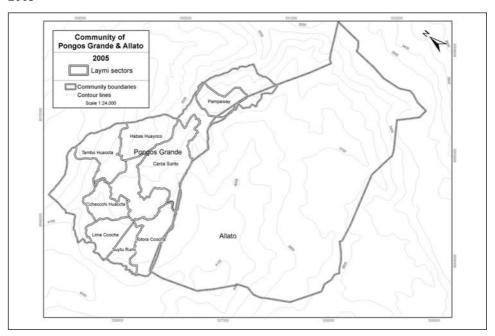


Figure 5.5: Laymi sectors of the neighboring communities of Pongos Grande and Allato -2005



A second innovation allows family-assigned fields within each *laymi* sector to be excluded from communal decision-making and rotation design if these are fenced. This innovation has been inspired by the former hacienda system of family usufruct for assigned fenced plots (box 5.2). Families are increasingly withdrawing fields from the *laymi* system by fencing their fields, especially in the fertile low altitude sector of *Carca Sunto*. This allows for the intensification of family cropping schemes and reduced fallow periods. A negative side effect has been the gradual reduction of fallow pastures, resulting in overgrazing.

A third innovation involves the adaptation of sectoral rotation designs to local knowledge about soil fertility and relative distance from the community's nucleus. Such is the case for the *laymi* sector of *Pampaway* which is a low-altitude and distant sector characterized by low soil fertility and a consequent need for longer fallowing periods. The sector is currently excluded from the sectoral rotation sequence and only assigned for cultivation when considered sufficiently fertile. The sector was assigned for cultivation in 2006 after a fifteen-year fallow period.

Table 5.8: Sectors, crops and fallow periods of Pongos Grande's current sectoral fallow system

Sequence	Sector		Rotation design	
		Year 1	Year 2	Fallow period
1 2 3 4 5 6 7	Carca Sunto Totora Ccocha Suytu Rumi Lima Ccocha Checchi Huaccta Tambo Huaccta Habas Huaycco Pampaway	hybrid and native potato native potato native potato native potato native potato native potato hybrid and native potato hybrid and native potato	barley / olluco / fababeans / peas barley barley barley barley barley / oats barley / fababeans barley / olluco / fababeans / peas	5 years 5 years 5 years 5 year 5 years 5 years 5 years flexible

Source: participatory mapping, interviews and focus groups 2004-2005

5.4 Discussion and conclusions

Contemporary potato land use in the department of Huancavelica, central Peru, is highly dynamic and diverse changes were identified concerning land use tendencies, rotation designs and their intensity, and the fate of sectoral fallow systems. It is clear that these changes affect the mediumto long-term spatial arrangements of potato infraspecific diversity. However, it is harder to establish whether or not these changes will eventually be negative or positive for long-term sustainable conservation. Effects will most likely be indirect rather than result in a straightforward "wipe-out" of genetic diversity. Continued land use change in the Andes is a historical phenomenon; yet, farmers have often been able to establish new adaptive management regimes that are able to reestablish a new equilibrium between changing socio-economic environments and the maintenance of cultivar diversity. It remains important to learn from land use change and reflect upon the possible consequences for *in-situ* conservation.

Land use tendencies of the potato crop are characterized by a fast growing area of improved cultivars and a more or less stable area dedicated to native-floury and native-bitter cultivars. The increase of the area of improved cultivars is the likely result of multiple factors, including the ready availability of seed through markets or donations, comparative advantages such as earliness and partial resistance to late blight, constant market demand, their usefulness for traditional

processes such as freeze-drying (case of the Yungay cultivar), among others. Areas of improved cultivars are proportionally growing fastest at high altitudes between 3,900 and 4,350 meters above sea level. Areas of genetically diverse native cultivars mixtures (chagru) have remained relatively contact between 1995 and 2005. Indeed, there is no evidence to suggest a straightforward replacement of one cultivar category by another. Rather, reduced fallow periods for existing fields and the gradual incorporating of high-altitude virgin pasture lands sustain areal growth. The proportionally rapid areal expansion at high-altitudes is a consequence of human population growth. The cultivation of these new areas, especially those located above 4,000 m of altitude, imply high levels of production risk from frost, drought and hail.

Predominant potato-grain based rotation designs in Huancavelica still allow for significant periods of fallow even though the overall annual proportion of land under fallow is steadily decreasing. Human population growth and consequent increased demand for land to be cultivated is an important driver of this trend. Fields containing improved cultivars are more intensively cropped compared to fields containing native-floury or native-bitter cultivars. Results of this research also show that fallowing rates increase by altitude, reaffirming Godoy's (1984) observation that agricultural intensification is inversely related to altitude. The intensification of rotations resulting in reduced fallow periods of land already under cultivation is one of few options highland communities have to expand the annual area under cultivation. This does not necessarily affect potato genetic diversity positively or negatively. However, there is a limit to the intensity of crop rotations and carrying capacity of the land. If this limit is passed biotic and abiotic stress may eventually affect the *in-situ* conservation of diverse potato genetic resources. Indeed, it is well known that reduced fallows may imply a gradual reduction of overall soil fertility and increased pest or disease incidence.

Inquiry into the fate of well-know "hot-spots" of potato genetic diversity or sectoral fallow systems provides mixed lessons. With the exception of a single laymi circuit being maintained in the community of Pongos Grande, sectoral fallow systems have gradually disintegrated and been abandoned. As a consequence the spatial distribution of potato genetic diversity within the agricultural landscape has become patchier with cultivar diversity increasingly being unevenly distributed across the community territory rather than concentrated within a single laymi sector. This in itself does not necessarily imply a risk for potato genetic diversity. Again, long term sustainable conservation is put under increased pressure through indirect effects, likely including the higher incidence of pests and depletion of soil fertility. It has been suggested that communal property regimes impede private investment in agricultural land (Cotlear, 1989). However, results of this research show that innovations within sectoral fallow systems do potentially allow for increased household investment and intensified management.



Farmer seed systems and infraspecific diversity of potato in Peru's central Highlands

Stef de Haan¹, Conny Almekinders², Graham Thiele¹ and Maria Scurrah^{1,3}

- ¹ International Potato Center (CIP), Avenida La Molina 1895, Lima 12, Peru, s.dehaan@cgiar.org
- ${}^2\textbf{Technology} \& \textbf{Agrarian Development}, \textbf{Wageningen University and Research Centre}, \textbf{Hollandseweg 1,6706KN Wageningen}, \textbf{the Netherlandseweg 1,$ ³ Grupo Yanapai, Huancayo, Peru

Key words: seed storage, seed health, seed procurement, markets, biodiversity seed fairs, seed stress, genetic diversity, Huancavelica

Abstract

This paper investigates the relation between selected farmer seed system components (storage, health and procurement) and infraspecific diversity of potato in the department of Huancavelica, Peru. Procurement behavior of farmers and the role of farmer-to-farmer exchange, markets and seed fairs after normal and frost stressed years are compared. The study applied a range of research methods, including surveys and sampling exercises. Diverse potato cultivars, belonging to one of three cultivar categories, are managed unevenly within the overall seed system. Potato seed stores contain different seed lots, reflecting the rationales underlying management of cultivar diversity at the field level and the overall structure of infraspecific diversity. The potato viruses PMTV, PLRV and PVY are of limited importance while APMoV and PVX pose a threat to seed health.

During normal years seed acquisitions of native cultivars are characterized by transactions involving small quantities, few cultivars, few events of exchange, and seed flows over short distances. Most households exclusively use home produced seed of native cultivars. Communities where research was conducted are net seed exporters of native cultivars rather than importers. Uncommon native cultivars are exchanged infrequently and only few farmers provide them. The capacity of the farmer seed system to annually widely supply and distribute infraspecific diversity is limited. Yet, the farmer seed system is efficient at maintaining overall infraspecific diversity. Regular markets have a decentralized capacity to supply and widely distribute seed of selected cultivars. Frequencies of seed exchange at biodiversity seed fairs are low and involve small quantities of a few uncommon cultivars. The resilience of the farmer seed system to cope with severe regional seed stress (scarcity) is insufficient to be able to restore volumes and cultivar portfolios within a short period of time.

6.1 Introduction

6.1.1 Farmer seed systems and infraspecific diversity

Seed systems are an interrelated combination of components involving diverse actors (farmers and organizations), production systems (planting materials, management options and storage), processes (distribution and access) and institutions (regulatory frameworks and informal rules). Farmer seed systems, also commonly referred to as informal, local or traditional seed systems, are particularly important for smallholder and poor farmers (Louwaars, 2007). In the Andean countries over 95% of the potatoes grown originate from farmer seed systems (Ezeta, 2001). In Peru it is legally impossible to produce formal seed of the majority of native cultivars as these are not registered, and therefore not recognized, under the national seed law (MINAG and SENASA, 2004). Potato cultivar diversity is almost exclusively maintained through seed systems outside the formal regulation.

Farmer seed systems are potentially characterized by high levels of infraspecific diversity (Almekinders and Louwaars, 1999), mechanisms of provision embedded in social networks (Badstue, 2006; Badstue et al., 2002; Tripp, 2001), resilience to withstand extreme events (Sperling, 2001; Sperling et al., 2008), effectiveness at selection and diffusion of new cultivars (Aw-Hassan et al., 2008; Jones et al., 2001), wide distribution patterns (Thiele, 1999), and acceptable seed quality (Bertschinger, 1992). However, dynamic farmer seed systems typically also have shortcomings and not all farmers follow best local practices (Thiele, 1999).

Understanding the nature and operations of seed systems is central to the maintenance of diversity on-farm (Hodgkin and Jarvis, 2004). Farmer seed systems can be conceived as an overlay of infraspecific diversity determining its temporal and spatial patterning (De Haan and Thiele, 2004). In chapter 2 it was shown that farmers in Huancavelica maintain high levels of genetic diversity within the six cultivated potato species that are commonly grown in the region. Infraspecific diversity, or genetic diversity within the botanical species, is represented by an array of distinct cultivars. Individual households in Huancavelica maintain up to 160 unique potato cultivars.

This chapter reports the functioning of the farmer seed system in relation to infraspecific diversity in the potato's center of origin. Can the seed system be considered a uniform system or can different subsystems be distinguished for the three potato cultivar categories? An understanding of these differences is particularly relevant for *in-situ* conservation of infraspecific diversity. This study looks at storage management of diverse potato cultivars, virus infection within biodiverse seed stocks and seed procurement as components that characterize possible subsystems. In addition, the study analyzed the impact of climate fluctuations in the form of out-of-season frosts on cultivar loss and seed procurement after seed stress (scarcity).

6.1.2 Storage of infraspecific diversity

While several studies looked at in-field diversity management of potato diversity, little is known about seed storage management in relation to the diverse potato cultivar stocks maintained by farmers. Seed tubers are normally kept in one or two seemingly uniform storage facilities (Egúsquiza, 2000). But it is not known how seed stores are internally organized and how this relates to the overall cultivar diversity farmers plant. Differential management and end-uses of specific cultivars or mixtures partially drive the field separation of cultivars (chapter 4). How are diversity-rich farmer seed stores organized? Does the separate storage of potato cultivars reflect rationales behind the differentiated management of diversity at the field level or vice versa?

6.1.3 Seed health

Next to storage management, seed health was studied. It is one of the aspects of Andean potato seed systems that are debated (see Thiele, 1999). Some consider it as being remarkably well

performing; others claim the contrary. In reality this aspect is little studied and hardly any data is available to support any general statement on the seed health in Andean potato seed systems. Potato seed health refers to the phytosanitary status of seed tubers, and includes the presence of viruses, fungi and bacteria. Viruses are generally seed-transmitted, therefore potentially affecting potato seed quality within farmer seed systems. Viruses are commonly considered to pose a particularly serious threat to seed health because of their potential detrimental impact on yield, wide distribution patterns and "hidden" nature (Salazar, 1997). APMoV (Andean Potato Mottle Virus), Potato Leafroll Virus (PLRV), Potato Mop-Top Virus (PMTV), Potato Virus Y (PVY) and Potato Virus X (PVX) are among the most important virus diseases affecting potato in Peru (CIP, 1996; Loebenstein *et al.*, 2001). APMoV is transmitted by *Diabrotica* leaf beetles, PLRV and PVY by aphids, PMTV by *Spongospora subterranea* and PVX mechanically (Bonierbale *et al.*, 2007; CIP, 1996; Franc and Banttari, 2001; Robert and Bourdin, 2001).

Bertschinger *et al.* (1990) encountered overall high virus infection rates in farmers' seed in the Peruvian central and southern highlands. Yet, at altitudes above 3,500 m degeneration rates are reportedly slow allowing farmers to maintain their own seed with little loss of quality and need to frequently renew seed stocks (Scheidegger *et al.*,1989). Andean farmers in some regions are known to recognize and manage the effects of virus infection, for example by planting degenerated seed at high altitudes for "refreshment" or by seeking new disease-free seed from potato specialists in nearby uplands (Bertschinger, 1992; Zimmerer, 1991c). So, are viruses likely to limit potato seed health of native cultivars in Huancavelica? And if so, which viruses are most prominently present?

6.1.4 Seed exchange

Seed exchange may be needed when home saved stocks do not balance a household's demand for seed in term of quantity, quality or cultivar content. In chapter 4 it was shown that, depending on the specific community, households in Huancavelica grow a yearly total potato area of 0.3 to 1.1 hectares. Considering that a minimum of 2,500 kg of seed is used to plant 1 hectare, farmers need an approximate total amount of 750 to 2,750 kg of seed. Most of this demand is for planting diverse native-floury cultivars (53.7%) followed by improved (28.4%) and native bitter cultivars (17.9%).

Farmer seed exchange generally pursues the renewal or replacement of potato seed stocks. Renewal is based on the perceived health and physiological benefits of using other seed stocks than the own. It can either be the acquisition of seed of cultivars already in stock or the incorporation of new cultivars. The response to cultivar or seed loss is defined as replacement. Loss of seed of particular cultivars and its replacement through exchange is a recurrent event (Zeven, 1999).

Potato seed flows are spatially determined routes of exchange (acquisition or provision) characterized by distance, volume, cultivar content, mechanism of exchange, source and destination. Seed flows generally cover limited distances (Thiele, 1999), but can cross international frontiers (Velásquez, 2002). Seed exchange can be farmer-to-farmer or arranged through organizations such as regular markets, biodiversity seed fairs, private or governmental agencies (NGO's, extension programs, companies). Exchange is often arranged through social networks (Richards, 2007). Such social fabrics can be based on prestige and recognition, patron-client links or functional reciprocity. While monetary exchange always involves sales, non-monetary exchange may include barter (*trueque*), payment in kind (*minka*) or presents (Ferraro, 2004; Mayer, 2002). Few detailed case studies on potato seed exchange in the Andes have differentiated between cultivar categories or specific cultivars. Is farmer seed exchange effective at providing infraspecfic diversity? Where and how do farmers exchange potato seed? Does this vary for each of the different cultivar categories? And how does this vary between normal years and years after crop failure?

Regular daily and weekly rural markets in the Andes are a key meeting point for farmers where seed, food, animals, tools and other products are exchanged. Regular markets have a long history throughout the Andes (Larson *et al.*, 1995); yet, little is known about their role in seed provision. Biodiversity seed fairs are a relatively recent phenomenon. Since the first biodiversity seed fairs were organized in the late 1980's the number of fairs organized by municipalities, governmental agencies and NGO's has increased throughout Peru (Scurrah *et al.*, 1999). Currently, well over fifty biodiversity seed fairs are annually organized throughout the department of Huancavelica alone. They are typically organized around various crops and competition is central in the events: those participants who bring the largest number of cultivars are given a prize. These seed fairs are supposed to enhance the exchange of diverse cultivars among participants and visitors (Tapia, 2000; Tapia and Rosas, 1993). Yet, it is not known whether biodiversity seed fairs accomplish what they were originally designed for. What are the roles of markets and seed fairs in terms of seed offered (diversity, quantities)? Do these roles vary for the different cultivar categories?

6.1.5 Seed stress and resilience

Seed stress (scarcity) can be defined as the lack of sufficient quantities of seed of the desired quality or cultivars. Seed stress can be localized or regional, acute or chronic and caused by biotic or abiotic factors. Potato seed stress in the Andes is generally localized, acute and caused by extreme weather events such as hail, frost or drought. On rare occasions acute seed stress may be a regional problem. Resilience refers to the farmer seed systems ability to overcome seed stress, ultimately leading to a new equilibrium of desired seed stocks. Potentially, farmer responses to seed stress are diverse. Conventional channels of seed provision may be approached, including other farmers, regular markets or biodiversity seed fairs. However, when seed stress is regional and severe, seed system interventions such as donations organized through government or development agencies may become increasingly important.

Remington *et al.* (2002) propose a framework for analyzing seed security with a farmer household's relative vulnerability being a result of seed availability, access, and utilization. Availability relates to the supply of seed at a particular location and time. Access refers to a farmer's socially-determined ability to obtain planting material through exchange. Utilization depends on seed health, physiological quality and genetic adaptability of a particular seed lot. Emergency interventions often assume that seed availability is the main problem after a severe shock, discounting the possibility that local channels can supply good quality seed (McGuire, 2007). Is the farmer seed system able to respond to severe shocks resulting in seed stress? What are the roles of farmer-to-farmer exchange, regular markets and biodiversity seed fairs in a context of seed stress? What are the characteristics of external interventions providing seed aid? How are seed availability, access and utilization affecting seed recovery?

6.2 Materials and methods

6.2.1 Sampling of seed lots

A variety of data collection methods was used in different selected localities (fig. 6.1). During 2004 and 2005 a sampling exercise was carried out in farmer seed stores in eight communities. These communities are positioned along a north-south transect through the department of Huancavelica (see chapter 1). The exercise was aimed at gaining insight into the internal organization of seed stores and how this relates to the maintenance of infraspecific diversity. A seed lot is a physically separated pile of seed potatoes within a seed store. All seed lots belonging to a total of 157 households (n=157) were sampled; this represented approximately 32% of the

population of the communities. Households were visited at random and a total of 772 seed lots were sampled. From each sample a total of 100 to 200 tubers were taken for identification of the general cultivar category (improved, native-floury or native-bitter) and specific cultivar composition of the sample (based on the number of tubers).

6.2.2 Incidence of potato viruses

Seed health, with particular emphasis on virus infection rates, was investigated by taking seed tuber samples from farmer's storage facilities. This was done in June 2005, a few weeks after the main harvest. A total of 22 households from the 8 communities provided seed tubers. A single seed tuber was taken randomly for each of the native cultivars farmer families had in stock. Improved cultivars were not included in this study. Households provided a minimum of 17 and a maximum of 158 cultivars (average of 60 cultivars / household; total of 1317 cultivars). ELISA tests (Enzyme-Linked Immunosorbent Assay) were conducted for the following viruses: APMoV (n=1317), PLRV (n=1317), PMTV (n=1317), PVY (n=1317) and PVX (n=610).

6.2.3 Survey of household seed exchange

A survey inquiring about 2003 and 2004 seed exchange (acquisition and provision) of native potato cultivars was conducted in 8 communities (n=125 households; approximately 25% of the total population). Improved cultivars were also not included in this particular survey. Acquisition refers to the purchase of seed while provision refers to the supply of seed. Each transaction was registered and detailed: cultivar composition, distance, volume, mechanism of exchange, source or destination. The 2002-2003 and 2003-2004 seasons were considered as "normal" production seasons by farmers: no severe regional events caused by drought, hail or frost had affected the potato crop.

6.2.4 Surveys of seed exchange at markets and fairs

In 2005, 9 regular markets in the department of Huancavelica were visited and 73 vendors surveyed (n=73; see appendix V). These markets were weekly and daily markets, normally under auspicion of the municipality authorities. The markets were selected on the basis of their regional recognized role as drivers of agricultural commerce. Individual transactions (n=183) involving seed provision during the 2005 dry season were detailed with vendors specifying cultivars and quantities sold. Additionally, between 2005 and 2006, 10 biodiversity seed fairs were visited and 76 participating farmers surveyed (n=76; see appendix VI). The surveys inquired about all cultivar categories (improved, native-floury, native-bitter) and specific seed exchange transactions were detailed.

6.2.5 Survey of seed procurement after a severe frost

On February the 17th 2007 a severe frost affected potato cropping areas in central Peru (Los, 2007). It was an extreme and unusual event and as a consequence acute regional food and seed shortages were imminent. The central government declared Huancavelica, among other departments, an emergency zone. This created a special situation in which regional governmental offices received the mandate and resources to provide seed and food to the affected communities. This shock to the seed system presented itself as a natural experiment to understand resilience. A large survey was conducted at the start of the 2007 - 2008 cropping season to characterize potato seed procurement after the extreme event. The survey involved households (n=280) from 10 communities from central Huancavelica: Villa Hermosa, Pucara, Chuñunapampa, Sotopampa, Ccasapata, Santa Rosa, Ccolpaccasa, Huachua, Chopccapampa and Limapampa (fig. 6.1).

75°0'W CONCEPCION CHUPACA HUANCAY TAYACAJA CHURCAMPA ACOBAMBA HUANCAVELICA ANGARAES Borders departments Borders provinces Index of methods applied Seed store sampling exercise (2004-2005) Seed health (virus) sampling exercise (2005) Survey seed exchange (2003-2004) Survey regular markets (2005)

Surveys biodiversity seed fairs (2005-2006) Survey seed exchange after frost (2007-2008)

Figure 6.1: Map of the localities where specific methods were applied

6.3 Results

6.3.1 Storage of infraspecific diversity

Potato seed stores in Huancavelica are physically separated buildings or rooms which either contain "trojes" or bags with seed. Households in Huancavelica manage an average of 4.9 different potato seed lots per household within their stores. Yet, considerable differences exist between households within and between communities for the total number of seed lots as well as for the number of seed lots of the different cultivars categories (table 6.1). While households in the community of Tupac Amaru managed an average of 3.5 seed lots their counterparts in Dos de Mayo managed 7.9 seed lots per household. Farmers from Dos de Mayo managed more seed lots of native-floury and native-bitter cultivars compared to the other communities while farmers from Pongos Grande managed more seed lots of improved cultivars. The majority of the households had seed lots of native-floury cultivars (93.0%), whereas 61.8 % and 35.0% of the households had seed lots of respectively improved and native-bitter cultivars. Further, more seed lots with native-floury cultivars (average 3.4) were stored by individual households compared to improved (average 1.9) and native-bitter cultivars (average 1.7). This clearly reflects the relative importance of the different cultivar categories. Few households managed up to a maximum of 15 separate seed lots in their stores. The maximum number of seed lots per household was generally higher for native-floury cultivars compared to the other categories.

In total 97 households managed 183 individual seed lots of improved cultivars containing 11 different cultivars. Without exception each individual lot contained one single cultivar (no mixtures were found). The improved cultivars *Yungay* and *Canchan* were the most abundant and represented 51.2% and 23.2% of the seed lots of improved cultivars. The improved cultivars *Mantaro* and *Renacimiento* were the least abundant and accounted for only 0.6% and 1.2% of seed lots. Other improved cultivars in the samples were *Perricholi, Amarilis, Mariva, Capiro, Liberteña, Revolución* and *Unica*.

Seed lots containing native-floury cultivars were most numerous; 496 individual seed lots belonging to 146 different households were sampled. Complete cultivar mixtures (*chaqru*) were encountered in 164 seed lots, representing 33.1% of the total number of native-floury cultivar seed lots sampled. A total of 97 different native-floury cultivars were encountered in 332 seed lots containing one single cultivar (66.9% of total sample size); 51 of these cultivars were only encountered once as single-cultivar seed lots. The native-floury cultivars *Peruanita* and *Ajo Suytu* were the most abundant and encountered respectively in 15.1% and 9.6% of the seed lots containing one single native-floury cultivar (n=332).

Only 55 households had seed lots of native-bitter cultivars in their stores. A total of 95 seed lots were found: 19 contained complete cultivar mixtures (*chaqru*) (20.0%) and 76 were single cultivar seed lots (80.0%). Four cultivars (*Qillu Manwa, Puka Qanchillu, Yuraq Qanchillu, Yuraq Waña*) were only encountered once as single-cultivar seed lots. The native-bitter cultivars *Yana Manwa* and *Yuraq Siri* were the most abundant and found in 43.4% and 36.8% of single cultivar seed lots of this category.

¹ Elevated wooden or adobe seed store bed containing seed tubers covered by straw (*Stipa ichu*).

Table 6.1: Number of seed lots kept in storage by individual households between harvest and planting

Sample size N¹ N²			1			Improved cultivars) Ned		/ars		Z	Native-floury cultivars	-110UL	y cuit	Nars		•	ומריגע		Native-bitter cuitivars	Vars
Z	e Av.	SD (±)		Min. Max.	Sample size		Av.	SD (±)	Min. Max.	lax.	Sample size		Av.	SD (±)	Min. Max.	Мах.	Sample size		Av.	SD N	Min. Max.
	<u> 2</u>				ź	ž					ž	Ž					ž	ž			
21	9 3.8	2.3	-	10	0	0				1	21	59	2.8	2.1	-	8	16	20	1.3	0.4	_
17	9 3.5	1.5	-	7	2	9	1.2	9.4	_	7	17	49	2.9	4.	_	9	4	4	1.0	0.0	_
20	1 3.9	2.6	-	6	4	. 22		8.0	_	3	14	40	2.9	1.9	-	7	8	19	2.1	8.0	_
21	3 4.5	2.5	-	12	19	32		2.7	-	3	18	41	2.3	2.0	-	6	Ξ	20	1.8	9.0	_
18	42 7.9	4.3	7	15	12	. 61	1.6	2.7	-	3	18	104	5.8	3.2	_	12	7	19	2.7	4.1	_
19	24 6.5	3.8	-	13	10			1.6	-	9	18	95	5.1	3.0	-	1	6	1	1.2	0.7	_
20	5.1	2.0	7	10	18	44		1.6	_	7	20	28	5.9	1.3	_	9	0	0	,	,	,
Allato 21 92	2 4.4	2.2	7	10	19	39	2.1	9.8	_	3	70	53	2.7	2.0	_	7	0	0	,	,	,
157	72 4.9	3.1	-	15	. 26	, 581	. 6:1	1.1	_	7	146	496	3.4	2.5	_	12	22	93	1.7	6.0	_

1 = households; 2 = seed lots

6.3.2 Seed health

The incidence of Andean Potato Mottle Virus (APMoV) in seed lots of native potato cultivars was moderately high with an overall average infection rate of 18.1%. Average infection rates in family seed stocks ranged from a minimum of 7.0% to a maximum of 30.0% (table 6.2). Notable differences between the 8 communities exist with average infection rates ranging from 9.5% (Huayta Corral) to 25.0% (Allato).

Table 6.2: Average rates of virus infection in seed stocks of selected farmer families

Farmer family	AP	MoV	PN	ΙΤV	PL	.RV	PVY		PVX	
	N¹	%	N¹	%	N¹	%	N¹	%	N¹	%
Fam. Quispe Flores	22	13.6	22	0	22	4.5	22	0	5	40.0
Fam. Curipaco Villalba	71	7.0	71	0	71	2.8	71	2.8	30	53.3
Fam. Cano Castillares	23	13.0	23	4.3	23	0	23	0	7	28.6
Fam. Huatarongo Mucha	36	13.9	36	0	36	0	36	0	9	77.8
Fam. Huamán Rojas	25	12.0	25	0	25	0	25	4.0	2	50.0
Fam. Ramos Pari	83	15.7	83	4.8	83	2.4	83	0	41	43.9
Fam. Ramos Cóndor	158	10.1	158	5.1	158	0.6	158	0	74	35.1
Fam. Ramos Matamoros	17	11.8	17	0	17	0	17	0	10	50.0
Fam. Huamán Matamoros	92	28.3	92	4.3	92	0	92	0	22	45.5
Fam. Paytan Mayhua	89	22.5	89	14.6	89	1.1	89	1.1	56	58.9
Fam. Paytan Ccantu	78	16.7	78	1.3	78	1.3	78	0	46	32.6
Fam. Quinto Matamoros	93	18.3	93	0	93	2.3	93	0	20	50.0
Fam. Palomino Carvajal	35	20.0	35	2.9	35	0	35	0	16	43.8
Fam. Cahuana Sedano	59	18.6	59	0	59	0	59	0	18	44.4
Fam. Raymundo Escobar	67	20.9	67	9.0	67	0	67	3.0	38	47.4
Fam. Raymundo Taipe	43	14.0	43	7.0	43	18.6	43	0	16	56.3
Fam. Escobar Raymundo	33	12.1	33	0	33	3.0	33	3.0	16	50.0
Fam. Montes Quispe	34	14.7	34	8.8	34	0	34	2.9	26	61.5
Fam. Velásquez Sánchez	103	25.2	103	6.8	103	1.0	103	1.0	55	50.9
Fam. Segama Velito	55	23.6	55	5.5	55	0	55	1.8	36	47.2
Fam. Janampa Rua	50	30.0	50	2.0	50	0	50	2.0	29	34.5
Fam. Janampa Martínez	51	21.6	51	5.9	51	0	51	0	38	55.3
Overall	1317	18.1	1317	4.4	1317	1.5	1317	8.0	610	47.0

¹ number of cultivars (equivalent to tubers as one tuber per cultivar was sampled randomly)

The overall average infection rate of Potato Mop-Top Virus (PMTV) was relatively low at 4.4%. Seed stocks of 8 out of 22 farmer families were completely free of PMTV. Yet, seed stocks of 14 out of 22 farmer families were infected with average infection rates in family seed stocks ranging from a minimum of 1.3% to a maximum of 14.6%. The community of Huayta Corral was found to be free of PMTV based on seed samples taken for each cultivar (n=116) from 3 of its conservationist farmer families. All other communities showed some presence of PMTV with average infection rates ranging from 0.5% (Dos de Mayo) to 8.2% (Libertadores).

As Potato Leafroll Virus (PLRV) is aphid transmitted one would expect minimal presence in Huancavelica where climate conditions are adverse for aphids due to altitude. Indeed, the overall average infection rate was only 1.5% and seed stocks of 12 out families were completely free of PLRV while seed stocks of 10 families were infected with average infection rates ranging from 0.6% to 18.6% per family. The communities of Tupac Amaru and Allato were found to be free of PLRV based on seed samples taken for each cultivar (n=217) from 5 of its conservationist farmer families. The other communities showed some presence of PLRV with average infection rates ranging from 0.8% (Pucara) to 7.3% (Libertadores).

Potato Virus Y (PVY) is also transmitted by aphids and perpetuated through infected tubers. The overall average infection rate was very low (0.8%) and seed stocks of 13 out of 22 farmer families were completely free of PVY. Seed stocks of the other families were infected with average infection rates ranging between 1.0% and 4.0% per family. The communities of Villa Hermosa and Dos de Mayo were found to be free of PVY based on seed samples taken for each cultivar (n=445) from 6 of its conservationist farmer families. The other communities showed some presence of PVY with infection rates ranging from 0.4% (Pucara) to 1.8% (Libertadores and Pongos Grande).

The incidence of the mechanically transmitted Potato Virus X (PVX) was severe with an overall average infection rate of 47.0%. Average infection rates in family seed stocks fluctuated between 28.6% (minimum) to 77.8% (maximum) while average infection rates at the community level ranged from 39.2% (Villa Hermosa) to 72.7% (Tupac Amaru).

6.3.3 Seed exchange

Exchange during normal years

Of the farmers (n=124) interviewed about exchange of seed of native cultivars (both native floury and native bitter), 41.1 % indicated to use home-produced seed of native potato cultivars as normal practice. Households acquiring seed from elsewhere do so to add seed to their home saved stocks. Complete renewal of seed stocks is uncommon, even of single cultivars. The frequencies of partial seed stock renewal vary among farmers: 18.5% of the farmers renew part of their seed stock yearly, 17.7% every two years, 8.9% every three years, and 12.6% every four to six years. The proportion of households having acquired and provided seed of native cultivars in 2003 and 2004 varied considerably between communities and years (table 6.3).

More households provided (42.4 - 52.8%) rather than acquired (21.0 - 29.6%) seed of native cultivars during both years of inquiry (table 6.3). For those households exchanging seed, the number of annual transactions involving provision was always higher compared to events involving acquisition. Most households acquiring seed did so only once a year (84.9%); only few households were involved in two (13.7%) or three (1.5%) annual transactions to acquire seed. While most households providing seed of native cultivars were only involved in a single annual transaction of provision (59.9%), a comparatively high proportion of households was involved in two (29.6%), three (8.8%) or four (1.8%) transactions. Farmers look for seed of new (60.3%) or lost (41.1%) native cultivars, rather than for common cultivars already in stock (19.1%) when they acquire seed. Yet, when it comes to provision, 67.6% of farmers provide common rather than uncommon cultivars.

Table 6.3: Percentages of households having acquired / provided seed of native cultivars (n=125)

Community	N	200	3	2004		
		Acquired (%)	Provided (%)	Acquired (%)	Provided (%)	
Huayta Corral	24	12.5	16.7	41.7	50.0	
Tupac Amaru	16	31.3	25.0	12.5	43.8	
Villa Hermosa	22	27.3	36.4	27.3	40.9	
Pucara	9	22.2	66.7	22.2	66.7	
Dos de Mayo	12	50.0	75.0	50.0	66.7	
Libertadores	16	6.7	37.5	25.0	37.5	
Pongos Grande	14	0.0	78.6	21.4	78.6	
Allato	12	25.0	41.7	33.3	58.3	
Overall	125	21.0	42.4	29.6	52.8	

The quantities of seed acquired were relatively small with an average of 25.3 and 69.5 kg per household for 2003 and 2004 respectively (table 6.4). Depending on the community this represents a minimum of 0.8% and a maximum of 7.7% of the annual household need for seed. Between 86.2% (2003) to 96.2% (2004) of the acquisitions of native cultivars involved less than 100 kg. Quantities of seed provided were higher than those acquired, with an average of 372.7 and 489.0 kg per household for 2003 and 2004 respectively. Between 43.2% (2003) and 54.3% (2004) of the seed provisions of native cultivars involved more than 100 kg.

Table 6.4: Quantities of seed of native cultivars acquired and provided by households

Year	Flow	N	Dis	Distribution: volume exchanged (%)						Weight (kg)			
			< 5	5-25 kg	25- 100 kg	100- 500 kg	500- 1000 kg	> 1000 kg	Av	. SD (±)	Min	Max	
2003	Acquired Provided	27 51	29.6 2.0	37.0 17.6	29.6 37.3	3.7 27.5	- 11.8	- 3.9	25 372.		0.5 3.0	120 6700	
2004	Acquired Provided	36 59	16.7 1.7	41.7 10.2	27.8 33.9	11.1 39.0	2.8 11.9	3.4	69. 489.		0.4 2.0	600 14000	

The average number of native cultivars being exchanged by households as seed was relatively low (table 6.5). In 2003 surveyed households (n=125) acquired and provided a total of 25 and 28 different cultivars while in 2004 households acquired and provided 57 and 34 different cultivars respectively. During both years most cultivars showed low frequencies of exchange and were consequently only acquired or provided by a single household (table 6.6). These were generally non-commercial native-floury cultivars preferred for home consumption. Without exception those native cultivars with high frequencies of exchange were well-known cosmopolitan cultivars for renewal of commercial seed stocks.

Table 6.5: Average number of native cultivars exchanged per transaction

Year	Flow	N¹	Av.	SD (±)	Min.	Max.²
2003	Acquired	27	3.7	3.7	1	10
	Provided	53	5.8	3.8	1	10
2004	Acquired	36	3.5	2.5	1	10
	Provided	66	5.4	3.7	1	10

^{1 =} number of registered transactions; 2 = based on average cultivar content of complete cultivar mixtures (chaqru)

Table 6.6: Total number of native cultivars exchanged by relative frequencies of exchange

Frequency		20	003	2004				
	Acquired		Provided		Acquired		Provided	
	No.	%	No.	%	No.	%	No.	%
Low freq. of exchange (1)	17	68.0	12	42.9	39	68.4	17	50.0
Medium freq. of exchange (2-5)	7	28.0	9	32.1	13	22.8	9	26.5
High freq. of exchange (>5)	1	4.0	7	25.0	5	8.8	8	23.5
Total	25	100	28	100	57	100	34	100

Family members and farmers, as well as regular markets and yearly agricultural fairs, were reported to be important sources for seed exchange of native cultivars during both periods of inquiry (table 6.7). Farmers did not consider governmental and development organization important sources of supply or demand for seed during these normal years without severe regional events affecting potato production negatively.

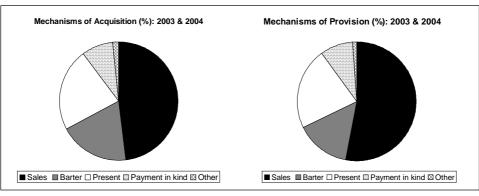
When acquiring seed through sales, barter or payment in kind (*minka*), most farmers evaluate seed quality, mainly by looking at visible health parameters (83.3%) and seed size (73.6%). When receiving seed as a present no claim can be made by the receiver, yet this is rarely necessary as gifts tend to be a the highest possible quality as providers aim to reaffirm social relationships. Seed is considered healthy looking when it has a regular shape and shows no skin irregularities.

Table 6.7: Commonly used sources for seed exchange of native potato cultivars (n=72)

	Acquisition (%)	Provision (%)
Family member from the same community	27.8	43.1
Farmers from the same community	18.2	27.8
Farmers from other communities	22.2	26.4
Regular markets / yearly fairs in other communities	44.4	43.1
Seed company	2.8	-
Others	2.8	1.4

Exchange through sales was the most frequently used mechanism of seed acquisition and provision, followed in importance by presents, barter and payment in kind (fig. 6.2). Other mechanisms such as loans to and from other farmers or donations from organizations were infrequent. Sales generally involved larger volumes of a limited number of cultivars while presents mostly related to small volumes containing diverse cultivars. Each of the mechanisms is embedded within a distinct social context. Sales are socially more neutral for those who can afford to pay in cash. Sales are transactions that are done with as soon as the merchandise is cancelled while presents aim to strengthen social ties and assure future payback when times are meager. Barter and payment in kind (*minka*) are more accessible mechanisms for those farmers without access to cash. Typically, barter can involve a range of different products, such as cloth, wool or seeds of another crop or cultivar, to be exchanged for potato seed. In Huancavelica, exchange through *minka* generally involves payment with the same produce workers are harvesting.

Figure 6.2: Most frequently used mechanisms of seed acquisition (n=90) and provision (n=89)



Most of the 2003 (85.7%) and 2004 (74.4%) seed acquisitions originated from within the provincial boundaries of the 7 provinces that constitute the department of Huancavelica. A similar pattern can be observed for seed provision with 84.6% and 88.8% of the 2003 and 2004 transactions ending up within the province where the seed had been produced (fig. 6.3). Relatively few seed exchanges pass geopolitical boundaries at the provincial and departmental level. On average only 11.8% of the transactions passed provincial limits, yet remained within the department of Huancavelica. Exchanges exceeding departmental boundaries only represented 6.5% of the total number of transactions. On average seed flows covered distances ranging between 15.2 and 49.4 km, depending on the process (acquisition or provision) and year (2003 or 2004). Yet, when looking at frequencies (%), most transactions covered less than 25 km (table 6.8). Only 5.5% of the total number of seed exchanges covered right-angle distances of more than 100 km.

Figure 6.3: Geopolitical nature of individual events of seed acquisition (n=71) and provision (n=176)

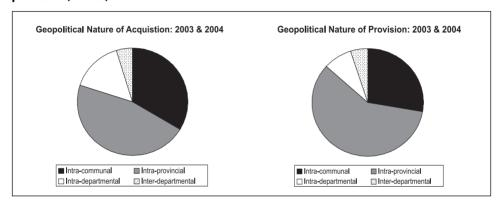


Table 6.8: Distances (right-angle) covered by individual seed flows

Year	Process	N	Distribu	tion: c	distance	es seed	exchai	nged (%)		Distan	ce (km	n)
			< 1 km	1-5 km	5-25 km	25- 100 km	100- 200 km	> 200 km	Av.	SD (±)	Min.	Max.
2003	Acquired	29	41.4	6.9	34.5	17.2	-	-	15.7	25.7	0.2	98
	Provided	79	26.6	7.6	50.6	11.4	2.5	1.3	18.0	36.4	0.2	258
2004	Acquired	44	29.5	6.8	43.2	4.5	9.1	6.8	49.3	112.5	0.2	528
	Provided	96	29.2	2.1	55.2	11.5	2.1	-	15.2	21.9	0.2	134

The role of regular markets

A range of vendors (n=73) at daily and weekly regular markets was interviewed (see appendix V for more detail), including wholesalers (38.4%) and retailers (61.6%). Wholesalers were typically able to provide at least a quarter of a ton of potatoes if demanded while retailers provided relatively small quantities. Overall, 68.8% of vendors were also potato producers. An average of 23.3% of vendors only sold potatoes they themselves produced, while 39.7% only traded potatoes they bought from other farmers and 37.0% provided both self-produced and purchased potatoes. An average of 61.1% of vendors sold potatoes produced in the department Huancavelica; about three-quarters of these potatoes originated in the province of Tayacaja. The proportion of produce

from Junín was appreciable with an average of 38.9% of vendors providing potatoes originating in this department.

An average of 63.0% of the vendors sold both improved and native cultivars while only 34.2% and 2.7% sold exclusively improved or native cultivars respectively. The total infraspectic diversity offered at regular markets was relatively low with an average of 4.6 and a maximum of 8 cultivars per vendor (table 6.9). Appendix VII provides a general overview of the 28 cultivars offered fore sale on regular markets. The average daily volumes offered per vendor fluctuated between 5 to 4,800 kg, depending on the cultivar and vendor. The most commonly available cultivars, both in terms of volume and number of vendors offering them, were: *Yungay, Canchan, Larga, Wayru, Amarilla Runtus, Andina, Perricoli, Camotillo* and *Peruanita*. An average of 11.1% of the vendors sold complete cultivar mixtures (*chaqru*). Depending on the cultivar, average prices fluctuated between 0.55 and 1.80 Peruvian Soles per kg (0.17 - 0.54 US dollars in the survey year). Few vendors (1.4%) offered fresh (non-processed) tubers of native-bitter cultivars.

Table 6.9: Number of different cultivars offered at the regular markets in Huancavelica

Market	N	Average per vendor (*)	SD (±)	Min.	Max.
Ccochaccasa Market	5	3.6	1.1	2	5
Huanc. Sunday Market	8	4.8	1.7	3	8
Paucara Sunday Market	12	4.7	1.0	3	6
Pampas Sunday Market	16	3.8	1.6	3	8
Lircay Sunday Market	9	5.0	1.4	3	8
Huanc. Saturday Market	3	5.0	1.0	4	6
Yauli Saturday Market	2	2.5	2.1	1	4
Pasos Saturday Market	3	3.0	1.0	2	4
Permanent Market Hcva.	15	5.7	1.6	3	8
Total	73	4.6	1.6	1	8

^{*} complete mixtures of native-floury cultivars (chaqru) excluded from the calculation

Vendors recalled seed transaction on the basis of demand: transactions based on the client explicitly requesting seed instead of consumption potatoes. Depending on the market, 46.7% to 100% of the vendors sold potato seed in addition to trading consumption potatoes. Averaged over all markets, 63.0 % of the vendors sold seed. The Saturday market in Yauli was the only exception as none of the vendors sold seed. Those vendor who did sell seed during the 2005 dry season, did so providing seed to an average of 8.8 (\pm 6.4) farmers (min. 1 / max. 25) during the season. Most vendors (66.7%) typically provided less than 50 kg of seed per individual transaction while only few vendors provided between 50 to 100 kg (20.0%) and 100 to 500 kg (11.1%). Sales involving more than 500 kg of seed were uncommon (2.2%).

An average of 56.4% of the vendors exclusively sold tubers of consumption potatoes as seed without any kind of selection or formal guarantee (table 6.10). A small number of vendors (15.4%) exclusively offered selected tubers of what is commonly known as "semilla común". The informal category "semilla común" (common seed) refers to reselected seed tubers from stocks of consumption potato without any formal guarantee accrediting seed quality. Selection is predominantly based on tuber-size and external (visible) seed health. An average of 28.2% of vendors sold both consumption potatoes and selected tubers as seed. When asked about guarantees, 87.0% of the vendors told that transactions were based on trust while 19.6% indicated they had formally certified seed on offer (no accreditations were shown). Trust was interpreted very widely by vendors, either meaning that: a) the costumer should just trust him (little guarantee), b) the vendor was recommended by a third party (medium guarantee), c) the seller was known to the customer and had provided seed of good quality in the past (high guarantee).

A total of 389 individual seed transactions from 46 regular market vendors to farmers were registered; 183 were detailed by vendors (table 6.11). The transactions detailed involved more than 27 cultivars (8 improved; 19 native-floury including *chaqru* mixtures) and a total volume of 57,392 kg (36,617 kg improved; 20,775 kg native-floury). These transactions, to be used for the 2005-2006 agricultural season, served a total of 63 farmer communities covering all 7 provinces of the Huancavelica department. Extra-departmental seed flows from regular markets in Huancavelica were limited, representing only 2 out of 63 registered destinations and 4.0% of the total number of transactions. All vendors indicated that the yearly demand for seed fluctuates considerably with high levels of damage from frosts and hails causing increased demand.

Table 6.10: Kind of seed offered by vendors who offered seed potatoes for sale at regular markets (n=46)

Market	Exclusively tubers of consumption potatoes as seed without selection A / (%)	Exclusively tubers selected as seed: size and external health B / (%)	Both consumption potatoes and selected tubers A + B / (%)
Ccochaccasa Market	25.0	50.0	25.0
Huanc. Sunday Market	60.0	20.0	20.0
Paucara Sunday Marke	et 66.7	16.7	16.7
Pampas Sunday Marke	et 71.4	14.3	14.3
Lircay Sunday Market	42.9	14.3	42.9
Huanc. Saturday Marke	et 50.0	0	50.0
Yauli Saturday Market	-	-	-
Pasos Saturday Market	t 33.3	0	66.7
Permanent Market Ho	va 80.0	0	20.0
Overall	56.4	15.4	28.2

The details of seed transactions show that native-bitter cultivars were not traded as seed (no transaction were registered). The 8 cultivars offered by most vendors (> 10%) are well-known cosmopolitan improved (4) and native-floury (4) cultivars which are also commonly found in urban markets of Huancayo and Lima. The number of transactions involving seed sales of these cultivars and the quantities sold are considerably higher compared to the other cultivars. Out of the 15 cultivars offered by very few vendors (< 5%), 12 are little-known native-floury cultivars of regional importance. With the exception of the cultivar *Tumbay*, their use is typically restricted to home consumption or sales at local niche markets. The other 3 are improved cultivars which have gone out of demand as commercial ware potatoes (Renacimiento, Revolución) or have only been released recently (Unica). Only a single transaction was registered for 10 out of the 15 cultivars offered by few vendors. In all cases their traded volume was relatively low compared to cosmopolitan cultivars. The foregoing presents an imminent pattern of limited infraspecific diversity being offered at regular markets, with few samples and small quantities of little-known cultivars being traded infrequently by selected vendors. An interesting exception are the complete cultivar mixtures (chaqru). Chaqru seed was offered by 9.3% of the vendors, involving 10 transactions averaging 128 kg each.

Table 6.11: Details of individual seed transactions (n=183)

Cultivar	% 1		tivar egory	No. specific transactions registered (n)		Amount Se	old (Kg.)	
		IC ²	NFC ³	registered (ii)	Av.	SD (±)	Min.	Max.
'Amarillis'	14.0	Χ		7	371	243	100	700
'Amarilla Runtus'	7.0		Χ	12	169	145	50	500
'Andina'	14.0	Χ		10	573	1207	80	4000
'Ajo Suytu'	2.3		Χ	3	163	118	90	300
'Camotillo'	18.6		Χ	6	198	172	40	500
'Canchan'	58.1	Χ		26	620	1569	50	8000
'Casa Blanca'	2.3		Χ	1	100	-	-	-
Chagru (*)	9.3		Χ	10	128	71	30	200
'Chaulina'	2.3		Χ	1	50	-	-	-
'Chunya'	4.7		Χ	1	24	-	-	-
'Huanuqueña'	2.3		Χ	1	50	-	-	-
'Kuchipa Akan'	2.3		Χ	1	18	-	-	-
'Larga'	51.2		Χ	24	183	200	30	800
'Perricholi'	7.0	Χ		4	145	95	50	250
'Peruanita'	30.2		Χ	20	324	462	40	2000
'Puqya'	2.3		Χ	2	38	3	36	40
'Renacimiento'	2.3	Χ		1	40	-	-	-
'Revolución'	2.3	Χ		1	200	-	-	-
'Saco Largo'	2.3		Χ	1	200	-	-	-
'Tragin Wagachi'	4.7		Χ	4	110	60	80	200
'Tumbay'	2.3		Χ	2	250	212	100	400
'Unica'	2.3	Χ		1	900	-	-	-
'Villa'	7.0		Χ	2	95	7	90	100
'Wayru'	18.6		Χ	12	299	614	30	2200
'Wayta Chuko'	2.3		Χ	1	40	-	-	-
'Witqis'	2.3		Χ	2	16	20	2	30
'Yungay'	62.8	Χ		27	372	773	12	4000

¹ = percentage of vendors selling the particular cultivar; ² = improved cultivars; ³ = native floury cultivars; * Chaqru = a mix of native-floury cultivars

The role of biodiversity seed fairs

Every year numerous quite festive biodiversity seed fairs are organized throughout Huancavelica and neighboring departments. These fairs are based on competition between farmers showing their family collections of diverse potato cultivars. The winners, i.e. those who have the highest numbers of cultivars, receive incentives such as tools, kitchen utensils, food items or fertilizers. The types of incentives provided to participants differ per fair and most fairs combine expositions of agrobiodiversity with competitions involving livestock, local dishes or handicrafts (see appendix VI for more detail). Generally a jury with external experts is invited to evaluate the farmer collections and propose the winners of the competition. Evaluation criteria typically include cultivar diversity (number of cultivars), farmer knowledge (nomenclature, use criteria) and presentation of the samples (size and external health of tuber samples). Of the interviewed farmers who participated in the 10 seed fairs that this study looked at, 21.9% participated for the first time, while 46.6% had participated for at least four or more years in the same fair. While 28.8% only participated in a single fair a year, many participated in two (32.9%), three (13.7%), four (16.4%) or more (8.2%) annual biodiversity seed fairs.

About three quarters of the farmers (72.6%) knew some of the other participants at the same fair and most of these (69.9%) returned on a yearly basis, indicating that participants are a select

group of farmers who are well-known to each other. This impression is supported by the finding that most farmers (61.6%) considered that only a few new participants were observed at the fairs. Farmers knew about the fair because they received an invitation (82.2%), heard about it on the radio (31.5%), were notified by other farmers (12.3%) or neighbors (4.1%), or because they remembered the place and date from previous years (1.4%). Farmer's personal motivations to participate in seed fairs were diverse and included: demonstrate their cultivars (45.2%), obtain recognition for the home community (32.9%), win a prize (27.4%), obtain personal recognition (21.9%), comply with invitation (19.2%), obtain new cultivars (15.1%), obtain new knowledge (11.0%), and obtain recognition for the family (6.8%). Farmer perception about the visitor's interest included four possible motives: observation of agrobiodiversity (47.1%), purchase of goods for consumption including potatoes (27.9%), a day out with the family (23.5%) and/or acquisition of seed potatoes (10.3%).

Of the farmers interviewed, 68 participated with native potato cultivars only whereas 5 farmers exclusively participated with improved cultivars. Participants typically showed 5 to 10 tubers of each cultivar. Farmers participating with native cultivars (n=68) on average presented 123 cultivars per family collection (n=68). Few farmers presented less than 25 cultivars (4.4%). Other farmers presented 25 to 50 (29.4%), 50 to 100 (26.5%), or 100-200 distinct cultivars (25.0%). A select group of farmers (14.8%) presented family collections consisting of more than 200 cultivars. A total of 86.0% of the respondents indicated most of their cultivar variability was a family inheritance while only 14.0% had obtained most cultivars through exchange.

Participant perception indicates that seed exchange at the fairs is not common; 60.0% considered that none, 23.3% that few and only 15.7% that some farmers exchange seed at the events (table 6.12). Nevertheless, there are some notable differences between fairs and indeed some may provide more incentive for exchange than others. A total of 14.3% of respondents indicated that biodiversity seed fairs could potentially be important events for exchange, but that in practice this does not occur because of competition. An average of 76.6% of respondents considered that farmers participating in the fairs are generally "celoso" (jealous) with their seed, meaning that these farmers will not exchange in order to maintain a comparative advantage over other competitors and thereby increase their likelihood to win a prize. When asked about their willingness to exchange seed, 37.7% indicated they would not exchange seed of any cultivar, 23.2% would be willing to exchange any of their cultivars, and 39.1% would only exchange wellknown cultivars.

Table 6.12: Farmers perception about the portion of exhibiting farmers sharing seed at the biodiversity seed fairs (n=70)

Bio	odiversity Seed Fair	N		Frequ	ency of see	d exchange ((%)	
			All (100%)	Majority (=75%)	Most (50-75%)	Some (25-50%)	Few (<25%)	None (0%)
1	V Feria Agricola	2	-	-	-	-	-	100
2	National Potato Day	10	-	-	-	10.0	30.0	60.0
3	Expo Agro Lircay	6	-	-	-	-	33.3	66.7
4	Expo Agro Yauli	8	-	-	-	62.5	12.5	25.0
5	Feria Agropecuaria	5	-	-	-	-	-	100
6	Festi Agro HCVA	19	-	-	-	21.9	36.8	42.1
7	Concurso Semillas	8	-	-	-	12.5	12.5	75.0
8	Feria Huanaspámpa.	5	-	-	-	-	40.0	60.0
9	Expo Yauris 2006	3	-	-	-	-	-	100
10	Feria Agropecuaria	4	-	-	-	-	25.0	75.0
-	Overall	70	-	-	-	15.7	24.3	60.0

An average of 21.1% of participants had acquired seed while 27.8% had provided seed at the 10 fairs where surveys were conducted. Depending on the fair, the percentage farmers having acquired or provided seed fluctuated between 0 - 66.7% and 0 - 50.0% respectively. The details of these exchanges are presented in table 6.13. Not only do few farmers exchange seed, those who exchange generally do so with few cultivars and small volumes. Most look for new cultivars at the fairs. An average of 35.6% of participants indicated that the fairs had allowed them to increase cultivar diversity. The most common mechanism of exchange was through sales, followed by barter. A few farmers (4.2%) also mentioned they would try and steal some seeds if they could.

Table 6.13: Details of farmers who had exchanged seed at biodiversity seed fairs

Farmer	Fair	Acqu	uisitions (n=15)	Provi	sions (n=2	20)
		No. cvs	Vol.	Mech.	No. cvs	Vol.	Mech.
Guillermo Torre H.	V Feria Agricola	-	-	-	>10	10 kg	Sales
Domingo Quispe C.	National Potato Day	5	7 tub.	Sales	5	10 tub.	Sales
Simon Layme R.	National Potato Day	3	5 tub.	Sales	4	4 tub.	Sales
Anorato Quispe R.	National Potato Day	1	0.5 kg	Sales	-	-	-
Benita Montes E.	National Potato Day	-	-	-	3	24 kg	Sales
Magno Toscano H.	National Potato Day	-	-	-	>10	6 kg	Sales
Gloria Taipe	VIII Ex. Agro Lircay	-	-	-	>10	120 kg	Sales
Isaac Ramos C.	XII Expo Agro Yauli	4	10 tub.	Barter	4	10 tub.	Barter
Felix Capani M.	XII Expo Agro Yauli	5	18 tub.	Barter	-	-	-
Belisario Ramos C.	XII Expo Agro Yauli	2	4 tub.	Barter	-	-	-
Donato Enriguez H.	XII Expo Agro Yauli	-	-	_	2	36 kg	Sales
Sofia Condor A.	XII Expo Agro Yauli	-	-	-	6	17 tub.	Sales
Santiago Escobar P.	Festi Agro HCVA	3	11 tub.	Barter	2	4 tub.	Barter
Julian Coba M.	Festi Agro HCVA	1	2 tub.	Sales	-	-	-
Benigno Pariona V.	Festi Agro HCVA	2	5 tub.	Barter	2	7 tub.	Barter
German Mendoza H.	Festi Agro HCVA	6	18 tub.	Sales	-	-	-
Victor Torre Q.	Festi Agro HCVA	19	19 tub.	Sales	-	-	-
Felix Curasma H.	Festi Agro HCVA	2	6 tub.	Barter	2	6 tub.	Barter
Moner Hidalgo A.	Festi Agro HCVA	-	-	_	2	24 kg	Sales
Luis Calderon S.	Festi Agro HCVA	-	-	_	4	2 kg	Sales
Juliana Ramos H.	Festi Agro HCVA	-	-	-	10	120 kg	Sales
Victoria Sotacoro A.	Concurso Semillas	2	4 tub.	Sales	-	-	-
Luisa Ataypoma Q.	Concurso Semillas	2	4 tub.	Sales	-	-	-
Felix Capani M.	Concurso de Semillas	-	-	-	10	32 tub.	Barter
Freddy Huatarongo R.	Concurso de Semillas	-	_	-	9	30 kg	Sales
Juan Ramos C.	Feria Huanaspámpa	-	_	_	5	5 tub.	Sales
Elicio Salasar H.	Expo Yauris 2006	8	8 tub.	Sales	-	-	-
Juan Ramos C.	Expo Yauris 2006	-	_	-	10	10 tub.	Sales
Nemecio Romero C.	Feria Agropecuaria	-	-	-	10	10 kg	Sales

6.3.4 Impact of frost and responses to seed stress

The severe frost that affected the central Peruvian highlands on February the 17th 2007 caused significant crop damage in Huancavelica. In the surveyed communities the frost affected 92.6 to 95.8% of the potato fields. The levels of damage perceived by farmers' right after the frost were reflected very accurately in real yield reductions in at harvest time (see appendix VIII for more detail). Yet, there were notable differences in frost damage between communities; these were probably related to agroecological variables (slope, altitude). Flat fields were particularly hard

hit as cold air tends to go downhill and settle where it reaches valley bottoms. The measured minimum temperature was -4°C and the frost even affected cultivar categories that are normally considered to be resistant: mixed stands of native-floury (chagru) and native-bitter cultivars. Regional levels of yield reduction ranged from a minimum of 70.4% (native-bitter cultivars) to a maximum of 77.2% (mixed stands of native-floury cultivars) showing that general differences between the cultivar categories was minimal.

An average of 75.1% of farmers reported cultivar loss. Loss varied for the different cultivar categories, ranging from 15.4% for native-bitter cultivars to 69.3% for native-floury cultivars (details are presented in appendix IX), indicating that cultivar loss was proportionally more severe for the diverse cultivar category of native-floury cultivars. On average farmers lost 4.7 cultivars. The average number of cultivars lost was higher for the category of native-floury cultivars (4.3 cultivars lost) compared to improved and native-bitter cultivars (1.3 and 1.2 cultivars lost respectively). Farmers prioritized 5 main reasons for cultivar loss (n=241): cultivars were installed on flat terrain (71.8%), cultivars were susceptible to frost (55.2%), cultivars were already scarce and not abundant in fields (11.2%), cultivars were installed at exceptionally high altitude (10.0%), and the frost was exceptionally severe (6.2%).

An average of 23.3% of farmers lost all potato seed (table 6.14). However, levels of total seed loss differed considerably by community. While a majority of the farmers (69.2%) from the community Pucara lost all their seed none of the farmers in from Huachua suffered the same fate. For those farmers who were able to save seed, the volumes stored were low compared to normal years. Overall, farmers only saved about a quarter (25.2%) of the amount of seed they would store during a normal year, evidencing severe seed stress. A total of 97.8% of the farmers also indicated that the frost had affected seed quality: smaller seed size (71.2%), rotting (19.6%), tuber skin damage (11.1%), blackening (5.9%) and higher levels of damage from larvae of Andean weevil (5.5%; Premnotrypes spp.) were reported. The later is a consequence of farmers having limited choice and therefore having to include seed with recognized pest damage.

Table 6.14: Percentage (%) of farmers having lost all potato seed and volumes stored compared to a normal year

Community	N¹	Farmers having lost all seed (%)			ntage (%) of ared to a nor		
		an seed (70)	Potato	Improved cultivars	Native- floury cultivars (single cultivars)	Native- floury cultivars (mixed cultivars)	Native- bitter cultivars
Pucara	26	69.2	18.4	7.4	41.7	25.0	12.5
Villa Hermosa	24	29.2	33.2	24.7	43.4	23.8	41.3
Chuñunapampa	24	4.2	38.1	42.8	35.6	36.9	30.5
Sotopampa	25	12.0	18.3	20.6	12.3	18.4	1.8
Ccasapata	30	10.0	37.2	38.4	48.5	22.7	23.1
Santa Rosa	25	12.0	18.2	21.1	18.5	13.5	21.5
Ccollpaccasa	25	24.0	15.0	14.5	17.5	13.7	12.5
Huachua	25	0	31.7	14.7	27.9	45.4	35.3
Chopccapampa	50	46.0	13.5	16.2	18.8	7.2	0.7
Limapampa	25	4.0	17.2	13.1	19.8	21.6	4.3
Overall	279	23.3	25.2	24.5	30.6	20.5	22.9

^{1 =} households

High levels of yield reduction together with cultivar loss explain the need for farmers to acquire seed. A total of 83.2% of the families interviewed for the survey (n=279) had been able to acquire potato seed. An average of 42.5% of combined seed acquisitions for individual households were exclusively coordinated by men, 17.4% exclusively by women and 40.1% by both sexes. Of those farmers having reported cultivar loss 23.6% had not been able to recuperate any of the lost cultivars for the next planting season, 75.3% had recuperated some cultivars, while only 1.1% had been able to acquire all the cultivars they lost.

On average households acquired seed from 2.3 (\pm 1.3) different sources; some had acquired seed from up to 9 different sources. Table 6.15 provides an overview of the relative importance of specific mechanisms of seed acquisition in 2007 after the frost: donations, monetary acquisition and non-monetary acquisition. Seed from government donations were the most important source of seed in terms of the number of families having benefited from this mechanism (42.9%), followed in importance by monetary acquisitions from regular markets, monetary acquisitions at agricultural fairs, and non-monetary acquisitions through *minka* (payment in kind). It is interesting to note that each of the ten communities had its own unique portfolio and combinations of mechanisms for seed acquisition. While some mechanism were of no importance in some communities they were relevant in others.

The departmental office of the Ministry of Agriculture provided most of the governmental seed donations followed by other institutions such as PRONAMACHCS² and the regional government. These institutions mostly purchased seed outside of Huancavelica. Information about seed quality and exact origin was not available to farmers. The government's incapability to provide farmers with clear information about the origin of donated seed fomented suspicions from farmers. They feared that part had been obtained from the coast where disease incidence, particularly of viruses, tends to be high. The suspicion was that intermediaries had bought, reselected and provided consumption potatoes as seed.

The volume and cultivar content of 574 individual seed acquisitions realized by 253 different households was registered. Table 6.16 shows summarized information of the quantities of seed acquired per event of exchange. Very few transactions involving native-bitter cultivars were registered, affirming that sources of supply of this cultivar category are scarce. Each seed acquisition involved on average 66 kg. Yet, a high standard deviation indicates that there were considerable differences in the quantities of seed exchanged per transaction. Overall, farmers acquired slightly more seed of native-floury cultivars (279 transactions; av. 81 kg / transaction) as compared to improved cultivars (286 transactions; av. 53 kg / transaction). Differences between communities concerning the average amount of seed acquired per transaction were modest; the community of Sotopampa was the only notable exception (see table 6.16).

Most households acquired seed of diverse cultivar categories: improved and native-floury cultivars (table 6.17). The registered acquisition of improved cultivars was limited to 5 cultivars: *Yungay* (58.5%), *Canchan* (27.6%), *Perricholi* (12.2%), *Tomasa* (1.0%) and *Mariva* (0.7%). Farmer acquisition of native-bitter cultivars was rare and only involved 2 cultivars: *Siri* (55.6%) and *Manwa* (44.4%). The acquisition of native-floury seed was characterized by higher levels of diversity with 40 cultivars registered. As expected, common commercial cultivars were most commonly acquired: *Larga* (23.9%), *Wayru* (7.4%), *Peruanita* (7.0%) and *Amarilla Runtus* (6.0%). The acquisition of mixed seed lots (*chaqru*) represented only 7.0% of the total number of individual seed acquisitions of native-floury cultivars. The average total number of cultivars acquired per household was 3.0 (± 2.8; table 6.17). This means that although most farmers were able to acquire seed, the overall diversity acquired was modest with relatively few farmers having obtained mixed seed lots and the overall acquired diversity consisting of few distinct cultivars. Nevertheless,

PRONAMACHCS = Programa Nacional de Manejo de Cuencas Hidrográficas y Conservación de Suelos; a semi-independent operative branch of the ministry of agriculture.

most farmers (41.7%) did acquire seed of different cultivar categories; improved cultivars predominantly via donations and native-floury cultivars through monetary acquisitions at markets and fairs or through minka. Most of the seed acquisitions took place just before and during the start of the planting season in October (17.9%), November (35.0%) and December (27.4%) rather than the initial months after harvest (May till June; 19.7%).

Table 6.15: Relative importance (*) of different mechanisms of seed acquisition between May - December 2007

Community	ž	۵	Donation (%)	(%)		Moneta	Monetary Acquisition (%)	ition (%)		N-noN	Non-Monetary Acquisition	quisition
		09	NGO	Family	Regular Markets	Agricultural Fairs	Family	Farmer from the community	Farmer from another community	Loan	Barter	Minka: payment in kind
Pucara	26	35.7			17.9	62.9		3.6	3.6	,		
Villa Hermosa	19	68.4		10.5	,	78.9		1	1		,	,
Chuñunapampa	70	0.09	5.0		30.0	15.0	2.0	1	1	2.0	,	40.0
Sotopampa	25	0.96	16.0		4.0	,	16.0	12.0	4.0		8.0	40.0
Ccasapata	24	59.1	4.5		40.9	1	18.2	13.6	4.5		,	18.2
Santa Rosa	25		,		4.0	28.0	24.0	4.0	,		,	44.0
Ccollpaccasa	25	4.0	4.0		40.0	48.0	12.0	12.0	4.0		,	8.0
Huachua	22	59.1	4.5		40.9	4.5	22.7	4.5	1		,	45.5
Chopccapampa	20	12.0	2.0		86.0	4.0	0.9	26.0	2.0		0.9	1
Limapampa	25	80.0	8.0		24.0	32.0	20.0	4.0	8.0		1	36.0
Overall	261	42.9	4.2	8.0	34.5	25.7	11.9	10.0	2.7	9.4	1.9	20.7

* = the percentage of households having acquired seed through any of the specific mechanisms; $^1 =$ No. of households

Table 6.16: Quantities of seed exchanged per acquisition

Community		Potat	o ove	o overall (kg)	=	트	rove	d cult	Improved cultivars (kg)	kg)	Nat	ive-flo	Native-floury cultivars (kg)	ltivars	(kg)	Nat	ive-b	itter	Vative-bitter cultivars (kg)	s (kg)
	ž	Ą.	SD	Min.	Max.	Z	Av.	SD	Min.	Мах.	Z	Ą.	SD	Min.	Мах.	ž	A.	SD	Min.	Мах.
Pucara	50	52	35	10	155	45	51	35	10	155	2	90	38	25	100	0	•		ı	,
Villa Hermosa	9	22	31	10	150	43	22	31	10	150	17	22	32	10	100	0	•	,	,	
Chuñunapampa	38	99	64	7	350	13	64	38	15	150	24	69	9/	7	350	_	15	0	15	15
Sotopampa	20	188	989	2	3500	31	49	28	2	285	19	413	1090	2	3500	0	•	,	,	,
Ccasapata	45	49	34	-	150	20	28	32	10	150	21	39	32	-	100	_	100	0	100	100
Santa Rosa	28	46	24	2	150	9	38	18	15	20	51	48	25	10	150	_	10	0	10	10
Ccollpaccasa	9/	53	20	2	250	21	45	39	2	150	20	22	26	2	250	2	46	6	30	20
Huachua	63	75	183	n	1000	16	43	35	2	100	47	86	210	n	1000	0	1	,	,	,
Chopccapampa	16	22	47	2	200	61	63	48	2	200	30	40.0	41	2	150	0	•	,	,	,
Limapampa	46	40	35	2	200	30	46	38	10	200	15	31	56	2	100	_	2	0	2	2
Overall	574	99	216	-	3500	286	53	41	2	285	279	81	307	_	3500	6	40	53	2	100
1 = Number of individual seed acquisitions	E pags	itisitis	Suc.																	

Table 6.17: Number and type of cultivars acquired by individual households involved in acquisitions between May - December 2007

Community	N (*)			of Dif 's Acq	ferent uired	Ту	pe of Cultiva	rs Acquired (%)
		Av.	SD (±)	Min.	Max.	Exclusively Improved cultivars	Exclusively Native- floury cultivars	Exclusively Native- bitter cultivars	Cultivars from diverse categories
Pucara	26	1.6	0.9	1	4	85.2	0	0	14.8
Villa Hermosa	19	3.1	1.2	1	6	47.4	0	0	52.6
Chuñunapampa	21	2.7	2.8	1	11	23.8	38.1	4.8	33.3
Sotopampa	25	2.1	1.3	1	6	44.0	8.0	0	48.0
Ccasapata	21	2.1	1.2	1	6	38.1	9.5	0	52.4
Santa Rosa	23	3.7	3.6	1	12	4.3	73.9	0	21.7
Ccollpaccasa	25	3.0	1.4	1	6	4.0	32.0	4.0	60.0
Huachua	20	3.6	2.8	1	12	20.0	35.0	0	45.0
Chopccapampa	49	3.6	4.0	1	13	51.0	6.1	0	42.9
Limapampa	24	3.9	3.9	1	12	41.7	8.3	0	50.0
Overall	253	3.0	2.8	1	13	38.2	19.3	0.8	41.7

^{* =} No of households

6.4 Discussion and conclusions

Distinct cultivar categories and specific cultivars are managed unevenly within the overall farmer seed system of the potato crop while also being subject to different mechanisms for their renewal or replacement. This suggests that differentiation of these cultivar categories and considering them as specific seed system components yields important possibilities for refinement of support to farmer-driven *in-situ* conservation. The particulars of cultivar categories will be discussed around the research questions presented in the introductory section of this article.

It is no coincidence that the number of separate seed lots managed by individual households is the same as the number of fields these households manage (see chapter 4). Farmer seed stores are internally organized into separate seed lots because of their different management requirements in the field. Maintaining the 3 cultivar categories and particular combinations of cultivars physically separated allows farmer to better manage the potato crop in terms of field space (location, size), inputs (fertilizers, pesticides; organic, inorganic), management practices (earliness, tillage system) and end-use (home consumption, sales). Additionally, the organization of seed lots provides insights into the overall structure of infraspecific diversity with an average higher number of separate lots per household being kept of the diverse category of native-floury cultivars and all households storing complete cultivar mixtures (*chaqru*) separately from single cultivar lots. The latter implies that, just as in the field, genetically diverse cultivars are typically concentrated in a combined lot.

Inquiry into seed health, specifically into the presence of potato viruses, offers mixed lessons. The powdery scab (*Spongospora subterranea*) and aphid (*Myzus persicae*) transmitted viruses PMTV, PLRV and PVY were of limited importance with overall infection rates of farmer seed stocks well below 5%. However, APMoV and PVX, transmitted through *Diabrotica* leaf beetles and contact respectively, do show high overall infection rates of 18.1% and 47.0%. Both viruses pose a threat to the seed quality of native potato cultivars under contemporary farmer management. Bertschinger *et al.* (1990) found that overall infection rates of PVX (19.8%) and PLRV (24.1%) in

native potato cultivars were relatively widespread compared to PVY (2.2%) and APMoV (1.8%). Our findings coincide for PVX and PVY, but differ considerably for APMoV and PLRV.

Possible strategies to support the improvement of potato seed health for APMoV and PVX within the farmer seed system can include the cleanup and reintroduction of native cultivars, control of vectors, roguing and positive selection. The first strategy would be expensive, have limited potential outreach beyond selected communities (based on data of seed exchange from this study) and probably lack sustainability as long as seed management practices remain unchanged. A partial reduction of *Diabrotica* leaf beetle populations may be achieved through adequate rotations including nonhost plants. Chemical control, although frequently recommended, is no real option considering the financial cost and human health risks. Transmission through contact can potentially be reduced, but a clear understanding by farmers of the benefits will be essential. Simple and applied practices such as roguing and positive selection may also help to effectively reduce infection rates to acceptable levels below 5% (Gildemacher *et al.*, 2007a, 2007b; Hidalgo, 1997).

During years without extreme regional events affecting the overall productivity of potato, seed acquisitions of native cultivars are characterized by transactions involving small quantities of seed, few cultivars, few events of exchange, and movements of seed over short distances within communities and provinces. Annual seed acquisitions of native cultivars are practiced by 25% of the households. So, most households exclusively use home produced seed of native cultivars while those acquiring seed do so to partially renew their seed stocks. Seed provision is dynamic in terms of the average amount of cultivars exchanged per household, volumes handled, number of farmers involved and distances covered by seed flows compared to seed acquisition. About half (48%) of the households in the studied communities provide seed and do so more frequently than acquiring seed. Seed provisions also involve larger volumes and distances compared to seed acquisitions. All this suggests that high-altitude and diversity-rich communities are net seed exporters rather than importers of native cultivars during normal years. Seed acquisitions and provisions during normal years, independently whether they are, typically involve diverse sources including markets, fairs, family and other farmers rather than governmental or non-governmental agencies. Exchange through sales is predominant, but transactions through barter, gifts and payment in kind are also important. It is likely that the socioeconomic conditions of farmers in terms of poverty and availability of cash influence the seed exchange mechanisms they can access.

Even during normal years, uncommon native cultivars are exchanged infrequently and only few farmers provide them. The former contradicts common farmer interest as many look for new or lost cultivars rather than for common cultivars already in stock. Collectively the communities maintain at least 400 genetically and morphologically distinct native cultivars (see chapter 2). The maximum total annual regional amount of distinct cultivars being exchanged was 57 (seed acquisition 2004); this translated into 14% of the total cultivar diversity. Most are native-floury rather than native-bitter cultivars. The latter are almost exclusively maintained and reproduced at the household level. Uncommon native-floury cultivars are not actively marketed by farmers who maintain them. However, households wishing to acquire diverse native-floury cultivars have a chance to do so when they know the right specialist channels, such as vendors providing chagru at markets or farmers willing to exchange. The participation of the formal regulated system in seed exchange of native cultivars is minimal. This study shows that the efficiency of the farmer seed system in terms of its capacity to annually widely supply and distribute infraspecific diversity is restricted. However, in the long run, the farmer seed system generally seems efficient at maintaining overall infraspecific diversity. This is supported by the fact that no evidence of genetic erosion exists (see chapter 2) and that farmers in Huancavelica still maintain early-generation improved cultivars disseminated in the 1950's.

Regular markets typically provide relatively large volumes of seed of selected improved and

native-floury potato cultivars rather than infraspecific diversity. Exchanges of these well-known cultivars are frequent and involve large quantities. Market originating seed flows have a wide outreach, covering all provinces within Huancavelica. Indeed, the strength of regular markets as seed suppliers resides in their decentralized capacity to supply and widely distribute selected cultivars with commercial demand while their weakness resides in the limited infraspecific diversity and quality guarantee they offer. Uncommon cultivars are typically only offered by a few vendors while their transactions are infrequent involving small quantities of seed. Complete native-floury cultivars mixtures (*chaqru*) are offered by a few selected vendors while seed of native-bitter cultivars are generally unavailable. Regular potato markets in the rural areas of central Peru are mostly consumption markets rather than seed markets.

Biodiversity seed fairs are an institutional innovation which potentially changes the way in which transactions occur. The original intention of the fairs was to enhance broad diffusion of native cultivars among farmers. Indeed, contemporary fairs almost exclusively target native-floury and native-bitter cultivars. However, findings of this research suggest that the biodiversity seed fairs are not necessarily doing what they were designed for. Participation at the fairs is often restricted to a select group of recognized farmers. Seed exchange is not an important motive for farmers to participate. Rather, it is prestige, recognition or the possibility of winning a prize which motivates participants. In practice, the frequencies of seed exchange are low. Not only do few farmers exchange seed, those who exchange generally do so with a few uncommon cultivars and small volumes. The number of cultivars and volumes exchanged, though potentially interesting for a collector, are generally not significant for those wishing to acquire seed for planting large areas. The strength of biodiversity seed fairs resides in the impressive amount of native cultivars farmers put on display. Seed fairs are an excellent thermometer to monitor overall genetic diversity. Yet, their weakness resides in selectiveness toward individuals rather than farmers communities and incapacity to create an environment which stimulates seed exchange. Organizers of fairs could promote wider participation and seed exchange by emphasizing the participation of communities rather than individual farmers, including indicators of seed exchange into the evaluation criteria, and by providing incentives for most participants rather than for the top-three "conservationist" farmers alone.

Inquiry into the dynamic seed system response to seed stress provides diverse lessons. The 2007 February frost severely affected productivity of the potato crop and led to seed stress as a result of the loss of cultivars and acute shortages of planting material. Cultivar loss was predominantly a consequence of severe crop failure rather than farmers not being able to save seed from being consumed. Contrary to normal years, when seed acquisitions from governmental organizations were of little importance for farmers, state-organized donations were regionally the most important source of seed after the frost. Governmental organizations reached numerous communities and households with donations. This in itself does not necessarily imply that the farmer seed system was unable to cope with seed stress. Regular markets, agricultural fairs, payment in kind (minka), acquisitions from family and community members remained important sources of seed. These sources are also commonly used during normal years, but became more important during the period with seed stress. Each community showed a unique portfolio and combination of mechanisms of seed acquisition. Indeed, in all communities a diversity of mechanisms were employed to regain seed. Considering the regional shortage of planting material, the frequency of seed exchanges and sources used suggest impressive resilience of the farmer seed system. The system was, at least partially, able to attend local demands within the first year after the stress and restore part of the cultivar portfolios of individual households.

An average farmer in the studied communities annually dedicates an area of 5,609 m² to potatoes (see chapter 4). This translates into a minimal annual demand of 1,400 kg of seed. In 2007, after the season with severe frost incidence, the average household only saved 25.2% of the potato seed they would normally store. This means a minimum of 350 kg per household and

an average household deficit of 1,050 kg. On average households acquired seed from 2.3 different sources, exchanging 66 kg per transaction. The average household thus acquired 152 kg of seed, leaving an overall deficit of 898 kg representing 64% of the total demand. This simple calculation shows that for many households the amount of seed acquired after the frost must have been insufficient to meet the normal demand, even though the real seed deficit may have been less and differences between households exist. This suggests that both the government donations and the regional farmer seed system were unable to provide sufficient quantities of seed. In addition, government and other organizations donated mostly seed of improved cultivars.

Seed security is determined by availability, access and utilization (Remington et al., 2002). Seed was regionally available and accessed by farmers through both monetary and nonmonetary purchase. However, it was insufficiently available and/or accessible to fulfill the total regional demand. Government seed donation acted on the notion that seed was regionally unavailable, therefore importing seed from other parts of Peru. Different mechanisms providing access to the diverse seed sources are determined by a household's relative wealth, its safety network and the kind of seed required. In turn each source in governed by different institutions (rules of the game) affecting access. This reality results in uneven practical responses by households according to their possibilities. Most households had to rebuild seed stocks of nativebitter and uncommon native-floury cultivars from the scarce home produced seed which could be saved. Native-bitter and uncommon native-floury cultivars were not commonly supplied through any of the regular mechanisms acquisition. The bulk of cultivars acquired by farmers were well-known commercial improved and native-floury cultivars. Utilization was an issue for donated seed. Doubts about the quality and origin of seed donations motivated some families to eat rather than to plant the tubers. Resilience of the farmer seed system was incomplete as households were only able to restore part of their original seed stocks, both in terms of volumes and cultivar portfolios. Indeed, several seasons may be needed for households to fully recover their seed stocks. This also means that repeated regional shocks may indeed impede the seed system to fully recover.



The role of biodiverse potatoes in the human diet in central Peru: nutritional composition, dietary intake and cultural connotations¹

Stef de Haan¹, Gabriela Burgos¹, Reyna Liria², Merideth Bonierbale¹ and Graham Thiele¹

Keywords: native potato cultivars, nutrition, traditional freeze-drying, Huancavelica department

Abstract

Potato is the indigenous mainstay within the high-altitude food system of Huancavelica, Peru, where farmers grow numerous potato cultivars. This study investigates the role of infraspecific diversity of native-floury, native-bitter and improved cultivars in the human diet of Quechua Indians. The dry matter, energy, protein, iron and zinc content of 12 native-floury and 9 nativebitter cultivars was determined (fresh, stored, and freeze-dried). The contribution of the potato and main cultivar categories to the dietary intake of energy, protein, iron and zinc was established during two contrasting periods of overall food availability. Additionally, general cultural connotations concerning the consumption of multiple cultivars and potato as a class marker were investigated. A combination of complementary research methods was applied in the field and the laboratory.

¹ International Potato Center (CIP), Avenida La Molina 1895, Lima 12, Peru, s.dehaan@cgiar.org

² Instituto de Investigación Nutricional (IIN), Avenida La Molina 1885, Lima 12, Peru

Parts of this chapter have been published or accepted in different versions as journal articles: Graham, R.D., Welch, R.M., Saunders, D.A., Ortiz-Monasterio, I., Bouis, H.E., Bonierbale, M., De Haan, S., Burgos, G., Thiele, G., Liria, R., Meisner, C.A., Beebe, S.E., Potts, M.J., Kadian, M., Hobbs, P.R., Gupta, R.K. and Twomlow, S. 2007. Nutritious subsistence food systems. Advances in Agronomy 92:1-74; Burgos, G., De Haan, S., Salas, E. and Bonierbale, M. forthcoming. Protein, iron, zinc and calcium concentrations of potato following traditional processing as "chuño". Journal of Food Composition and Analysis.

Results suggest that *in-situ* conserved infraspecific diversity can make a valuable contribution to enhanced nutrition. Several native-floury cultivars contain higher contents of specific nutrients (protein, iron) than those commonly reported as representative for native potato cultivars. Storage does not affect the nutritional quality of native-floury cultivars very significantly, while traditional freeze-drying of native-bitter cultivars reduces protein and zinc content considerably. The potato contributes positively to the nutritional balance and the recommended requirements for energy, protein, iron and zinc of women and children during periods of both food abundance and scarcity. Native-floury and improved cultivars complement each other providing nutrients during different periods of the year. The consumption of diverse potato cultivars is entangled with cultural constructions of meals and local perceptions of preference traits and quality. The potato itself, as a food item, is no socioeconomic class marker. However, certain dishes or products and the overall cultivar diversity grown and used by a household do mark perceptions of relative wealth.

7.1 Introduction

7.1.1 Food systems and biodiversity

Food systems encompass activities and knowledge related to the production, acquisition, and utilization of foods that affect human nutrition and health (Kataki and Babu, 2002). The Andean food system typically makes use of numerous indigenous plant and animal species which are little known outside their centre of origin (FAO, 1992; Hernández and León, 1994; NRC, 1989). The rural Andean food system in central Peru is further characterized by mixed crop-livestock production systems (Morlon, 1996b), the use of traditional processing technologies (Horkheimer, 1973; Yamamoto, 1988; Werge, 1979), an indigenous food culture, cuisine and related indigenous knowledge (Fries, 2001; Hurtado, 2000; Olivas Weston, 2001), frequent rural household involvement in off-farm employment and consequent ability to purchase "exotic" food stuffs (Fiege, 2005; Mayer, 2002), and the presence of external food assistance programs addressing food insecurity and malnutrition (Delgado, 1991; Stifel and Alderman, 2003).

Links drawn between biodiversity and nutrition generally focus on species diversity (Toledo and Burlingame, 2006). Relatively little attention has been given to the potential role of infraspecific diversity and its contribution to food security (Thrupp, 2000). Diets characterized by nutritional diversity with food intake from a variety of sources, including different crop species and cultivars, are likely to be more balanced compared to monotonous diets (Johns, 2002). It is well established that the cultivated potato is both genetically diverse and a mainstay of the rural diet in the Andean highlands (Brush, 2004; Graham *et al.*, 2007). Farmers in Huancavelica, central Peru, typically consume diverse fresh and processed native potato cultivars. However, little is known about their nutritional composition, contribution to dietary intake of energy, protein and minerals, and cultural connotations as a food source.

7.1.2 Nutritional composition

Potato tubers contain calories, quality protein, minerals, and the water-soluble vitamins C and complex B (Horton, 1987; True *et al.*, 1978; Woolfe, 1986). Variation in dry matter content, depending on the variety or growing environment, results in a range of energy contents. On average fresh potatoes are reported to contain 80 kcal of energy per 100 g (Woolfe, 1987). Zavaleta *et al.* (1996) report average values of 97 and 103 kcal per 100 g of fresh "white" potato (improved; presumably *S. tuberosum* subsp. *tuberosum*) and "yellow" potato (native-floury; presumably *S. goniocalyx*) respectively. It is generally accepted that both fresh and boiled potatoes contain about 2% of crude protein on a fresh weight basis (Munshi and Mondy, 2006; Woolfe, 1987). The quality of potato protein is high with a favourable amino acid balance consisting of histidine,

isoleucine, leucine, lysine, methionine, cysteine, phenylalanine, tyrosine, threonine, tryptophan and valine (Munshi and Mondy, 2006; Woolfe, 1987).

Potatoes contain important minerals, including iron and zinc. Fresh peeled potato contains 0.167 - 0.538 mg of iron and 0.170 - 0.390 mg of zinc per 100 g of fresh weight, depending on the specific genotype (True *et al.*, 1979; Zavaleta *et al.*, 1996). Screening of 37 native potato cultivars in different environments for iron and zinc content revealed significant variation ranging from 9 to 37 mg Fe kg⁻¹ and 8 to 20 mg Zn kg⁻¹ (dry weight basis; peeled) due to environments and genotype by environment interaction (Burgos *et al.*, 2007). Potato is particularly rich in vitamin C (ascorbic acid) with ranges of 7.8 - 36.1 mg per 100 g of fresh weight (Woolfe, 1987). High ascorbic acid and low phytate content enhance iron bioavailability (Fair Weather-Tait, 1983; Scurrah *et al.*, 2007). Cooking results in significant losses of ascorbic acid, but the effect on protein and mineral content seems minimal (Horton, 1987). The vitamin B complex of potato contains varying levels of thiamine (B1), riboflavin (B2), niacin (B3), pyridoxine (B6) and folic acid (B9). Cultivars with colored tuber flesh also contain varying levels of anthocyanins which act as antioxidants in the human diet (Brown, 2005; Fossen and Anderson, 2000; Jansen and Flamme, 2006; Reyes *et al.*, 2005).

Freeze-dried potatoes, commonly known as chuño in central Peru, can be conserved for several years. Freeze-drying is an indigenous Andean technology of pre-Inca origin (López Linage, 1991; Valdizán and Maldonado, 1922). The process is used to minimize the glycoalkaloid content of native-bitter cultivars belonging in their majority to the species S. juzepczukii, S. curtilobum and S. ajanhuiri. However, selected cultivars belonging to other species such as S. tuberosum subsp. and igena and S. stenotomum are also occasionally freeze-dried (Burgos et al., forthcoming). Freeze-drying makes use of severe frosts at night alternated with high daytime levels of solar radiation and low levels of relative humidity during the months of June and July when temperatures are lowest (Woolfe, 1987). Stages and techniques of tuber processing include: exposure to frost at night and sun during the day, removal of liquid by treading with bare feet, an optional stage of immersing these semi-processed tubers in a pond or river with running water for several days, and exposure to sun for drying (Christiansen, 1967; Condori Cruz, 1992; Fonseca et al., 2008; Mamani, 1981). Depending on the specific techniques the final product can take two basic forms: chuño blanco (white chuño; also known as tunta or moraya) or chuño negro (black chuño). Tubers used for processing white chuño are immersed in running water in between treading and drying while tubers used to prepare black chuño are dried directly after treading without exposure to water (Yamamoto, 1988). The average energy, protein, iron and calcium content of 100 g of white chuño is reported to be 323 kcal, 1.9 g, 3 mg and 92 mg and that of black chuño 333 kcal, 4.0 g, 0.9 mg and 44 mg (Zavaleta et al., 1996). Between 18 and 41% of protein is lost during the elaboration of *chuño* (Christiansen, 1978).

Relatively little is known about the nutritional composition of different native-floury and native-bitter potato cultivars and variability within *in-situ* conserved cultivar stocks. The same is true for the effect of processing (cooking, freeze-drying) and storage on the nutritional content of diverse potato cultivars. What is the energy, protein, iron and zinc content of commonly consumed native-floury and native-bitter potato cultivars? How is the nutritional composition of fresh native-floury cultivars influenced by cooking and storage? What is the nutritional composition of unprocessed boiled tubers compared to boiled *chuño* of native-bitter cultivars as commonly consumed by highland Indians?

7.1.3 Nutrition and dietary intake

Huancavelica's rich genetic diversity within the potato crop paradoxically coincides with high levels of poverty and malnutrition. The department of Huancavelica is often considered the poorest of Peru's 24 departments (Luna Amancio, 2008; MEF, 2001; Rubina and Barreda, 2000). In

2001,74.4% of the total population was considered to be extremely poor (INEI, 2002). The Andean countries, particularly Peru and Bolivia, have high rates of stunting (under height for age) for children less than 5 years of age (UNDP, 2008). Micronutrient deficiency, particularly of iron (Fe), zinc (Zn) and various vitamins, is considered especially severe in term of the number of people affected compared to energy and protein shortcomings in the human diet (Graham *et al.*, 2007; Mason and Garcia, 1993; Welch and Graham, 1999). Chronic malnutrition (stunting) affects more than 50% of children under 5 years of age in Huancavelica while acute malnutrition affects slightly less than 1% (table 7.1). Both chronic and acute malnutrition of this age group increased between 1996 and 2000.

Table 7.1: Under five years of age malnutrition for Peru's main Andean departments (1996/2000)

Department	% Child		hronic malr t for age)	nutrition	, , , , , , , , , , , , , , , , , , , ,	en with ac (weight fo	ute malnut r height)	rition
	1996 c	ensus	2000 c	ensus	1996 ce	ensus	2000 c	ensus
	Severe	Total	Severe	Total	Severe	Total	Severe	Total
Huancavelica	19.6	50.3	22.2	53.4	-	0.5	-	0.9
Ancash	9.2	25.1	10.2	34.5	0.2	0.7	-	0.4
Apurimac	17.2	46.9	13.6	43.0	-	8.0	0.3	2.0
Arequipa	3.3	12.4	2.3	12.3	-	1.0	-	0.3
Ayacucho	14.1	43.2	12.1	33.6	-	8.0	0.4	3.0
Cajamarca	12.3	38.7	15.4	42.8	0.8	2.1	0.2	1.4
Cusco	14.5	40.9	14.0	43.2	0.8	1.9	0.6	1.6
Huánuco	10.0	28.3	15.3	42.8	0.4	2.7	0.2	1.1
Junin	12.1	35.5	10.5	31.3	0.2	1.3	0.7	1.8
Pasco	19.3	47.2	5.0	26.4	0.3	1.8	-	2.6
Puno	5.0	23.0	5.9	29.7	0.7	1.9	0.3	0.7

Sources: INEI, 1996; INEI, 2000

Adequate nutrient coverage through a balanced diet is important, especially for vulnerable groups such as children en women at fertile age. The potato is a mainstay of the Peruvian highland diet and, depending on the specific community and season, may cover between 9 to 78% of the total daily food intake (Mazess and Baker, 1964; Picón-Reátegui, 1976). A recent food consumption survey in Huancavelica, conducted by Peru's National Health Institute and National Center for Food and Nutrition (INS-CENAN, 2003) during the main annual harvest time (May - June), shows that potato is consumed on a daily basis by 100% of adult women (average 820 g / day) and 70% of children between 12 and 35 months of age (180 g / day). Yet, dietary intake and stress in the Peruvian Andes is season-dependent (Graham, 2003a). Therefore it is important to compare periods of relative food abundance with periods of relative scarcity.

Potato is generally treated as a uniform category when specified in food intake studies (e.g. Estrada and Dueñas, 1992). The relative contribution of improved, native-floury and native-bitter cultivars (processed in *chuño*) to the rural Andean diet, during different periods of the year, is unknown. What is the relative contribution of potato and the different cultivar categories to the highland diet? What are the differences between the periods of relative food abundance versus scarcity? Do native and improved cultivars compete within the diet or rather complement each other? Does overall food intake satisfy the requirements of the vulnerable population (mothers and children)?

7.1.4 Cultural connotations

It is generally well-accepted that the diversity of culturally embedded uses of infraspecific diversity is particularly rich in the centre of origin of a crop species, whether it concerns rice in Asia (Ohnuki-Tierney, 1994), corn in Mexico (Coe, 1994; Sandstrom, 1991), or potato in the Andes (Johnsson, 1986; Weismantel, 1988). If a single potato cultivar would satisfy all the food preferences and requirements of an Andean household then there would be little need for them to grow numerous cultivars. Therefore the use of potato genetic diversity, especially for human consumption, is arguably an important motive underlying farmer-driven in-situ conservation and often entangled with particular preference traits and local perceptions of quality. However, the cultural essence underlying variety choice is often hidden and difficult to capture through conventional research methods (Brush, 2004).

Food and cuisine are among the strongest of ethnic and socioeconomic class markers (Weismantel, 1988). Certain foods are typically associated with being poor or non-poor within particular cultural settings. The knowledge of food preparation and purchase, etiquettes of consumption and sharing, beliefs associated with certain foods, and how this knowledge itself is transferred from one generation to the next are important components of the food system. Why do Quechua farmers in central Peru typically consume multiple cultivars rather that a single one? Is potato just a simple staple food or is it also a component of a more elaborate cuisine? What are the most notable cultural particulars of potato and its infraspecific diversity within Huancavelica's food culture?

7.2 Materials and methods

7.2.1 Nutritional composition

The composition of 12 frequently cultivated and consumed native-floury potato cultivars from the department of Huancavelica (Peru) was determined (table 7.2). Tubers of each native-floury cultivar were obtained from a single source (farmer) and environment (field). Analysis to determine the dry matter, gross energy, crude protein, iron (Fe) and zinc (Zn) content of fresh and boiled tuber samples of the cultivars was conducted after harvest. Additionally, analysis was conducted after 3 and 5 months of storage under local conditions (only for boiled tuber samples). Storage was done in a traditional farmer's store on a "troje" (bed with straw) at 4,100 meters above sea level. The average monthly temperature during storage fluctuated between a minimum of 6.4 °C (August) and maximum of 9.6 °C (July) while the average monthly relative humidity fluctuated between a minimum of 48.1% (July) and a maximum of 73.4% (November).

Table 7.2: Common native-floury potato cultivars used for nutritional analysis

Cultivar	Species	Ploidy
'Allqa Palta' 'Ayrampu' 'Sortijillas' 'Qori Markina' 'Ajo Suytu' 'Puka Wayru' 'Sirina'	S. tuberosum subsp. andigena S. tuberosum subsp. andigena S. tuberosum subsp. andigena S. tuberosum subsp. andigena S. chaucha S. chaucha S. chaucha	2 <i>n</i> =4 <i>x</i> =48 2 <i>n</i> =4 <i>x</i> =48 2 <i>n</i> =4 <i>x</i> =48 2 <i>n</i> =4 <i>x</i> =48 2 <i>n</i> =3 <i>x</i> =36 2 <i>n</i> =3 <i>x</i> =36
'Ritipa Sisan' 'Chiqchi Pasña' 'Peruanita' 'Runtus' 'Yana Puqya'	S. chaucha S. goniocalyx S. goniocalyx S. goniocalyx S. stenotomum	2n=3x=36 2n=2x=24 2n=2x=24 2n=2x=24 2n=2x=24

Additionally, the composition of 9 common native-bitter cultivars was determined (table 7.3). These cultivars are frequently used for traditional freeze-drying in Huancavelica. Tubers of each native-bitter cultivar were obtained from single source (farmer) and environment (field). Analysis to determine the gross energy, crude protein, iron (Fe) and zinc (Zn) content of boiled unprocessed tuber samples was conducted right after harvest while analysis of boiled white *chuño* samples was conduced after freeze-drying. Traditional freeze-drying of white *chuño* of each cultivar was done by a farmer from the community of Villa Hermosa under uniform conditions following procedures as commonly practiced in Huancavelica. These procedures were: a.exposure to frost at night and sun during the day (3 days), b. removal of liquid by treading with bare feet (½ day), c. submergence of treaded tubers in a pond with water (5 days), d. exposure to sun for drying (5 days).

Table 7.3: Common native-bitter potato cultivars used for nutritional analysis

Cultivar	Species	Ploidy
'Yana Manwa'	S. tuberosum subsp. andigena	2 <i>n</i> =4 <i>x</i> =48
'Yuraq Lui'	S. tuberosum subsp. andigena	2 <i>n</i> =4 <i>x</i> =48
'Kumpus Siri'	S. juzepczukii	2 <i>n</i> =3 <i>x</i> =36
'Yuraq Siri'	S. juzepczukii	2 <i>n</i> =3 <i>x</i> =36
'Yana Siri'	S. juzepczukii	2 <i>n</i> =3 <i>x</i> =36
'Puka Qanchillu'	S. juzepczukii	2 <i>n</i> =3 <i>x</i> =36
'Yuraq Waña'	S. curtilobum	2 <i>n</i> =5 <i>x</i> =60
'Yana Waña'	S. curtilobum	2 <i>n</i> =5 <i>x</i> =60
'Ipillu Culebra'	S. stenotomum	2n=2x=24

Three samples per cultivar and treatment, each representing one repetition, were prepared. The following tuber samples were prepared for each of the 12 native-floury cultivars per treatment: a. fresh tubers after harvest, b. boiled tubers after harvest, c. boiled tubers after 3 months of storage, d. boiled tubers after 5 months of storage. The following tuber samples were prepared for each of the 9 native-bitter cultivars per treatment: a. boiled fresh (unprocessed) tubers after harvest, b. boiled tubers of white *chuño* after freeze-drying. Prior to cooking tubers were washed and rinsed with still water. Fresh and boiled tubers were peeled and cut longitudinally into 4 parts. From 2 opposite sides a 50 g sample was obtained and dried in an oven at 80 °C during 24 hours; then weighed, pulverized, put in kraft paper bags and sent to Waite Analytical Services² for the determination of iron and zinc content. Samples were digested (0.6 g; 140 °C; 70% HNO3/ HCIO4) and subjected to inductively coupled plasma optical emission spectrometry (ICO-OES; analyzer ARL 3580B ICP) for analysis of iron, zinc and aluminium content. Aluminium was used as an indicator of possible iron contamination (soil, dust). The remaining 2 opposite sides of each tuber were used to prepare samples for proximal analysis. Slices were taken from each tuber section (total 100 g) and each sample put in polyethylene bags, frozen at -20 ℃ and dried in a lyophilizer. Dry samples were weighed, pulverized, stored in plastic bags and sent for analysis to the nutrition laboratory of the National Agrarian University "La Molina" (Lima, Peru). Complete proximal analysis of samples was done following standard procedures as described in AOAC (1990). A completely randomized factorial design was applied and analysis of variance and simple effects was conducted with SAS 8.2 software³. Comparison of averages was done using Duncan's multiple range test.

² Nutrition group, School of Agriculture, Food and Wine, University of Adelaide, Australia.

³ SAS/STAT software. Institute Inc. OnlineDoc®, Version 8.2, Cary, NC: SAS Institute Inc. 1. 1999.

7.2.2 Nutrition and dietary intake

A food intake study was conducted in order to quantify and characterize the contribution of the potato and others food sources to the diet of children between 6 and 36 months of age and their mothers. The study was conducted in 6 highland communities: Villa Hermosa, Pucara, Dos de Mayo, Libertadores, Pongos Grande and Allato. Research was conducted during two contrasting periods of overall food availability: a. after the main harvest (period of relative abundance; May-June 2004), b. seven months after the main harvest (period of relative scarcity; January-February 2005).

A team of female, Spanish and Quechua speaking, fieldworkers from the research communities was trained during a 2-week period in order to standardize procedures for handling scales, correct weight measurements of food items, use of registration forms, conducting surveys, and recognition of predominant native potato cultivars. An agreement of prior informed consent was signed with each of the participating households. The specific method consisted of direct measurement of food intake by weight during a 24 hour period for each household (mothers and children under 3 years of age; Graham, 2003b). During the period of relative abundance this led to a sample of 76 households (19.4% of the total number of households; table 7.4). During the period of relative scarcity the sample consisted of 77 households (19.7% of the total number of households). Additionally data to determine the overall nutritional status of children from the 6 research communities was collected at schools: age, weight, height. A total of 340 children with ages between 4 and 16 years participated.

The conversion of food item intake to nutritional contribution (energy, protein, iron and zinc) was based on food composition tables developed by the Institute of Nutrition Research (IIN, Lima, Peru). The nutritional value of specific native potato cultivars was used when available from our own research. Otherwise, average values were assigned to native potato cultivars with unknown nutritional compositions. Nutritional values of specific improved cultivars were taken from IIN's food composition tables. Estimated levels of nutrient intake were compared against age-based internationally recommended levels of intake (FAO/WHO, 2002; FAO/WHO/UN, 2004; Institute of Medicine, 2002). Raw data from the intake study were codified and ranges and values checked with Microsoft Visual fox pro 6.0 software. Data analysis was conducted with SPSS 11.0 software⁴. Indices of malnutrition (weight/age; weight/height; height/age) were calculated using Anthro 1.02 software⁵.

Table 7.4: Distribution of the sample size by period, community and target group

Community	1	Period of A	bundanc	e		Period of	Scarcity	
	Wor	men	Chile	dren	Wo	men	Chil	dren
	n	%	n	%	n	%	n	%
Villa Hermosa	16	21.1	16	21.3	13	16.9	12	15.4
Pucara	11	14.5	10	13.3	16	20.8	16	20.5
Dos de Mayo	8	10.5	8	10.7	7	9.1	8	10.2
Libertadores	16	21.1	16	21.3	18	23.4	18	23.1
Pongos Grande	7	9.2	7	9.3	8	10.4	8	10.3
Allato	18	23.7	18	24.0	15	19.5	16	20.5
Total	76	100	75	100	77	100	78	100

⁴ SPSS. Release 11.0.01. Standard version. Copyright SPSS Inc. 2001.

Anthro 1.02. Nutrition Division. Center for Disease Control (USA) in collaboration with the Nutrition Unit of the World Health Organization (WHO). Atlanta, 1990.

7.2.3 Cultural connotations

Research was conducted in 8 communities: Huayta Corral, Tupac Amaru, Villa Hermosa, Pucara, Dos de Mayo, Libertadores, Pongos Grande and Allato (see chapter 1). Selected cultural annotation of the highland diet were investigated, particularly of cultural elements underlying the consumption of biodiverse potatoes rather than a single cultivar and the local recognition of food items and potato as class markers. The study of these cultural annotations was certainly not exhaustive; rather it tried to capture the most obvious cultural elements.

A variety of methods was used, including participant and ethnographic observation, surveys, and workshops. Participant and ethnographic observation was conducted between 2003 and 2006 (Atkinson *et al.*, 2007; Jorgensen, 1989; Spradley, 1980). The consumption and use of diverse potato cultivars was observed in numerous occasions, including in the kitchen domain, at harvests and/or at special occasions. Participatory poverty analysis workshops and surveys were conducted following an adapted "stages of progress" methodology (see Krishna, 2004; Krishna *et al.*, 2004, 2006). Workshops were conducted in each community and in total 256 adult community members participated. In total 236 surveys were conducted with adult men and women belonging to households classified as being poor or non-poor by local criteria. Surveys were conducted by a previously trained team of Quechua speaking fieldworkers. Training was done in Huayta Corral (see Fiege, 2005); therefore results from this community are not included. The study considered different aspects of poverty, yet for the purpose of this article only information related to selected food systems is used.

7.3 Results

7.3.1 Nutritional composition

Fresh and boiled native-floury cultivars after harvest

The dry matter content (%) of the 12 native-floury potato cultivars fluctuated between 20.8 - 38.3% and 24.7 - 33.0% for fresh and boiled tubers respectively. Differences between cultivars concerning their dry matter content are significant (p>0.01; table 7.5). Analysis of variance (ANOVA) indicates that the interaction cultivar x treatment (fresh / boiled) is significant for dry matter content (p>0.01). Analysis of simple effects reveals that this is particularly so for the cultivars: *Ayrampu, Sortijillas, Ritipa Sisan* (table 7.6).

Table 7.5: Analysis of variance for the nutrient content of fresh and boiled tubers (directly after harvest)

Source	df	Dry matter	Energy ^a	Protein	Irona	Zinc
Cultivar	11	45.32 **	1.0 x 10 ⁻⁴ **	10.31 **	0.092 **	15.84 **
Treatment ¹	1	2.06	1.4 x 10 ⁻⁶	0.51	0.000	0.79
Treat. x cult.	11	24.35 **	1.4 x 10 ⁻⁶	0.27	0.002	1.74
Error	48	1.71	7.1 x 10 ⁻⁶	0.42	0.001	1.29
Total	71					
CV	4.6	0.1	7.7	2.9	9.4	
Mean	28.64	381.93	8.37	17.76	12.13	
R ²	0.90	0.78	0.86	0.94	0.77	

^{1 =} fresh or boiled; ** p>0.01; a = data transformed to Log10

No significant differences were encountered for energy, protein, iron and zinc content of fresh versus boiled potatoes (table 7.5). Yet, significant differences (p>0.01) between the different native-floury cultivars were encountered for gross energy, protein, iron and zinc content (table 7.6). The gross energy content of cultivars fluctuated between 374.8 - 386.2 kcal / 100 g and 96.33 - 123.2 kcal / 100 g on dry and fresh weight basis respectively (table 7.6). The crude protein content fluctuated between 6.1 - 10.7 g / 100 g and 1.8 - 3.0 g / 100 g on dry and fresh weight basis respectively. The cultivars Runtus and Yana Puqya presented the highest protein content, both on dry and fresh weight basis. The iron content of the cultivars varied between 9.9 - 23.8 mg / kg and 0.3 - 0.7 mg / 100 g on dry and fresh weight basis respectively. The aluminium content of all samples was low (< 6 mg / kg) indicating there was no iron contamination from soil residues. The cultivar Runtus had the highest iron content on dry weight basis while Chiqchi Pasña showed the highest content on fresh weight basis. Zinc content fluctuated between 9.3 - $15.4 \, \text{mg} \, / \, \text{kg}$ and $0.3 \, - \, 0.4 \, \text{mg} \, / \, 100 \, \text{g}$ on dry and fresh weight basis respectively. The cultivar YanaPuqya showed the highest zinc content, both on dry and fresh weight basis.

Table 7.6: Dry matter, gross energy, crude protein, iron and zinc content of native-floury potato cultivars from Huancavelica

	Dry Ma	Dry Matter (%)	Gross Energy¹ (kcal / 100 g)	nergy¹ 100 g)	Crude Protein¹ (g / 100 g)	rotein¹ 10 g)	=	lron¹	Zir	Zinc¹
	Fresh	Boiled	DWB ²	FWB³	DWB ²	FWB³	DWB ² (mg/kg)	FWB³ (mg/100g)	DWB ² (mg/kg)	FWB ³ (mg/100g)
'Allqa Palta'	27.31 ±	28.71 ±	384.33 ±	109.67 ±	7.09 ±	2.02 ±	9.90 ±	0.28 ±	12.47 ±	0.35 ±
'Ayrampu'	38.30 ±	29.63 ±	382.00 ±	118.17 ±	8.21 ± 0.70	2.51 ±	18.26 ± 2.31	0.63 ± 0.15	12.40 ±	0.43 ±
'Sortijillas'	20.79 ± 0.71	29.98 ±	381.67 ± 0.52	111.17 ± 5.12	6.06 ±	1.76 ± 0.12	10.11 ± 0.67	0.26 ±	12.25 ±	0.31 ± 0.05
'Qori Markina'	24.43 ± 2.16	25.85 ± 0.59	378.83 ±	96.33 ±	9.58 ± 0.88	2.44 ± 0.17	18.79 ± 0.71	0.47 ± 0.04	11.01 ± 0.39	0.28 ± 0.02
'Ajo Suytu'	30.37 ± 1.05	30.34 ± 0.94	381.83 ± 0.98	123.17 ± 10.42	8.13 ± 0.66	2.62 ± 0.27	17.22 ± 2.15	0.52 ± 0.06	9.32 ± 0.93	0.28 ± 0.02
'Puka Wayru'	29.45 ± 0.56	28.13 ± 1.74	382.50 ± 1.05	111.33 ± 5.85	7.69 ± 0.52	2.23 ± 0.11	19.78 ± 1.34	0.57 ± 0.02	11.16 ± 0.91	0.32 ± 0.02
'Sirina'	28.47 ± 1.55	29.56 ± 1.14	382.67 ± 2.80	112.67 ± 9.46	8.68 ± 0.52	2.56 ± 0.20	18.59 ± 1.73	0.54 ± 0.03	13.98 ± 1.52	0.41 ± 0.04
'Ritipa Sisan'	28.67 ± 0.51	33.00 ±	382.83 ± 1.72	118.67 ± 7.69	7.75 ± 0.38	2.41 ± 0.19	18.39 ± 1.31	0.56 ± 0.05	10.71 ± 0.36	0.33 ± 0.02
'Chiqchi Pasña'	31.33 ± 1.61	30.48 ± 2.57	386.17 ± 1.47	121.00 ± 8.22	9.18 ± 0.65	2.87 ± 0.13	22.39 ± 2.73	0.72 ± 0.07	12.31 ± 2.28	0.38± 0.06
'Peruanita'	30.05 ± 0.91	30.43 ± 2.07	382.67 ± 1.21	118.50 ± 2.43	7.45 ± 0.66	2.30 ± 0.18	14.18 ± 0.83	0.43 ±	11.22 ± 0.88	0.34 ±
'Runtus'	25.41 ± 0.51	24.70 ± 0.44	374.83 ± 0.98	103.50 ± 6.69	10.67 ± 0.68	2.95 ± 0.26	23.82 ± 1.81	0.60 ± 0.05	13.33 ± 0.45	0.34 ± 0.01
'Yana Puqya'	26.96 ± 0.67	25.91 ± 0.37	382.83 ± 0.75	108.83 ± 7.28	10.00 ± 0.83	2.84 ± 0.24	21.68 ± 158	0.57 ± 0.04	15.44 ± 0.93	0.41 ± 0.02

1 = values for boiled tubers; 2 = Dry Weight Basis; 3 = Fresh Weight Basis

Boiled native-floury cultivars after storage

The interaction cultivar x storage time was significant (p>0.05) for the dry matter content of boiled tubers (table 7.7). Analysis of simple effects indicates that the following cultivars significantly increased their dry matter content during storage: Ayrampu (T0=29.6%, T1=29.7%, T3=33.1%), Ritipa Sisan (T0=32.0%, T1=29.7%, T2=33.7%) and Peruanita (T0=30.4%, T1=32.0%, T2=35.7%). One cultivar significantly diminished its dry matter content during storage: Sortijillas (T0=30.0%,T1=19.6%;T2=21.0%). Increase of dry matter during storage can occur through water loss (evaporation) while a decrease in dry matter can be assigned to a combination of low rates of evaporation and high rates of degradation of starch. No significant differences concerning the dry matter content during storage were encountered for the other 8 native-floury cultivars.

Variation in the gross energy content during storage depends on the specific cultivar with analysis of simple effects indicating significant differences for the cultivars Runtus (T0=375 kcal / 100g;T1=380 kcal / 100g;T2=360 kcal / 100g) and Peruanita (T0=382 kcal / 100g,T1=386 kcal / 100g, T2=387 kcal / 100g). No significant differences concerning energy content were encountered for the other 10 native-floury cultivars. The overall iron content of the cultivars significantly diminished during storage; yet, at a low rate (T0=18.3±3.8 mg/kg;T1=17.6±4.4 mg/ kg; T2=16.8±4.2 mg/kg). Analysis of variance revealed no significant differences for the protein and zinc contents of boiled tubers after different storage times.

Table 7.7: Analysis of variance for nutrient content of boiled tubers after storage (*)

Source	df	Dry matter	Energy	Proteina	lron ^a	Zinca
Cultivar Time¹ Cult. x time Error Total	10 2 20 66 98	40.302 ** 58.252 ** 2.961 * 1.478	63.667 ** 3.646 10.324 ** 1.808	0.036 ** 0.000 0.003 0.001	0.100 ** 0.015 ** 0.003 0.002	0.043 ** 0.000 0.002 0.001
CV Mean R ²	29.79 4.08 0.86	382.11 0.35 0.88	8.52 3.69 0.85	17.59 3.71 0.89	12.27 3.52 0.83	

^{1 =} after harvest (T0), 90 days after storage (T1), 150 days after storage (T2); *p>0.05; **p>0.01; a = data transformed to Log 10

Boiled unprocessed native-bitter cultivars and boiled white chuño

Table 7.8 presents nutrient content values for boiled unprocessed tubers and boiled white *chuño*. Without exception the gross energy content (kcal / 100g; dry weight basis) of cultivars processed in *chuño* was slightly higher than that of unprocessed tubers. On a dry weight basis, differences between the 9 cultivars concerning the gross energy content of cooked chuño were minimal. On a fresh weight basis, the gross energy content of cooked *chuño* ranged from 86.00 ± 5.57 kcal / 100g (*Ipillu Culebra*) to 138.67 \pm 5.77 kcal / 100g (*Yurag Siri*).

The crude protein content of all cultivars transformed into white chuño was considerably and significantly lower compared to unprocessed tubers. Losses of 48 up to 83% occur after freeze-drying, depending on the specific cultivar. Values of protein content in white chuño ranged from 1.84 up to 4.21 g / 100 g on dry weight basis (table 7.8). The cultivar Puka Qanchillu had the highest protein value when processed into *chuño*, both on fresh $(1.15 \pm 0.07 \text{ g} / 100 \text{g})$ and dry weight basis (4.21 \pm 0.13 g / 100g). The protein concentration of cooked white *chuño* from the 9 cultivars evaluated ranged from $0.49 \pm 0.10 \,\mathrm{g}$ / 100 g (Yana Manwa) to $1.15 \pm 0.07 \,\mathrm{g}$ / 100 g (Puka Qanchillu) on fresh weight basis.

The iron content of most cultivars was very similar before and after processing with the notable exceptions of *Ipillu Culebra* and *Yana Siri* (table 7.8). However, the high iron contents of these cultivars can not be considered as representative because of the disproportionally high aluminium content encountered for both cultivars; this indicates they were probably contaminated with soil residues. The iron content of boiled white $chu\~no$ ranged from 14.62 \pm 1.95 to 20.76 \pm 2.57 mg / kg on a dry weight basis and 0.29 \pm 0.16 to 0.65 \pm 0.07 mg / 100 g on a fresh weight basis. Freeze-drying significantly reduced the zinc content of all cultivars by 69 to 85% (table 7.8). Considerable variation between the different native-bitter cultivars exists. While the zinc concentration in boiled unprocessed tuber samples ranged from 9.85 \pm 0.31 to 22.52 \pm 0.29 mg / kg it fluctuated between 1.79 \pm 0.16 to 5.26 \pm 0.75 mg / kg for boiled white $chu\~no$ (dry weight basis).

Table 7.8: Gross energy, crude protein, iron and zinc content of boiled unprocessed tubers and boiled white chuño samples

Cultivar	Gross En	nergy (kcal / 100 g)	/ 100 g)	Crude P	Crude Protein (g / 100 g)	100 g)	7	Iron (mg / kg)		Zir	Zinc (mg / kg)	
	Boiled tubers (DWB¹)	Boiled chuño (DWB¹)	Boiled <i>chuño</i> (FWB²)	Boiled tubers (DWB¹)	Boiled chuño (DWB¹)	Boiled chuño (FWB²)	Boiled tubers (DWB¹)	Boiled <i>chuño</i> (DWB¹)	Boiled <i>chuño</i> (FWB²)	Boiled tubers (DWB¹)	Boiled <i>chuño</i> (DWB¹)	Boiled <i>chuño</i> (FWB²)
'Yana Manwa'	383.33 ±	394.17 ±	106.00 ±	10.73 ±	1.84 ±	0.49 ±	15.82 ±	14.62 ±	0.29 ±	11.53 ±	1.83 ±	0.04 ±
'Yuraq Lui'	384.00 ±	393.66 ±	91.33 ±	9.10 ±	2.52 ±	0.59 ±	15.72 ±	15.59 ±	0.36 ±	11.92 ±	1.79 ±	0.04 ±
'Kumpus Siri'	384.67 ±	391.88 ±	97.33 ±	11.84 ±	3.79±	0.95 ±	20.30 ±	20.76 ±	0.52 ±	17.00 ±	3.78 ±	0.09 ± 0.00
'Puka Qanchillu'	386.33 ± 0.58	,	107.33 ± 7.51	8.06 ±	4.21 ± 0.13	1.15 ± 0.07	17.36 ±	15.26 ±	0.42 ±	11.63 ±	3.66 ±	0.10 ±
'Yuraq Waña'	383.67 ±	,	120.00 ±	10.20 ±	2.93 ±	0.83 ±	16.05 ±	15.05 ±	0.46 ±	13.17 ±	3.81 ±	0.12 ±
'Yana Waña'	385.67 ±	,	112.67 ± 2.89	9.94 ± 0.27	2.30 ±	0.06 0.06	14.52 ±	15.19±	0.44 ± 0.04	12.08 ±	3.63 ±	0.11 ±
'Yuraq Siri'	376.33 ± 0.58	,	138.67 ± 5.77	14.01 ± 0.62	3.21 ± 0.36	1.12 ± 0.11	21.21 ± 0.82	15.12± 1.39	0.52 ± 0.05	16.28 ± 0.98	2.84 ± 0.19	0.10 ± 0.01
'Yana Siri'	382.67 ± 1.15	,	108.00 ± 6.24	10.58 ± 0.09	2.32 ± 0.13	0.63 ± 0.01	14.16 ± 0.34	23.48 ± 1.89 ¥	0.65 ± 0.07	22.52 ± 0.29	5.26 ± 0.75	0.14 ± 0.02
ʻlpillu Culebraʻ	378.33 ± 3.51	390.17 ± 0.33	86.00 ± 5.57	11.56 ± 1.22	2.60 ± 0.14	0.57 ± 0.02	19.28 ± 0.85	34.80 ± 1.97 ¥	0.76 ± 0.09	9.85 ± 0.31	2.30 ± 0.46	0.05 ± 0.01

· DWB = Dry Weight Basis; * FWB = Fresh Weight Basis; * = high values because of probable contamination of samples with soil residues as suggested by high aluminium content of Yana Siri (20.97 ± 3.26 mg / kg; DWB) and Ipillu Culebra (33.91 \pm 2.88 mg / kg; DWB)

7.3.2 Dietary intake

The surveyed mothers on average were 28 years old, weighed 50.7 kg, measured 1.48 m of length, and had 3 years of formal education (21.4% were illiterate). An average of 70% of the mothers was lactating at the time the survey was conducted. The children had an average age of 20.0 months. A total of 340 children, aged between 4 and 16, participated in the measurement of the overall nutritional status at schools. One out of every four children presented global malnutrition (weight for age). Only 7.1% of the children showed normal height for age ratios, while 20.0% were severely chronically malnourished (stunted). An average of 30.3% was slightly chronically malnourished and 42.6% moderately chronically malnourished (stunted; height for age). The percentage of acute malnutrition (weight for height) was found to be minimal, in accordance with the data from INEI (2000).

Potato was a principal staple in women's diets with an average daily consumption of 839.1 and 645.4g during periods of relative abundance and scarcity respectively (table 7.9). The children's diet was also rich in potato with an average daily consumption of 202.3 g and 165.1 g during both periods of inquiry respectively. During the period of abundance the total diversity of potato cultivars consumed was higher than during the period of relative scarcity, both for women and children: 90 versus 61 cultivars for women and 81 versus 41 cultivars for children. During the period of abundance the native-floury cultivars most consumed, both in terms of quantity and frequency, were *Ajo Suytu* and *Peruanita*. The improved cultivars *Yungay* and *Canchan* were most commonly consumed during the period of scarcity.

In January and February, more than 6 months after the main harvest (*qatun tarpuy* plantings), most households have relatively few native-floury cultivars left for consumption. However, many households obtain a harvest of early producing improved cultivars from the *michka* plantings (small-scale secondary season). Therefore, potato intake was dominated by native cultivars during the period of abundance while improved cultivars were more important during the period of scarcity (table 7.9; fig. 7.1). Levels of consumption of *chuño* were exceptionally low during the period of scarcity. This was a consequence of the absence of frosts during the previous processing season (June - July 2004); this climatic abnormality had caused serve losses of potato being processed into *chuño*.

Table 7.9: Average daily potato intake (g / day) by period enquiry

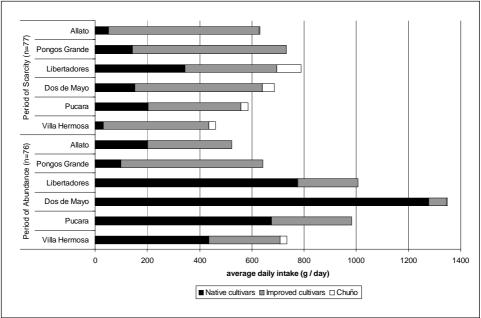
Type of potato	Period of A	Abundance ¹	Period of	Scarcity ²
	Women (n=76)	Children (n=75)	Women (n=77)	Children (n=78)
Native cultivars	543.64	136.29	166.79	55.91
Improved cultivars	284.18	65.65	442.25	99.15
Chuño	5.71	0.39	36.36	10.03
Total	833.54	202.33	645.40	165.09

^{1 =} May - June 2004; 2 January - February 2005

Considerable differences between communities exist concerning the average daily intake of potato by adult women (fig. 7.1). Intake was highest in the communities of Dos de Mayo and Libertadores during the period of abundance with an average intake of 1,348 and 1,007 g / day respectively. In the communities of Villa Hermosa, Pucara, Dos de Mayo and Libertadores the following pattern can be observed: high levels of consumption of native-floury cultivars after the main harvest (period of abundance), a considerable decrease in the average daily intake of potato during the period of scarcity, and an increased importance of improved cultivars compared to native-floury cultivars during the period of scarcity. The reality in the communities of Pongos Grande and Allato is quite different with improved cultivars dominating average daily intake

during both periods of inquiry, no chuño consumption during the period of scarcity, and slightly increased levels of total potato intake during the period of scarcity.

Figure 7.1: Average daily potato intake by weight (g / day) for women by community and period of inquiry



Tables 7.10 and 7.11 provide an overview of the quantitative contribution of the different potato cultivar categories (native-floury, native-bitter = chuño, improved), potato overall and total food consumption to the average daily energy, protein, iron and zinc intake of women and children. The overall consumption of potato contributes significantly to the total intake of all nutrients. Native-floury and improved cultivars complement each other with native-floury cultivars proportionally providing most of the energy, protein, iron and zinc intake from potato during the period of abundance and improved cultivars occupying that same position during the period of scarcity.

After potato, carrots and olluco (Ullucus tuberosus) were the most frequently consumed root and tuber crops during the period of abundance while carrot intake alone was more frequent during the period of relative scarcity. Barley, rice, oats and pastas were the most frequently consumed cereal-based products for women and children during both periods of inquiry, while fababeans and peas were the most frequently consumed legumes for both groups and periods. Green vegetable consumption was very infrequent during both periods. Overall, women and children most frequently consumed onions and garlic. Sacha col or yuyo (Brassica rapa), a weedy vegetable commonly collected, was among the most frequently consumed vegetables during the period of relative scarcity. Overall, frequencies of fruit, meat, milk and egg consumption were very low for both women and children and during both periods of inquiry.

Table 7.10: Average daily energy, protein, iron and zinc intake for women by period of inquiry

Source	Pe	riod of Ab	undance	1		Period of	Scarcity ²	2
	Energy (kcal/day)	Protein (g/day)	Iron (mg/day)	Zinc (mg/day)	Energy (kcal/da	Protein y) (g/day)	Iron (mg/day	Zinc) (mg/day)
Nat. cultivars	642	13.87	2.63	1.85	194	4.30	2.21	0.58
Imp. cultivars	283	6.13	1.42	0.63	472	10.23	0.83	1.64
Chuño	18	0.11	0.19	0.05	39	0.23	0.14	0.02
All potatoes	944	20.11	4.24	2.52	706	14.77	3.18	2.24
Total intakea	2155	49.72	19.11	8.47	2173	56.22	24.31	9.93

^{1 =} May - June 2004; 2 January - February 2005; a = from all food sources

Table 7.11: Average daily energy, protein, iron and zinc intake for children by period of inquiry

Source	Pei	iod of Ab	undance	1		Period of	f Scarcity ²	:
	Energy (kcal/day)	Protein (g/day) (Iron mg/day)	Zinc (mg/day)	Energy (kcal/da	Protein y) (g/day)	Iron (mg/day	Zinc) (mg/day)
Nat. cultivars	161	3.49	0.66	0.47	65	1.41	0.28	0.20
Imp. cultivars	65	1.41	0.33	0.14	106	2.31	0.50	0.37
Chuño	1	0.01	0.01	0.00	11	0.07	0.04	0.01
All potatoes	227	4.91	1.00	0.61	183	3.79	0.82	0.57
Total intakea	616	14.7	5.3	2.43	684	17.9	7.1	3.43

 $^{^{1}}$ = May - June 2004; 2 January - February 2005; a = from all food sources

Figures 7.2 and 7.3 provide an overview of the relative contribution of different food sources to total energy, protein, iron and zinc intake of women and children. Potato provides most of the total energy intake for women (43.8%) and children (36.8%) during the period of abundance while cereals proportionally provide most energy during the period of scarcity. A similar tendency can be observed for protein intake: most protein comes from potato during the period of abundance and from cereals during the period of scarcity. Legumes, meat and dairy products also make important contributions to the total protein intake of women and children. Cereals contribute most iron and zinc for both women and children and periods of abundance and scarcity, followed in importance by potato. Iron and zinc intake from rich sources such as meat is very limited.

The overall diet of women and children as measured in this study is deficient in energy, iron and zinc while sufficient in quantity of protein (table 7.12). Potato provided between 23.0 and 38.6% of the recommended total energy requirements depending on the group (women / children) and period (abundance / scarcity) of inquiry. Potato contributes significant amounts of protein, especially for children, during both periods of inquiry. The potato only covers a small percentage of the total iron requirements of women and children. Potato generally contains high levels of ascorbic acid, which is known to enhance bioavailability of iron (Fair Weather-Tait, 1983). Therefore the contribution of potato to the overall nutritional status may in fact be more important if it is consumed together in the same meal with iron from cereals. Average potato intake contributes 22.6 and 19.6% for women and 7.5 and 7.0% for children of required zinc

intake for the period of abundance and scarcity respectively. This is a small but important contribution, especially for children, considering that the overall diet is severely deficient in zinc.

Figure 7.2: Contribution of food sources to total energy, protein, iron and zinc intake of women

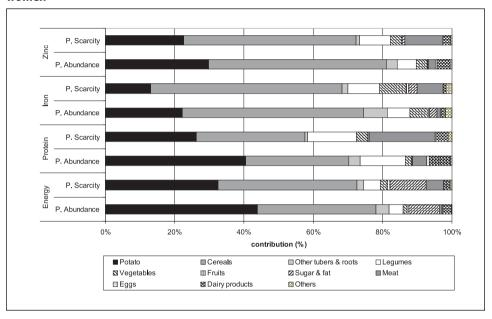


Figure 7.3: Contribution of food sources to total energy, protein, iron and zinc intake of children

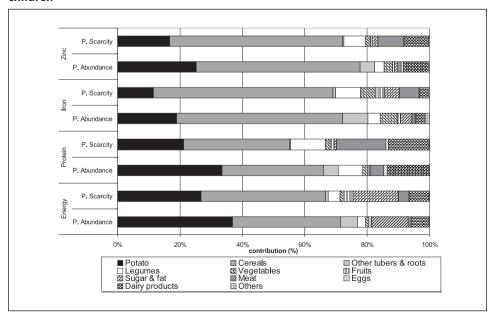


Table 7.12: Coverage of the total food and potato intake compared to recommended requirements

		Period of A	Abundance	,1	F	Period of Re	lative Scar	city²
	Covera total d	<i>-</i>	Covera potat	-	Covera total di	-		age by to (%)
	Women (n=76)	Children (n=75)	Women (n=76)	Children (n=75)	Women (n=77)	Children (n=78)	Women (n=77)	Children (n=78)
Energy	88.7	84.0	38.6	29.2	87.3	85.6	28.7	23.0
Protein	96.4	183.9	38.2	57.8	104.5	193.0	28.0	43.7
Irona	29.5	40.4	6.5	7.7	35.5	54.4	4.9	6.2
Zinca	76.0	29.6	22.6	7.5	85.2	41.6	19.6	7.0

¹ = May - June 2004; ² January - February 2005; ^a based on a low bioavailability scenario

7.3.3 Cultural connotations

Consumption of biodiverse potatoes

Some important differences between the potato and other foods shape the prominent role that diverse potato cultivars have within Huancavelica's food system. First, the potato is an ancestral crop and food. Numerous cultural expressions accompany the cultivation cycle of potato: special competitions for footplough-based land preparations (*yupanakuy*⁶), coca chewing next to the field before hilling, preparation of an earth oven (*pachamanka*⁷) at harvest, among others. Yet, the final goal of the potato management cycle is to have tubers available for consumption. Consumption is embedded within a larger cultural setting of production and follows processes which transform raw ingredients into particular dishes. Second, the potato is one of few staples consumed by highland farmers and is generally on the menu more than once a day. One source of variation within a seemingly monotonous diet is provided by cultivar diversity.

Processes commonly used to prepare potatoes include boiling, steaming, frying, toasting and freeze-drying. Several processes and dishes require a mix of cultivars rather than a single cultivar; it is the inherent diversity and combination of cultivars which is appreciated. Examples include the *pachamanka* (through steaming) and *chuño* (through freeze-drying) from small "leftover" tubers of mixed native-floury cultivars. Homemade *pachamanka* in Huancavelica is a dish which normally contains between 3 to 10 native-floury cultivars. Freeze-dried *chuño* of multiple native-floury cultivars is considered an exquisite type of *chuño* which is exclusively used for home consumption and rarely sold.

However, for other preparations certain "types" of potato cultivars are commonly used. Specific cultivar traits determine their use for specific processes and dishes. An example concerns cultivars used to obtain boiled potatoes for direct consumption and soups or stews. Boiled potato cultivars used for direct consumption should be floury (high dry matter content); commonly referred to in Quechua as "machqa machqa". Soups and stews, however, commonly contain "watery" cultivars (low dry matter content); commonly referred to as "luqlu" by farmers in Huancavelica.

On a very specific level, there are dishes which require particular cultivars. An example is "saqta matr"," a dish commonly served at special occasions; it should contain the cultivar with the same name (Saqta Mati) or cultivars belonging to the Pasña cultivar group (Chiqchi Pasña, Puka Ñawi Pasña, Yuraq Pasña). These particular cultivars have combinations of traits (texture,

⁶ A competition between groups (two men / one woman) to prepare land for potato after prolonged fallow.

⁷ A typical dish from central Peru which involved steaming ingredients (potato, oca, fababeans, etc.) in an oven made of stones and earth.

⁸ A typical dish from Huancavelica: boiled potatoes with meat served on a plate made of a gourd.

taste, odor) which make them preferred for the dish. Specific cultivars are also used for certain nutritional conditions. For example, the cultivars *Yana Puqya* and *Suytu Puqya* are considered to be extra nutritious according to local tradition and recommended for pregnant women or persons recovering from sickness. Further, plant parts other than tubers of particular cultivars are also used in local cuisine. Potato leaves of the native-bitter cultivars *Yuraq Suytu Siri* and *Puka Qanchillu* are frequently used by Chopcca Indians from the communities of Dos de Mayo and Libertadores to give a taste of "charki" (dried meat) to soups.

While different combinations of particular cultivars to be used for distinct processes and dishes constitute one motive underlying the farmer's use of diverse cultivars, there is also an intrinsic value to diversity itself. This is exemplified by the most humble and widely appreciated dish eaten by farmers in Huancavelica: "a bowl of boiled mixed native potatoes" consumed on its own. What may seem simple to the outsider actually is a powerful symbol of both culinary delight and identity for the Quechua household. A meal of mixed cultivars (*chaqru*) is biodiversity transformed into diverse sensory perceptions: color, texture, taste and odor. During the meal each family member carefully picks a tuber satisfying long established preferences, instant curiosity and appetite for variation. The mix of diverse cooked potato cultivars is an expression of Andean diversity in the kitchen. Having the luxury of choosing from a wide array of cooked cultivars is a welcome diversification within a diet dominated by potatoes.

A characteristic component that underlies the consumption of diverse cultivars by farmers in Huancavelica relates to their combined varietal quality traits and related expressions. The repertoire of preference traits associated with varietal quality of particular cultivars is elaborate and includes texture, taste, odor, longevity in storage, among others. Not surprisingly each of these traits is associated with a special vocabulary in the Quechua language. Texture is generally the most obvious trait associated with quality by farmers: the higher the dry matter content, the better the quality. This is one of the main reasons why improved cultivars are considered to be of inferior culinary quality; because of their low dry matter content. Taste and odor are considered important by all farmers; each potato cultivar has a particular taste and smell. When asked for their "favorite" cultivar, farmers were rarely able to specify. Generally they would mention a list of cultivars and their pros and cons when consumed. Longevity in storage influences the repertoire of cultivars farmers will consume throughout the year. Some, such as the cultivars Peruanita and Runtus, only store well for 3 months and have to be consumed first. Others, such as Ayrampu and Yana Pugya, can be stored for up to 6 months and are consumed over prolonged periods. Because diverse native cultivars are generally associated with high quality they are at the same time considered particularly apt to be used to express a sense of community and appreciation. Mixed native cultivars are commonly used as a gift to reaffirm social relationships while sharing a meal of diverse cultivars is considered a special "treat" for those who share the meal.

Potato as a socioeconomic class marker

Workshops and surveys done in 7 communities to define and characterize local definitions of well-being (poor versus non-poor) revealed some insights into the local food culture, including the role of potato. Relative "well-being" as a social construct was defined at the level of each community. Community members themselves defined poor versus non-poor according their own socio-economic environment and concepts. Community profiles were uneven. Yet, in general terms, families with access to off-farm employment were rarely ranked by their own community members as being poor by local standards. The poorest households in rural communities in Huancavelica were frequently families led by single mothers, families with one or more handicapped or severely sick members, and persons of old age abandoned by their direct family. During community workshops farmers (men and women) listed locally available food items / dishes they associated with being poor or non-poor. The consumption of barley gruel and barley

soup were commonly associated with being poor while the consumption of rice, pastas, eggs, meat and vegetables was commonly associated with being non-poor. Unlike other staple food crops, potato was rarely considered either a poor or rich man's crop (table 7.13). With some notable exceptions, it was commonly associated with consumption by all social strata. The consumption of *chuño* was associated with being poor in the communities of Huayta Corral, Tupac Amaru and Pongos Grande. Potato soup was also associated with being poor in the community of Pongos Grande.

Table 7.13: Food items / dishes associated with being poor versus not poor (n=2561)

Community	Foods of the poor	Foods of the non-poor
Allato	Barley gruel, barley soup	Cheese, eggs, milk, meat
Pongos Grande	Barley soup, potato soup, chuño	Eggs, cheese, meat, legumes
Villa Hermosa	Barley soup, zanco (flour with pig fat)	Meat, eggs, vegetables
Pucara	Barley gruel, water from well	Rice, milk, meat, tap water
Dos de Mayo	Barley gruel, barley soup	Fababeans, meat
Libertadores	Barley soup, mashua, weedy	Vegetables, zanco (flour with pig
	vegetables (yuyos, berros)	fat), potato, meat
Huayta Corral	Barley gruel, <i>chuño</i>	Meat, eggs, cheese, rice, pastas
Tupac Amaru	Barley gruel, <i>chuño</i>	Rice, pastas

Source: community workshops in each community; 1 = workshop participants

Poor households cultivated an average of 20 potato cultivars while non-poor households cultivated an average of 49 cultivars. So, families considered as non-poor within their communities maintain and use higher levels of infraspecific diversity. An average of 68.3% of the households classified as poor consumed only two meals a day. In 2005 poor households on average spent S./ 157.00 (\$US 46.72) per month, 52.1% on food. Non-poor household's total monthly spending was higher with S./ 261.66 (\$US 77.88) per month, 43.6% on food. The potato consumed by both poor and non-poor households was generally produced on-farm rather than purchased. However, some of the poor families from the communities of Dos de Mayo and Pongos Grande sold their "high-value" native-cultivars in order to purchase larger quantities of relatively "low-value" improved cultivars.

7.4 Discussion and conclusions

Potato is the indigenous mainstay within high-altitude food systems of Huancavelica, Peru. Species diversity and consequent dietary variability is key to enhanced nutrition. Results from this study suggest that *in-situ* conserved infraspecific diversity can potentially also make a valuable contribution, as specific native potato cultivars are more nutritious than others. Several of the native-floury cultivars contained higher content values for specific nutrients than those reported as representative for native potatoes, based on "yellow potato" (*S. goniocalyx*) in the Peruvian Table of Food Composition (Zavaleta *et al.*, 1996). This includes the cultivars *Runtus* and *Yana Puqya* for protein content (3.0 and 2.8 g / 100 g compared to 2.0 g / 100 g in the food table) and *Chiqchi Pasña* for iron content (0.7 mg / 100 g compared to 0.4 mg / 100 g in the food table).

Traditional storage under highland conditions does not very much affect the nutritional quality of native-floury potato cultivars, with the notable exception of iron content which diminishes at rates lower than 10% during total storage time (5 months). Traditional freeze-drying of diverse native-bitter cultivars results in a product (*chuño*) of inferior nutritional quality when compared with the nutrient content of unprocessed tubers. The energy and iron content of boiled *chuño* remains comparable to that of unprocessed boiled tubers. However, the loss of

protein and zinc is considerable with losses of 48 to 83% for protein and 69 to 85% for zinc. Nevertheless, chuño offers advantages as it can be stored for very long periods, maintains high gross energy contents and converts tubers that are otherwise not consumable because of their high glycoalkaloid content.

The potato is sometimes accused of being a contributor rather than a solution to malnutrition. This because the potato dominates the relatively monotonous diets of rural families in the highlands and is generally considered a source of energy rather than of protein or minerals. However, the data from the dietary intake study confirms that potato is a main staple that sustains rather than inhibits quantitative and qualitative food security for rural households. The potato contributes significantly and positively to the nutritional balance and the recommended requirements for energy, protein, iron and zinc of women and children during periods of relative food abundance and scarcity. The coverage of iron and zinc requirements through potato is limited, yet important for the highland diet which is generally deficient in minerals. Other food categories, especially cereals (barley), also provide substantial contributions to the recommended requirements.

Differences between the communities concerning the role of potato within the diet are likely related to their distinct socioeconomic realties. The high daily levels of potato consumption by adult women from the communities of Dos de Mayo and Libertadores can be partially explained by their relative distance from major urban markets and the maintenance of a strong cultural identity as Quechua Indians. Farmers from both communities predominantly rely on local produce for consumption, even though some households were observed to sell small amounts of native potato cultivars to purchase larger quantities of improved cultivars. Monetary purchase of food is generally restricted to basic ingredients such as salt, sugar and cooking oil. Both communities belong to the ethnically distinct Chopcca Indians, a region where potato is an icon of the indigenous identity. The reality in the communities of Pongos Grande and Allato is guite different. Most notably because households predominantly consume improved cultivars throughout the year while chuño is not consumed at all. Households from Pongos Grande are renowned for the quality of the native-floury cultivars they produce and commonly sell their produce at the semi-urban Lircay market to purchase improved cultivars at lower prices. Many households from Allato have direct relatives working for regional mining companies and purchase improved cultivars on the market. Farmers from both communities do not grow nativebitter cultivars for chuño processing.

Native-floury and improved potato cultivars complement each other well within the food system. Each cultivar category occupies an essential role providing food at different moments in time. Diverse native-floury cultivars provide the bulk of the potato consumed in May and June during the main harvest season while improved cultivars supply fresh tubers and essential nutrients during the months of January and February when longer cycle native-floury cultivars are still growing. Surprisingly, native-bitter cultivars in the form of chuño were not an important food source in terms of their contribution to the average daily intake during the period of relative food scarcity. However, this was probably an atypical situation and a consequence of the absence of frost during the previous processing season (June 2004).

Malnutrition is a serious problem in the communities with 20% of the children severely chronically malnourished and 42.6% moderately chronically malnourished. Some regional food donation programs still consider protein a priority. However, contrary to common perception, malnutrition in Huancavelica is not a protein problem. It is principally a micronutrients problem, but also a problem of total energy coverage. Minerals are not contributed in sufficient quantities by the standard diet and this study shows that total food intake only accounts for 40.4 to 54.4% of the iron and 29.6 to 41.6% of the zinc recommended requirements for children. This is a direct consequence of the lack of meat, milk, egg, fruit and vegetable intake. The consumption of these products is almost negligible.

Food system interventions aimed to reduce levels of malnutrition and improve the overall nutritional situation of children and adult women in Huancavelica should be thought through thoroughly. Farmers are not passive recipients of knowledge and technology from outside. Rather, they continuously modify knowledge and practices to fit these in with tradition and new realities. Interventions by outsiders should build on this potential and involve farmers in reinventing their local food systems to make them more nutritious. There is certainly no lack of potential options to combat malnutrition. However, interventions should preferably be constructed bottom-up taking local food culture into account, build on the lessons provided by numerous previous and ongoing interventions throughout Huancavelica, and part from the concept of food sovereignty making the best possible use of local resources rather than foment long-term dependency on outside aid.

Education about nutritional needs is one important component that can help farmers modify cropping systems and diets to include more nutritious foods. A range of interventions can be considered, including the use of nutritious native Andean crops such as quinoa (*Chenopodium quinoa*), maca (*Lepidium meyenii*) or tarwi (*Lupinus mutabilis*), the promotion of small livestock such as guinea pigs, rabbits and chickens, the introduction of greenhouses and vegetable cropping, food supplementation for the most vulnerable population (children), among other options. The challenge is to work with farmers on a diverse range of options and develop robust local food systems that not only provide more nutritious food but do so in a culturally appropriate way that strengthens the ecological and genetic diversity that characterizes the Andes.

The consumption of diverse potato cultivars is entangled with cultural constructions of meals and local perceptions of preference traits and quality. How Andean farmers consume potatoes is comparable to how the France consume cheese or the Italians pasta. The potato is historically embedded into the region's food culture. Households in Huancavelica consume numerous potato cultivars rather than a single cultivar because different dishes either require a mix of cultivars or some specific cultivars. Further, cultivar diversity itself is an established and appreciated diversification within a diet dominated by potatoes. Indeed, a large repertoire of combined preference traits associated with varietal quality is offered by a pool of cultivars rather than a single genotype.

The potato itself, as a food item and species, is neither considered a crop of the poor nor of the rich. Potato is eaten by everybody and as such, at least at the surface, not an obvious class marker. However, at a deeper level certain dishes or products and the overall cultivar diversity grown and used by a household do mark regional perceptions of relative wealth. Potato soup or *chuño* can, in specific contexts, be considered as food of the poor. This is likely related to the fact that soups are generally not rich in potato, but serve to "fill the stomach". Freeze-dried *chuño* is generally available when few other foodstuffs are in store and therefore commonly consumed by those who have few options to acquire anything else during periods of hardship. Interestingly, the research shows that households locally recognized as non-poor grow and use more than twice the amount of potato cultivars compared to their poor counterparts from the same communities. This suggests that the use of a large number of cultivars (49 on average) is a "luxury" of households that are "better off". Nevertheless, households locally considered poor still maintain and use an appreciable number of cultivars (20 on average).

Conclusions: implications for externally driven R&D-oriented in-situ conservation and areas of future research

Stef de Haan¹

¹ International Potato Center (CIP), Avenida La Molina 1895, Lima 12, Peru, s.dehaan@cgiar.org

This chapter highlights the main conclusions and provides answers to the research questions posed in chapter 1 of this thesis. It does so by taking the different system levels explored throughout the thesis into account: from alleles, cultivars, and botanical species up to their placement within the landscape, as well as the overarching links to seed and food systems. The dimensions of time and space are inferred upon by discussing change processes within the Andean environment and their drivers. The chapter also reflects upon implications for externally driven R&D-oriented in-situ conservation efforts which seek to support dynamic and ongoing farmer-driven conservation. Further, selected priority areas of future research are identified and, where appropriate, links to other parts of the Andes are drawn.

8.1 Conservation of species and cultivars

8.1.1 Species, cultivar and allelic diversity

This study shows that farmers maintain all the cultivated potato species previously reported for Huancavelica (Ochoa, 2003), except Solanum phureja. The latter seems to have been subject to regional species loss. Collectively farmers maintain at least 557 morphologically and 406 genetically unique native cultivars belonging to S. goniocalyx, S. stenotomum, S. chaucha, S. juzepczukii, S. tuberosum subsp. andigena and S. curtilobum, thus confirming the region's importance as a "hotspot" of both species and cultivar diversity. All species, with the exception of the bitter S. juzepczukii and S. curtilobum, were encountered in each of the eight research communities. The bitter cultivated species were not encountered in the communities of Pongos Grande and Allato where freeze-dried *chuño* is generally not consumed. This confirms the importance of use rationales for farmer-driven *in-situ* conservation (chapter 7).

Overall regional allelic diversity is well represented and preserved at the level of locally-recognized individual farmer families, independently whether the farmer family maintains medium or large-size cultivar stocks (chapter 2). However, cultivars are arguably the basic conservation unit for *in-situ* conservation, both for farmer and externally driven efforts, as they are the tangible folk taxonomic entity farmers recognize (chapter 3), have an intrinsic value on their own as unique genotypes which are historically and culturally used by Andean communities, and are easier to characterize under field conditions as compared to their inherent allelic diversity. Farmer family cultivar stocks in particular communities tend to be much more diverse than in others (chapters 2 and 4). This has implications for externally driven R&D-oriented *in-situ* conservation projects in the sense that targeting becomes increasingly important. While the selection of communities will depend on the total size of a community's cultivar pool in combination with the number of families maintaining diverse cultivar stocks, the prioritization of genotypes and inherent allele diversity will ideally depend on their relative abundance.

8.1.2 Genetic erosion and changing cultivar pools

Considerable overlap exists among the alleles present in the contemporary regional in-situ collection maintained by farmers in Huancavelica and CIP's geographically restricted core exsitu collection from central Peru. This contradicts the common notion that genetic erosion of potato in the Andes is severe and widespread (e.g. Fowler and Mooney, 1990; Ochoa, 1975). However, an underexplored difference between the central-southern and northern Andes seems to exist. In the northern Andes, particularly in Ecuador, cultivar loss and consequent genetic erosion of potato is frequently reported (Forbes, pers. comm.; Monteros, pers. comm.; Weismantel, 1988). Therefore, in order to provide real evidence of possible genetic erosion, future research should ideally prioritize the structural comparison of in-situ versus ex-situ cultivar and molecular diversity in regions where diversity is known to have existed in the past and where genetic erosion is considered a threat. At the same time, if genetic erosion is detected, it will be important to identify the underlying processes. It also seems worthwhile that future research looks deeper into the specific factors underlying apparent species loss of S. phureja. Loss of this particular species has also been reported in other parts of the Peruvian Andes (Salas, pers. comm.; Zimmerer, 1991a, 1992). S. phureja's distinct features, such as its traditional cultivation in areas below 3,400 m and short tuber dormancy, may be related to its rapid loss.

This study also shows that farmers grow numerous cultivars which are not necessarily present in CIP's ex-situ collections. Unique potato cultivars or genotypes shaped by particular allele combinations abound in Huancavelica (chapter 2). Though some of these cultivars may be cosmopolitan and thus covered within CIP's ex-situ collection by accessions of a geographical origin other than central Peru, the contemporary overall structure of the regional cultivar pool also suggests that farmer-driven in-situ conservation is dynamic and likely subject to cultivar turnover through seed flows, evolution via gene flows or mutations. The actual processes driving temporal change within regional cultivar pools are still little understood and represent an exciting area of future research. It will be valuable to obtain a better understanding of the relative contribution of long-term cultivar turnover and evolutionary processes on the temporal dynamics and changing composition of regional cultivar pools. Little real evidence exists for ongoing crop evolution under in-situ scenarios, even though the evolutionary process is often considered to represent a main added-value of on-farm conservation.

8.1.3 Future documentation

The high levels of infraspecific diversity maintained in the department of Huancavelica are

comparable to other parts of the central-southern Peruvian and Bolivian Andes where farmers are also known to conserve hundreds of native cultivars (see Cosio Cuentas, 2006; Hancco *et al.*, 2008; Pérez Baca, 1996; Terrazas and Cadima, 2008; Ugarte and Iriarte, 2000; Zimmerer, 1996). Much of the management of these geographically distanced cultivar pools takes place under comparable conditions at high altitude following a single predominant annual cropping calendar with mixtures (*chaqru*) being grown in scattered fields by indigenous farmers. However, beyond these generalities, little is known about the molecular and morphological relatedness (uniqueness versus overlap) of cultivar populations by department. A clear need exists to develop a detailed baseline study of the contemporary spatial distribution of alleles and cultivars throughout the Andes so that the crop conservation community knows what is present in the field and how cultivar populations maintained by farmers in different highland regions relate to each other. A structural inventory at such a scale would have to be done applying uniform procedures for characterization so that datasets are comparable. Expected outcomes would include catalogues, databases, detailed geographical distribution maps and knowledge of relative cultivar and allele abundance including endemism¹.

8.2 Interface between farmer and formal classification

8.2.1 Folk and formal taxonomy

Folk taxonomy of Andean potatoes in Huancavelica recognizes at least 5 ranks and numerous taxa. A reasonable, albeit imperfect, overlap exists between folk taxonomy (folk specific and varietal taxa) and formal systems of characterization based on morphological descriptor lists and microsatellite markers (chapter 3). While formal taxonomy is predominantly concerned with botanical species, folk taxonomy of the cultivated potato typically focuses on infraspecific diversity with large numbers of taxa being recognized by farmers at the folk specific and varietal level. This implies that folk taxonomy of the cultivated potato can in principle be considered an appropriate system to obtain an overall impression of the richness of those conservation units of interest for *in-situ* conservation (cultivar groups and cultivars). Nevertheless, formal tools of characterization should also be adopted by R&D-oriented *in-situ* conservation projects as naming practices within and among Andean communities are generally not coherent for uncommon genotypes of priority interest for conservation efforts.

8.2.2 Folk descriptors and nomenclature

This study shows that farmers are well able to classify their cultivar stocks without exposing tubers through the use of 22 plant descriptors (above-ground plant parts). Additionally, farmers use 15 folk descriptors for tubers. Future research could try to build on this indigenous knowledge system and validate the additional use of selected folk descriptors for the formal characterization of infraspecific diversity. The nomenclatural system of cultivar naming is guided by a consistent logic with primary cultivar names (nouns) generally referring to a folk specific taxon through predominant metaphorical reference to tuber shape and secondary cultivar names (adjectives) predominantly providing direct reference to tuber color. This basic linguistic principle of the potato's indigenous biosystematics as confirmed in this study (chapter 3), particularly at the increasingly exclusive levels of folk specific and varietal ranks, also underlies farmer classification in other regions. This becomes apparent when one observes regional lists of cultivar names (e.g. Cosio Cuentas, 2006; Soukup, 1939; Terrazas and Cadima, 2008).

Ornithologists set particularly high standards for baseline knowledge about the in-situ distribution of bird species, including knowledge about their distribution, endemism and vulnerability (see Schulenberg et al., 2007). Obtaining a comparable level of knowledge for native potato cultivars poses an ambitious but necessary target for crop conservationists.

8.3 Annual spatial patterns of conservation

8.3.1 Time: cropping and labor calendars

Contemporary annual spatial management of potato infraspecific diversity in Huancavelica is characterized by the existence of one predominant cropping season, field scattering practices, and generally versatile cultivars being environmentally managed for their combined resistance traits rather than habitat restrictiveness. Two complementary potato cropping calendars exist (chapter 4); however, farmers predominantly rely on a single annual cropping season and about the only flexibility built into the calendar of the so-called "big planting" (qatun tarpuy) relates to the spread of labor peaks through the use of different footplough-based tillage systems. Even though the main cropping season lasts for 6 months, farmers have limited flexibility concerning the temporal management of native potato cultivars: most have long growing cycles (150-180 days) and their cultivation is generally rain-fed. Dependence on a single predominant cropping season, even with spatial risk management through field scattering, means that farmers are relatively vulnerable to biotic and abiotic stress which can potentially lead to severe production losses (chapter 7). With increased worldwide interest in zero and minimal tillage systems for conservation agriculture and few technologies available for the cultivation of potato under such management schemes, it seems worthwhile for future research to look deeper into the benefits and adaptive potential of Andean tillage systems beyond labor distribution, including the quantification of their ability to prevent erosion, build-up soil organic matter and store carbon.

8.3.2 Space: the cropping environment

Native-floury, native-bitter and improved potato cultivars, each represented by a different set of cultivated potato species, show considerable overlap concerning their altitudinal distribution patterns. The notion that these cultivar categories occupy separate production spaces (so-called "altitudinal belts") is rejected as results show that differences between the altitudinal medians for areal distribution of the categories by altitude are modest (chapter 4). Annual field scattering practices resulting in households planting numerous spatially dispersed potato fields is a consequence of combined rationales, including differential management of cultivar categories (native-floury, native-bitter, improved), overall risk avoidance, and inheritance regimes fomenting land fragmentation. Depending on the community, households annually crop an average of 3.2 to 9.1 potato fields measuring between 660 to 1,576 m² and containing up to a hundred cultivars per field. This study shows that most native cultivars are versatile (chapter 4), producing well in several altitude-differentiated agroecologies rather than being adapted and restricted to a narrow microhabitat. Neither the management of high levels of diversity managed by farmers nor field scattering is a direct consequence of niche adaptation. Rather, it is suggested that farmers conduct annual spatial management by deploying combined tolerance and resistance traits imbedded in particular cultivar combinations (single cultivar stands or mixtures) in order to confront the predominant biotic and abiotic stresses likely to be present in different agroecologies. Andean farmers manage GxE adaptation for overall yield stability rather than fine-grained environmental adaptation of native cultivars. Future research could try to provide more evidence for this apparent logic through research on the effect of specific biotic and abiotic stresses on complete cultivar mixtures (chaqru stands) compared to counterfactual single cultivar stands. Similar research has been suggested and done for late blight (Phytophthora infestans) involving relatively few potato species and cultivars representing host diversity (Finckh et al., 2007; Garrett and Mundt, 2000; Garrett et al., 2001; Phillips et al., 2005). The effect of traditional cultivar mixtures and their possible inherent resilience to confront stresses, such as Andean weevil (Premnotrypes spp.), frost, hail or drought, have been little investigated.

8.3.3 Adapting to a changing environment

Climate change in the Andes is expected to increase the levels of stress from drought, frost, hail, pests and diseases (Barclay, 2008; Bradley et al., 2006; Hijmans, 2003; Vuille et al., 2003). Therefore it is important that externally driven in-situ conservation efforts support farmers to counteract possible negative impacts. Adapted temporal and spatial management will become increasingly important for highland farmers and while new technologies such a small water-harvesting schemes may increase farmer's flexibility (out-off-season cultivation, expanded secondary season: michka), it is also probable that adaptation mechanisms may be imbedded within farmers' own diverse cultivar pools where traits such as earliness, drought resistance and frost tolerance are likely to be present. The potential use of in-situ conserved genetic diversity towards climate change adaptation and consequent temporal and spatial shifts in cropping patterns pose necessary and challenging areas of future research.

8.4 Land use and conservation

8.4.1 Tendencies

Growth of the potato cropping area in Huancavelica between 1995 and 2005 is spearheaded by improved cultivars and possible because of reduced fallow periods on existing land in combination with the expansion of the agricultural frontier toward pasture lands at ever higher altitudes. This study shows that areal growth is particularly fast between 3,900 and 4,350 m and that fallow periods at these extreme altitudes are relatively long compared to fallow of fields at lower altitudes (chapter 5). Land use tendencies show there is no evidence for a straightforward replacement of one cultivar category by another resulting in the replacement of infraspecific diversity. The cropping area dedicated to genetically diverse cultivar mixtures (*chaqru*) tended to be more or less stable between 1995 and 2005 with a maximum decrease of 23% (2002) and increase of 31% (2005) compared the average area over the 11-year period. Ongoing and future research on *in-situ* conservation of Andean crop genetic resources should ideally continue to consistently monitor the spatial (re)arrangements of both wild and cultivated species and cultivars in order to obtain a better understanding of how climate change, human population pressure, intensified land-use and other factors will potentially affect the patterning of genetic diversity within changing agricultural landscapes.

8.4.2. Rotations

Traditional sectoral fallow systems containing high levels of infraspecific diversity have, with few exceptions, largely disintegrated and disappeared in Huancavelica between 1975 and 2005. This reflects a common trend throughout the southern Peruvian Andes (see Mayer, 2002; Orlove and Godoy, 1986; Zimmerer, 2002). Nowadays, the spatial patterning of potato genetic diversity within the agricultural landscape is increasingly characterized by patchy distribution patterns. This tendency, in combination with increased land-use intensity or decreased fallowing rates, is likely to add to higher pest and disease incidences and reduced soil fertility which, in turn, may increase the overall pressure on infraspecific diversity. R&D-oriented *in-situ* conservation efforts can potentially support diversity-rich farmers through the participatory evaluation and dissemination of technological options for integrated pest, disease and fertility management of potato so that intensification can occur sustainably. At the same time, with increased pressure on permanent highland pastures to be incorporated as new and relatively fertile agricultural land and with livestock populations likely to remain constant, there is a need for the R&D community to explore how the predominant potato - grain based rotation designs can be made

more efficient through inclusion of cultivated pastures and possibly even nitrogen fixing legumes. Studying the potential of replicating community-based innovations which allow sectoral fallow systems to survive successfully and adapt to the need for more individualistic intensified household-based cropping schemes may eventually result beneficial for communities struggling to maintain common field agriculture.

8.5 Farmer seed systems

8.5.1 Storage

The separate storage of improved, native-floury and native-bitter cultivars within farmer seed stores is a consequence of the different crop management requirements these cultivar categories have. The storage of different seed lots also reflects the overall structure of infraspecific diversity and the direct links between seed lots versus field plots with physically separated lots of native-floury cultivars, including complete cultivar mixtures (*chaqru*), being particularly abundant in potato seed stores in Huancavelica. Sampling of farmer seed stores can provide adequate preliminary insight into the levels of infraspecific diversity farmers maintain and the relative abundance of particular cultivars.

8.5.2 Seed health

Understanding and monitoring the seed health bottlenecks of farmer seed systems is essential so that integrated seed management interventions can be intelligently targeted. Seed health of farmer conserved cultivar stocks in Huancavelica is affected by *Diabrotica* leaf beetle and contact transmitted viruses (APMoV, PVX) while aphid and powdery scab transmitted viruses (PMTV, PLRV, PVY) are of limited importance. Externally driven R&D-oriented *in-situ* conservation efforts should ideally enhance the capacity of biodiversity rich farmers to improve potato seed health for APMoV and PVX through simple practices such as positive selection and roguing. There are several interesting and relevant research areas of farmers' seed health management in the Andes which merit closer attention, including seed degeneration studies with native cultivars at different altitudes in order to determine the effect of the environment and climate change on rates of degeneration or even environmentally induced clean-up through natural "thermotherapy".

8.5.3 Seed procurement

Different cultivar categories and specific cultivars are procured through distinct strategies and mechanisms with both monetary and non-monetary exchange between farmers and at regular markets playing an important role in Huancavelica. During normal years without extreme events seed exchange of native-floury cultivars is practiced by few households and characterized by a limited number of transactions involving small quantities of seed of few cultivars covering relatively short distances. Native-bitter and uncommon native-floury cultivars are rarely exchanged and generally reproduced year after year by the same households that maintain them. With a comparatively high percentage of households dedicated to provision rather than acquisition and average volumes provided being higher than those acquired, high-altitude diversity-rich communities tend to be net seed exporters. Regular markets typically provide relatively large volumes of seed of a few common native-floury and improved cultivars rather than high levels of infraspecific diversity. Biodiversity seed fairs have the potential to provide small volumes of highly diverse uncommon cultivars, but competition often impedes exchange. There is a clear need for externally driven *in-situ* conservation efforts to rethink the organization of biodiversity seed fairs so that they provide real incentives for biodiverse seed exchange.

8.5.4 Seed system resilience

The farmer seed system's resilience and capacity to annually widely supply and distribute infraspecific diversity and respond to acute regional seed stress is limited. The farmer seed system can partially respond to seed stress with seed being provided through regular markets, agricultural fairs, payment in kind and farmer-to-farmer exchange, but if seed shortages are regional and severe the farmer seed system is not likely to be able to fulfill total demand. The same is true for government-organized seed donations which can become an important seed source during periods of severe seed stress. Even though donations are important in terms of volume, they are not necessarily able to cover total demand. Complete recovery of seed volumes and cultivar portfolios after a severe regional shock under the current farmer seed system scenario is likely to take several years and continued shocks may indeed impede the farmer seed system to fully recover. With severe shocks likely to become more frequent in the light of climate change it is important that future research continues to monitor regional cultivar portfolios. So-called repatriation of ex-situ conserved native germplasm of identical geographical origin can provide an adequate backup to the farmer's seed system after severe regional shocks. Such interventions can effectively link ex-situ and in-situ conservation, components of formal seed systems (e.g. in-vitro multiplication) and farmer seed systems (e.g. in-field multiplication), and simultaneously stimulate active links between researchers, development agents and farmers.

8.5.5 Linking formal and farmer seed systems

Farmer seed systems determine the temporal and spatial patterning of genetic variability from one season to the next. They are vital for the reproduction of the high levels of infraspecific diversity maintained by farmers in Huancavelica and throughout the central-southern Peruvian Andes. Current seed regulations in Peru impede native cultivars from entering more formalized seed system schemes, even though it is well established that both so-called formal and farmer seed systems have their strengths and weaknesses (e.g. Thiele, 1999). There is a need to start a policy debate and design adequate adapted regulations which strengthen rather than impede linkages between farmers' and formal seed systems. Farmer seed systems represent the dominant functioning model in the Andes and should ideally be strengthened through informed interventions targeting their selected weaknesses (e.g. elements of seed health and provision identified by this study). Additionally, stimulating the production and provision of Quality Declared Seed (QDS; FAO, 2006) of diverse and uncommon cultivars may be a viable scheme of linking formal and farmer seed systems with the potential to ultimately increase the household income of biodiversity-rich farmers.

8.6 Food systems

8.6.1 Nutritional composition

Genetic diversity is also expressed in nutritional variability of native cultivar pools and this study shows that some native-floury cultivars contain higher levels of protein and minerals than others. Selected native-floury cultivars even contain higher content values for specific nutrients (protein, iron) as compared to common reference values (chapter 7; Zavaleta *et al.*, 1996). The human intake of complementary combinations, such as cultivars rich in iron together with cultivars rich in vitamin C, can possibly enhance bioavailabity. Native-bitter cultivars lose nutritional value when processed into *chuño*; particularly the protein and zinc content is negatively affected by traditional freeze-drying (chapter 7; Burgos *et al.*, *forthcoming*). However, *chuño* can be stored for long periods while maintaining high levels of gross energy and thus potentially be a vital food source during times of overall food scarcity.

8.6.2 Dietary intake and nutrition

Research on dietary intake in Huancavelica shows that the potato contributes positively to the recommended requirements for energy, protein and minerals of women and children during periods of food abundance and scarcity. Interestingly, improved and native-floury cultivars complement each other as each category provides the bulk of potatoes consumed at different moments in time: native-floury cultivars during periods of relative food abundance and earlyproducing improved cultivars during periods of relative food scarcity. The highland diet is heavily dependent on staple foods, particularly potato and barley, and generally short in vegetable, fruit, meat and milk intake. Malnutrition in Huancavelica is primarily a consequence of micronutrient deficiency and secondarily of insufficient total energy coverage. Potential food system interventions aimed at enhancing the quality of the highland diet and reducing malnutrition should ideally strengthen local food sovereignty making the best possible use of locally available resources rather than create dependency on outside aid. Development efforts have a considerable array of potential options available, including promoting nutritious underexploited native Andean crops, rearing small livestock and practicing horticulture in greenhouses, but most importantly they should actively involve farmers, particularly women, in enhancing local food systems.

8.6.3 Cultural connotations

The potato is historically imbedded into Andean food culture. As a food item and species it is not a strong class marker as both the poor and the rich in Huancavelica commonly consume potato. However, certain dishes or products and the overall cultivar diversity used by a household do mark regional perceptions of relative wealth. The consumption of diverse rather than single native cultivars is entangled with cultural constructions of meals and local perceptions of preference traits and quality. It also represents much appreciated dietary variability within the highland diet and likely enhances the overall quality of the diet.

8.6.4 Linking nutrition and biodiversity

Future research on food systems and nutrition could build on the high levels of infraspecific diversity present in Huancavelica. Screening of native germplasm for micronutrient content can be useful for crop improvement efforts which seek to enhance the nutritional value of advanced breeding stocks (see Bonierbale *et al.*, 2007; Burgos *et al.*, 2007). Food intake studies in the Andes applying direct weighing or 24-hour recall should try to take poverty indicators into account when designing the methodology so that linkages can be drawn between the poverty versus nutritional status of the population. In general, links between *in-situ* conserved infraspecific diversity and food systems merit more scientific research emphasizing both cultural and nutritional dimensions. Externally driven R&D-oriented *in-situ* conservation efforts could try and strengthen linkages between on-farm conservation and public health services by putting biodiversity on the map of the formal health system and try and integrate local production system components and knowledge with food-based health interventions.

8.7 Towards effective R&D-oriented conservation.

8.7.1 From policy commitment to practice

Farmer-driven *in-situ* conservation is a dynamic ongoing process and the outcome of diverse livelihood rationales of Andean farmers. Interest and efforts to support the process through externally driven R&D-oriented strategies is a relatively recent phenomenon. Global interest in supporting *in-situ* conservation increased after the Convention on Biological Diversity (CBD) recognized continued on-farm maintenance of traditional cultivars as a critical component of

sustainable agricultural development. Equally, the more recent International Treaty on Plant Genetic Resources for Food and Agriculture (ITPGRFA) also recognizes the importance of supporting the efforts of farmers and indigenous communities in the conservation and sustainable use of crop genetic resources. However, the science and practice of R&D-oriented in-situ conservation lag behind the policy commitments to its implementation. Adequate and sustainable support for in-situ conservation will require a concerted R&D framework, tested conservation practices and methods, as well as strategies for systematizing and disseminating replicable experiences and tools within centers of crop diversity and across agroecosystems.

Although "traditional" crop management has never been static, current rapid cultural, environmental and economic changes are also accelerating changes in farmers' livelihoods and influencing how or whether they cultivate diverse crops. There is a challenge to strengthen bridges between scientific research, development interventions and farmer's needs to sustain dynamic in-situ conservation. However, the objectives of the research, development and farmer communities may not necessarily coincide and complementarities and their use for pro-poor impact have yet to be fully realized while synergies and potential conflicts between farmerdriven and R&D-oriented in-situ conservation of crop genetic resources need to be critically explored. Ultimately, in-situ conservation of crop genetic resources is done by farmers and therefore R&D interventions should be participatory and seriously take farmer rationales and needs into account.

8.7.2 Learning from diverse grassroots experiences

The theoretical, conceptual and developmental framework of R&D-oriented *in-situ* conservation has evolved significantly during the last decade (e.g. Bellon, 2004; Brush, 2004; CIP-UPWARD, 2003, Maxted et al., 2002), but there are still many "unknowns" as to how interventions actually materialize at ground level. During the last decade numerous conceptually different R&D-oriented in-situ conservation projects have been implemented throughout the Peruvian Andes (e.g. De Haan, 2002; Huamán, 2002; Suri, 2005; UNDP-GEF, 2001). Conceptually, interventions range from cultural reaffirmation strategies to market-based approaches (see Grillo et al., 1994; Ishizawa, 2003; Ordinola et al., 2007). Between the extremes of these different paradigms, R&D-oriented in-situ conservation at the grassroots level has been characterized by a mosaic of approaches ranging from seed systems interventions (seed fairs, communal seed banks, repatriation), linkages to tourism (biocultural heritage sites, potato park), capacity building (integrated crop management, curriculum building for primary and secondary education), strengthening use options (nutrition courses, food fairs), among others. Future research should prioritize the exploration of impact pathways and provide evidence of impact. How can interventions allow for continued dynamic change and evolution of farmer maintained infraspecific diversity, yet prevent genetic erosions and cultivar loss due to the livelihood shifts in rural populations? What are the impacts of the existing efforts and approaches on infraspecific diversity and farmer livelihoods? Which approaches do work? Institutional learning from the diverse interventions already implemented throughout the Andes and the diffusion of key lessons is essential for the success of new projects.

References

- Alcorn, J.B. 1995. Ethnobotanical Knowledge Systems: a resource for meeting rural development goals. pp. 1-12. In: D.M. Warren, L.J. Slikkerveer and D. Brokensha (eds.), The Cultural Dimension of Development: indigenous knowledge systems. Intermediate Technology Publications, London.
- Alfaro, J., Figueroa, A. and Monge, C. 1997. Pequeña Agricultura en el Perú: presente y futuro. PACT-Perú,
- Allen, C.J. 2002. The Hold Life Has: coca and cultural identity in an Andean community. Smithsonian Institution Press, Washington.
- Alvarez, N., Garine, E., Khasah, C., Dounias, E., Hossaert-McKey, M. and McKey, D. 2005. Farmers practices, metapopulation dynamics, and conservation of agricultural biodiversity on-farm: a case study of sorghum among the Duupa in sub-sahelian Cameroon. Biological Conservation 121:553-543.
- Almekinders, C. and De Boef, W. (eds.). 2000. Encouraging Diversity: the conservation and development of plant genetic resources. Intermediate Technology Publications, London.
- Almekinders, C. and Louwaars, N. 1999. Farmers' Seed Production: new approaches and practices. Intermediate Technology Publications, London.
- Altieri, M.A., Anderson, M.K. and Merrick, L.C. 1987a. Peasant agriculture and the conservation of crop and wild plant resources. Conservation Biology 1:30-38.
- Altieri, M.A. and Merrick, L.C. 1987b. In situ conservation of crop genetic resources through maintenance of traditional farming systems. Economic Botany 41(1):86-96.
- Anderson, R. and Winge, T. 2008. Success Stories from the Realization of Farmers' Rights Related to Plant genetic Resources for Food and Agriculture. Fridjof Nansen Institute, Lysaker.
- AOAC, 1995. Official Methods of Analysis of the Association of Official Analytical Chemists (15th edition). Helrich K. Ed., Association of Official Analytical Chemists (AOAC), Arlington.
- Arnold, D.Y. and De Dios Yapita, J. (eds.). 1996. Madre Melliza y sus Crias: antología de la papa. HIBOL, Ediciones ILCA, La Paz.
- Ascue Muñoz, R. 2003. El Cultivo Tradicional de la Papa en el Distrito de Lamay. Colegio de Ingenieros del Peru (Consejo Departamental Cusco), Cusco.
- Asociación Urpichallay. 1999. Así Converso con mis Semillas, la agrobiodiversidad en la cuenca del Marcará: una perspectiva campesina. Asociación Urpichallay, Huaraz.
- Atkinson, P. Coffey, A., Delamont, S., Lofland, J. and Lofland, L. 2007. Handbook of Ethnography. SAGE Publications, London.
- Atran, S. 1999. Itzaj Maya Folkbiological Taxonomy: cognitive universals and cultural particulars. pp. 119-204. In: D.L. Medin and S. Atran (eds.), Folkbiology. MIT Press, Massachusetts, 1999.
- Auroi, C. 1985. Mecanismos de difusión y adopción de variedades mejoradas de papa en la sierra central del Perú. pp. 1-30. In: CIPCA (ed.), Seminario Permanente de Investigación Agraria (SEPIA I). Centro de Investigación y Promoción del Campesinado (CIPCA), Piura.
- Aw-Hassan, A., Mazid, A. and Salahieh, H. 2008. The role of informal farmer-to-farmer seed distribution in diffusion of new barley varieties in Syria. Experimental Agriculture 44:413-431.
- Badstue, L.B. 2006. Smallholder Seed Practices: maize seed management in the central valleys of Oaxaca, Mexico. PhD Thesis. Wageningen University, Wageningen.
- Badstue, L.B., Bellon, M.R., Berthaud, J., Ramirez, A., Flores, D, Juarez, X. and Ramirez, F. 2005. Collective action for the conservation of on-farm genetic diversity in a center of crop diversity. CAPRI Working Paper 38. Washington.
- Badstue, L.B., Bellon, M.R., Juárez, X., Manuel, I. and Solano, A.M. 2002. Social Relations and Seed Transaction among Smallscale Maize Farmers in the Central Valley of Oaxaca, Mexico. Economics Working Paper 02-02. International Maize and Wheat Improvement Center (CIMMYT), Mexico.

- Ballón Aguirre, E., Cerrón-Palomino, R. and Chamba Apaza, E. 1992. Vocabulario Razonado de la Actividad Agraria Andina: terminología agraria quechua. Monumenta Lingüística Andina. Centro de Estudios Regionales Andinos Bartolomé de las Casas (CBC), Cusco.
- Ballón Aguirre, E. and Cerrón-Palomino, R. 2002. Terminología Agraria Andina: nombres quechumaras de la papa. Centro Internacional de la Papa (CIP), Centro de Estudios Regionales Andinos Bartolomé de las Casas (CBC), Cusco.
- Bamberg, J. and Del Rio, A. 2005. Conservation of potato genetic resources. pp. 1-38. In: M.K. Razdan and A.K. Mattoo (eds.). Genetic Improvement of Solanaceous Crops: potato (Vol. 1). Science Publishers Inc., Enfield.
- Barandalla, L., Ruiz de Galarreta, J.I., Rios, D. and Ritter, E. 2006. Molecular analysis of local potato cultivars from Tenerife island using molecular markers. Euphytica 152(2):283-291.
- Barclay, E. 2008. Warming Andes stymies Peruvian potato farmers. SF Gate (October 05, 2008), www.sfgate.com/cgi-bin/article.cgi?f=/c/a/2008/10/04/MNTK133AIF.DTL (visited: 05-10-2008).
- Belleza Castro, N. 1995. Vocabulario Jacaru Castellano, Castellano Jacaru (Aimara Tupino). Centro de Estudios Regionales Andinos Bartolomé de las Casas (CBC), Cusco, Peru.
- Bellon, M.R. 2001. Demand and supply of crop infraspecific diversity on-farm: towards a policy framework for on-farm conservation. Economics Working Paper 01-01. International Maize and Wheat Improvement Center (CIMMYT), Mexico.
- Bellon, M.R. 2004. Conceptualizing interventions to support on-farm genetic resource conservation. World Development 32(1):159-172.
- Bellon, M.R., Pham, J.L., Sebastian, L.S., Francisco, S.R., Loresto, G.C., Eresga, D., Sanchez, P., Calibo, M., Abrigo, G. and Quilloy, S. 1998. Farmers' perception of varietal diversity: implications fror on-farm conservation of rice. pp. 95-108. In: M. Smale (ed.), Farmers, Gene Banks and Crop Breeding: economic analyses of diversity in wheat, maize and rice. International Maize and Wheat Improvement Center (CIMMYT), Kluwer Academic Publishers, Massachusetts.
- Bellon, M.R. and Taylor, J.E. 1993. 'Folk' soil taxonomy and the partial adoption of new seed varieties. Economic Development and Cultural Change 41:763-786.
- Bergman, R. and Stroud Kusner, J. 2000. Tierras del Altiplano y Economía Campesina: agricultura en los límites más altos de los Andes del Sur del Perú. Centro de Estudios Regionales Andinos Bartolomé de las Casas (CBC), Cusco.
- Berlin, B. 1992. Ethnobiological Classification: principles of categorization of plants and animals in traditional societies. Princeton University Press, Princeton, New Jersey.
- Berlin, B. 1999. How a Folkbotanical System can be both Natural and Comprehensive: one Maya Indian's view of the plant world. pp. 71-90. In: D.L. Medin and S. Atran (eds.), Folkbiology, MIT Press, Cambridge, Massachusetts.
- Bernbaum, E. 1999. Mountains: the heights of biodiversity. pp. 325-344. In: D.A. Posey (ed.), Cultural and Spiritual Values of Biodiversity: a complementary contribution to the global biodiversity assessment, Intermediate Technology Publications, United Nations Environmental Programme, (UNEP), London.
- Bertonio, P.L. 1612 (reprinted 1984). Vocabulario de la Lengua Aymara. Instituto Francés de Estudios Andinos (IFEA). Centro de Estudios de la Realidad Económica y Social (CERES), Cochabamba.
- Bertschinger, L. 1992. Modeling of potato virus pathosystems by means of quantitative epidemiology: an exemplary case based on virus degeneration studies in Peru. PhD thesis. Swiss Federal Institute of Technology, Zurich.
- Bertschinger, L., Scheidegger, U.C., Luther, K., Pinillos, O. and Hidalgo, A. 1990. La incidencia de virus de papa en cultivares nativos y mejorados en la sierra Peruana. Revista Latinoamericano de la Papa 3:62-79.
- Bonierbale, M., Amoros, W., Burgos, G., Salas, E. and Juarez, H. 2007. Prospects for enhancing the nutritional value of potato by plant breeding. pp. 26-46. In: APA (ed.), Potato, Tuber and Root Crops Improvements for Alleviating Poverty and Hunger in Africa. 7th Triennial Congress of the African Potato Association (Alexandria, Egypt, 22-26 October 2007). African Potato Association (APA), Agricultural Research Center (ACR), University of Alexandria, Alexandria.
- Bonierbale, M., De Haan, S. and Forbes, A. (eds.) 2007. Procedures for Standard Evaluation Trials of Advanced Potato Clones: an international cooperators guide. International Potato Center (CIP), Lima.
- Borgtoft, H., Skov, F., Fjeldså, J., Schjellerup, I. and Øllgaard, B. 1998. People and Biodiversity: two case studies from the Andean foothills of Ecuador. Technical Report 3. Centre for Research on the Cultural and Biological Diversity of Andean Rainforests (DIVA), Quito.
- Boster, J.S. 1986. Exchange of varieties and information between Aguaruna manioc cultivators. Journal of the American Anthropological Association 88(2):428-436.

- Bourliaud, J., Herve, D., Morlon, P. and Reau, R. 1988. Chakitaklla: estrategias de barbecho e intensificación de la agricultura andina. ORSTOM-PISA, Lima.
- Brack Egg, A. 1999. Diccionario Enciclopédico de Plantas Utiles del Perú. Centro de Estudios Regionales Andinos Bartolomé de Las Casas (CBC), Programa de las Naciones Unidas para el Desarrollo (PNUD), Cusco
- Brack Egg, A. 2003. Perú: diez mil años de domesticación. Programa de las Naciones Unidas para el Desarrollo (PNUD), Proyecto FANPE-GTZ, Editorial Bruño, Lima.
- Bradley, R.S., Vuille, M., Diaz, H.F. and Vergara, W. 2006. Climate Change: threats to water supplies in the tropical Andes. Science 312(5781):1755-1756.
- Bretting, P.K. and Duvick, D.N. 1997. Dynamic conservation of plant genetic resources. Advances in Agronomy 61:2-51.
- Brickell, C.D., Baum, B.R., Hetterscheid, W.L.A., Leslie, A.C., McNeill, J., Trehane, P., Vrugtman F. and Wiersema, J.H. (eds.) 2004. International Code of Nomenclature for Cultivated Plants. Acta Horticulturae 647. International Society for Horticultural Science, Leuven.
- Brown, C.H. 1985. Mode of Subsistence and Folk Biological Taxonomy. Current Anthropology 26:43-62.
- Brown, C.R. 2005. Antioxidants in potato. American Journal of Potato Research 82:163-172.
- Brown, K.W. 2001. Workers' health and colonial mercury mining at Huancavelica, Peru. The Americas 57(4):467-469.
- Brush, S.B., 1977. Mountain, Field and Family. University of Pennsylvania Press, Pennsylvania.
- Brush, S.B. 1980. Potato Taxonomies in Andean Agriculture. pp. 37-48. In: D.W. Brokensha, D.M. Warren and O. Werner (eds.), Indigenous Knowledge Systems and Development. University Press of America, Lanham, Maryland.
- Brush, S.B. 1989. Rethinking crop genetic resource conservation. Conservation Biology 3(1):19-29.
- Brush, 1991. A farmer-based approach to conserving crop germplasm. Economic Botany 45(2):153-165.
- Brush, S.B. 1992. Ethnoecology, biodiversity, and modernization in Andean potato agriculture. Journal of Ethnobiology 12:161-185.
- Brush, S.B. 1996. Whose Knowledge, Whose Genes, Whose Rights? pp. 1-21. In: S.B. Brush and D. Stabinsky (eds.), Valuing Local Knowledge: indigenous people and intellectual property rights, Island Press, Washington, D.C.
- Brush, S.B. 1998. Crop diversity in mountain areas and conservation strategies. Revue de Géographie Alpine 4:115-130.
- Brush, S.B. 2000. The Issues of *In Situ* Conservation of Crop Genetic Resources. pp. 3-28. In: S.B Brush (ed.), Genes in the Field: on-farm conservation of crop genetic diversity. International Development Research Centre (IDRC), International Plant Genetic Resources Institute (IPGRI), Lewis Publishers, Boca Raton, Florida.
- Brush, S.B. 2004. Farmers' Bounty: locating crop diversity in the contemporary world. Yale University Press, New Haven.
- Brush, S.B., Carney, H.J. and Huamán, Z. 1980. The dynamics of Andean potato agriculture. Social Science Department Working Paper Series 1980-5, International Potato Center (CIP), Lima.
- Brush, S.B., Kesseli, R., Ortega, R., Cisneros, P., Zimmerer, K.S. and Quiros, C. 1995. Potato diversity in the Andean center of crop domestication. Conservation Biology 9(5):1189-1198.
- Brush, S.B. and Taylor, J.E. 1992. Diversidad Biologica en el Cultivo de Papa. pp. 215-259. In: E. Mayer, M. Glave, S.B. Brush and J.E. Taylor (eds.), La Chacra de la Papa: economía y ecología. Centro Peruano de Estudios Sociales (CEPES), Lima.
- Bukasov, S.M. 1939. The origin of potato species. Physis (Buenos Aires) 18:41-46.
- Burgos, G., Amoros, W., Morote, M., Stangoulis, J. and Bonierbale, M. 2007. Iron and zinc concentration of native Andean potato cultivars from a human nutrition perspective. Journal of the Science of Food and Agriculture 87(4): 668-675.
- Burgos, G., De Haan, S., Salas, E. and Bonierbale, M. *forthcoming*. Protein, iron, zinc and calcium concentrations of potato following traditional processing as "chuño". Journal of Food Composition and Analysis.
- Bussink, C. 2003. GIS as tool in participatory natural resource management. Mountain Research and Development 23(4):320-323.
- Cabieses, F. 1995. Cien Siglos de Pan: 10.000 años de alimentación en el Perú. Consejo Nacional de Ciencia y Tecnología (CONCYTEC), Lima.
- Cahuana, A., Tapia, M., Ichuta, A. and Cutipa, Z. 2002. Gestión del espacio agrícola (aynokas) y agrobiodiversidad en papa (Solanum spp.) y quinua (Chenopodium quinoa Willd.) en las comunidades campesinas de Puno. pp. 286-316. ln: M. Pulgar-Vidal, E. Zegarra and J. Urrutia (eds.), SEPIA IX Perú: el

- problema agrario en debate. Seminario Permanente de Investigación Agraria (SEPIA), Lima.
- Camino, A. 1992. Andean Farming Systems: farmers' strategies and responses. pp. 517-538. In: N.S. Jodha, M. Banskota and T. Partap (eds.), Sustainable Mountain Agriculture: farmers' strategies and innovative approaches (volume 2), International Centre for Integrated Mountain Development (ICIMOD), Kathmandu.
- Campbell, B. and Godoy, R.A. 1986. Commonfield Agriculture: the Andes and Medieval England Compared. pp. 323-358. In: NAP (ed.), Proceedings of the conference on common property resource management. National Academy Press (NAP), Washington D.C.
- Cárdenas, M. 1989. Manual de Plantas Económicas de Bolivia. Editorial Los Amigos del Libro, La Paz.
- Carranza Romero, F. 2003. Diccionario Quechua Ancashino Castellano. Iberoamericana / Vervuert Verlag, Madrid / Frankfurt.
- Carrasco, T. 2003. Cronología de Huancavelica: hechos, poblaciones y personas. Buenaventura, Huancavelica. Celebi-Toprak, F., Watanabe, J.A. and Watanabe, K.N. 2005. Molecular markers in identification of genotypic variation. pp. 115-141. In: M.K. Razdan and A.K. Mattoo (eds.). Genetic Improvement of Solanaceous Crops: potato (Vol. 1). Science Publishers Inc., Enfield.
- Celis, C., Scurrah, M., Cowgill, S., Chumbiauca, S., Green, J., Franco, J., Main, G., Kiezebrink, D., Visser, R.G.F. and Atkinson, H.J. 2004. Environmental biosafety and transgenic potato in a centre of diversity for this crop. Nature 432:222-225.
- Chapin, M., and Threlkeld, B. 2001. Indigenous landscapes: a study in ethnocartography. Center for the Support of native Lands, Arlington.
- Chen, Q. and Hai, L. 2005. An improved technique for high resolution mitotic chromosome studies in Solanum. HortScience 40(1):54-56.
- Chirinos, A. 2001. Atlas Lingüístico del Perú. Ministerio de Educación (MINEDU), Centro Bartolomé de las Casas (CBC), Cusco.
- Christiansen, J. 1967. El Cultivo de la Papa en el Perú. Editorial Jurídica S.A., Lima.
- Christiansen, J. 1977. Las papas amargas: fuente de proteínas y calorías en los Andes. pp. 201-203. In: UNSCH (ed.), Anales del Primer Congreso Internacional de Cultivos Andinos. Universidad Nacional de San Cristóbal de Huamanga (UNSCH), Inter-American Institute for Cooperation on Agriculture (IICA), Ayacucho.
- Cieza de León, P. 1553 (reprinted 1985). Crónica del Perú. Biblioteca de la Historia. No. 59, Editorial Sarpe, Madrid
- CIP (ed.), 2006. Catálogo de Variedades de Papa Nativa de Huancavelica Perú. Centro Internacional de la Papa (CIP), Federación Departamental de Comunidades Campesinas de Huancavelica (FEDECCH), Lima.
- CIP-UPWARD (ed.), 2003. Conservation and Sustainable Use of Agricultural Biodiversity: a sourcebook. Vol. I, II, and III. International Potato Center (CIP) Users' Perspectives With Agricultural Research and Development (UPWARD), Los Baños.
- Coe, S.D. 1994. America's First Cuisines. University of Texas Press, 1994.
- Collins, W.W. and Qualset, C.O. (eds.) 1998. Biodiversity in Agroecosystems. CRC Press, Boca Raton.
- Condori Cruz, D. 1992. Tecnología del chuño. Boletín del IDEA 42(2):70-97.
- Cook, N.B. 1981. Demographic Collapse: Indian Peru 1520-1620. Cambridge University Press, Cambridge.
- Cook, O.F. 1918. Foot-plow agriculture in Peru. Annual Report Smithsonian Institute, pp. 487-491, United States of America (USA).
- Correll, D.S. 1962. The Potato and its Wild Relatives. Texas Research Foundation, Renner.
- Cosio Cuentas, P. 2006. Variabilidad de Papas Nativas en Seis Comunidades de Calca y Urubamba Cusco. Asociación Arariwa, Cusco.
- Cotlear, D. 1989. Desarrollo Campesino en los Andes. Instituto de Estudios Peruanos (IEP), Lima.
- Cotton, C.A. 1996. Ethnobotany: principles and applications. John Wiley & Sons, Chichester.
- Cozzo, D., 2002. Cherokee System of Folk Botanical Classification from the Archival Materials of James Mooney. pp.139-151. In: J.R. Stepp, F.S. Wyndham and R.K. Zarger (eds.), Ethnobiology and Biocultural Diversity: proceedings of the seventh international congress of ethnobiology "Ethnobiology, Biocultural Diversity, and Benefits Sharing", 23-27 October 2000 (Athens, Georgia). International Society of Ethnobiology (ISE), Athens.
- Craig, W.J., Harris, T.M. and Weiner, D. 2002. Community Participation and Geographical Communication Systems. CRC Press, New York.
- Cusihuaman, A. 1976. Diccionario Quechua Cuzco Collao. Ministerio de Educación (MINEDU), Lima.
- CVR, 2003. Comisión de la Verdad y Reconciliación: informe final. Comisión de la Verdad y Reconciliación (CVR), Lima.

- D'Altroy, T.N. 2000. Andean land use at the cusp of history. pp. 357-390. In: D.L. Lentz (ed.), Imperfect Balance: landscape transformations in the Pre-Columbian Americas. Columbia University Press, New York.
- De Acosta, J. 1590 (reprinted 2002). Natural and Moral History of the Indies, Chronicles of the New World Encounter. Duke University Press, Durham.
- De Boef, W. 2000. Tales of the Unpredictable: learning about institutional frameworks that support farmer management of agro-biodiversity. PhD thesis. Wageningen University, Wageningen.
- De Haan, S. 2000. Biodiversidad del complejo de tubérculos andinos: oca (*Oxalis tuberosa*), olluco (*Ullucus tuberosus*), y mashua (*Tropaeolum tuberosum*) en el Nor-Yauyos, Lima-Perú. pp. 225-247. ln: C. Felipe-Morales and A. Manrique (eds.), Agrobiodiversidad en la Región Andina y Amazónica. NGO-CGIAR, Lima.
- De Haan, S. 2002. Sistematización del Proyecto Demostrativo Ambiental "Uso Sostenible de Recursos Fitogenéticos Andinos en el Nor-Yauyos". Sociedad Peruana de Derecho Ambiental (SPDA), Proyecto SENREM, United Stated Development Agency (USAID), Consejo Nacional del Ambiente (CONAM), Instituto Rural Valle Grande (IRVG), Lima.
- De Haan, S., Bonierbale, M., Ghislain, M., Núñez, J. and Trujillo, G. 2007. Indigenous biosystematics of Andean potatoes: folk taxonomy, descriptors, and nomenclature. Acta Horticulturae 745:89-134.
- De Haan, S. and Thiele, G. 2004. *In-situ* conservation and potato seed systems in the Andes. pp. 126-132. In: D.I. Jarvis, R. Sevilla-Panizo, J.L Chavez-Servia and T. Hodgkin, T. (eds.), Seed Systems and Crop Genetic Diversity On-Farm, proceedings of a workshop (Pucallpa, Peru, 16-20 September 2003), Rome.
- De Lucca, M. 1983. Diccionario Aymara Castellano, Castellano Aymara. Comisión de Alfabetización y Literatura en Aymara (CALA), La Paz.
- De la Vega, G. Inca 1609 (reprinted 2005). The Incas: the royal commentaries of the Incas. Andean World Publisher, New York.
- De Molina, C. c.1570-1584 (reprinted 1989). Fábulas y Mitos de los Incas, Crónicas de América. Historia 16. Sanmarti y ca, Madrid.
- De Zárate, A. 1555 (reprinted 2001). Historia del Descubrimiento y Conquista del Perú. Colección Clásicos Peruanos. Pontificia Universidad Católica del Perú (PUCP), Lima.
- Deere, C.D. and León de Leal, M. 1985. Women in Andean Agriculture. Women, Work and Development 4. International Labor Organization (ILO), Geneva.
- Del Rio, A.H., Bamberg, J.B., Huaman, Z., Salas, A. and Vega, S.E. 1997. Assessing changes in the genetic diversity of potato gene banks: *in situ* vs *ex situ*. Theoretical and Applied Genetics 95(1-2):199-204.
- Delgado, L. 1991. Food Aid in Peru: refusal and acceptance in a peasant community of the central Andes. Food and Foodways 5:57-77.
- Denevan, W.M. 2002. Cultivated Landscapes of Native Amazonia and the Andes. Oxford University Press, Oxford.
- Dillehay, T.M. and Kolata, A.L. 2004. Long-term human response to uncertain environmental conditions in the Andes. Proceedings of the National Academy of Sciences 101(12):4325-4330.
- Egúsquiza, B.R. 2000. La Papa: producción, transformación y comercialización. Universidad Nacional Agraria La Molina (UNALM), Asociación de Exportadores (ADEX), Lima.
- Emshwiller, E. 2006. Evolution and Conservation of Clonally Propagated Crops: insights from AFLP data and folk taxonomy of the Andean tuber oca (*Oxalis tuberosa*). pp. 308-332. In: T.J. Motley, N. Zerega and H. Cross (eds.), Darwin's Harvest: new approaches to the origins, evolution, and conservation of crops, Columbia University Press, New York.
- Engels, J.M.M., Ramanatha Rao, V., Brown, A.H.D. and Jackson, M.T. (eds.) 2002. Managing Plant Genetic Diversity. CABI publishing, Wallingford.
- Erickson, C.L. 2000. The lake Titicaca basin: a pre-Columbian built landscape. pp. 311-356. In: D.L. Lentz (ed.), Imperfect Balance: landscape transformations in the pre-Columbian Americas. Columbia University Press, New York.
- Estrada, M. and Dueñas, L. 1992. Nutrición infantil y estado nutricional en la ciudad de Cusco, Perú. Revista Peruana de Epidemiología 5(2).
- Excoffier, L., Smouse, P. and Quattro, J. 1992. Analysis of molecular variance inferred from metric distances among DNA haplotypes: application to human mitochondrial DNA restriction data. Genetics 131:479-491.
- Ezeta, F.N. 2001. Producción de semilla de papa en Latinoamérica. Revista Latinoamericana de la Papa 12:1-14. Fair Weather-Tait, S. 1983. Studies on the availability of iron in potatoes. British Journal of Nutrition 50:15-23.
- FAO, 1992. Manuel sobre Utilización de los Cultivos Andinos Subexplotados en la Alimentación. Food and Agricultural Organization of the United Nations (FAO), Santiago de Chile.

- FAO, 2006. Quality Declared Seed System. FAO Plant Production and Protection Paper 185. Food and Agriculture Organization of the United Nations (FAO), Rome.
- FAO, 2008. FAOSTAT. http://faostat.fao.org/ (visited: 23-02-08). Food and Agricultural Organization of the United Nations (FAO), Rome.
- FAO/WHO, 2002. Human vitamin and mineral requirements. Report of joint FAO/WHO expert consultation. Food and Agricultural Organization of the United Nations (FAO), Bangkok.
- FAO/WHO/UN, 2004. Human energy requirements. Report of joint FAO/WHO/UN expert consultation. FAO Food and Nutrition Technical Papers, Series No. 1. Food and Agricultural Organization of the United Nations (FAO), Rome.
- Favre, H. 1976. Evolución y situación de la hacienda tradicional de la región de Huancavelica. pp. 105-138. In:

 J. Matos Mar (ed.), Hacienda, Comunidad y Campesinado en el Perú, Instituto de Estudios Peruanos (IEP), Lima.
- Feingold, S., Lloyd, J., Norero, N., Bonierbale, M. and Lorenzen, J. 2005. Mapping and characterization of new EST-derived microsatellites for potato (*Solanum tuberosum* L.). Theoretical Applied Genetics 111:456-466.
- Fernández, D. 1990. Pomani: una comunidad del altiplano central. pp. 41-54. In: AGRUCO (ed.), Agroecología y Saber Andino. AGRUCO, PRATEC, Cochabamba.
- Ferraro, E. 2004. Reciprocidad, Don y Deuda: formas y relaciones de intercambio en los Andes de Ecuador. FLACSO, Abya-Yala, Quito.
- Fiege, K. (ed.) 2005. Poverty in Potato Producing Communities in the Central Highlands of Peru. Humboldt Universität, Center for Advanced Training in Rural Development (SLE), Berlin.
- Finckh, M.R., Wolfe, M.S. and Lammerts van Bueren, E.T. 2007. The canon of potato science: 32. Variety mixtures and diversification strategies. Potato Research 50:335-339.
- Fonseca, C., Huarachi, E., Chura, W. and Cotrado, G. 2008. Guía para las Buenas Prácticas de Procesamiento para la Producción Artesanal de la Tunta. Ministerio de Agricultura (MINAG), Centro Internacional de la Papa (CIP), Puno.
- Fossen, T. and Anderson, Ø.M. 2000. Anthocyanins from tubers and shoots of the purple potato, *Solanum tuberosum*. Journal of Horticultural Science & Biotechnology 75(3):360-363.
- Fowler, G. and Mooney, P. 1990. Shattering: Food, Politics and the Loss of Genetic Diversity. University of Arizona Press, Arizona.
- Franc, G.D. and Banttari, E.E. 2001. Mechanically Transmissible Viruses of Potato.p. 159-175. In: G. Loebenstein, P.H. Berger, A.A. Brunt and R.H. Lawson (eds.), Virus and Virus-like Diseases of Potatoes and Production of Seed-Potatoes. Kluwer Academic Publishers, Dordrecht.
- Frank, U., Tapia, M.E. and Maass, B.L. 2002. *In situ* conservation of native potatoes in the Peruvian highlands (abstract). Paper presented at the Deutscher Tropentag (Witzenhauzen, October 9-12, 2002). Witzenhauzen. http://www.tropentag.de/2002/abstracts/links/Maass_1gJTv3Q3.pdf (accessed: 07-03-2008)
- Frankel, O.H., Brown, A.H.D. and Burdon, J.J. 1995. The Conservation of Plant Biodiversity. Cambridge University Press, Cambridge.
- Fries, A.M. (ed.), 2001. De la Chacra al Fogón. Proyecto Andino de Tecnologías Campesinas (PRATEC), Lima. Friis-Hansen, E. 1999. The socio-economic dynamics of farmers' management of local plant genetic resources. CDR Working Paper 99.3. Copenhagen.
- Fuentealba, D.B. 2004. Abundancia, Distribución y Hábitat de las Especies de Papa y Maca Silvestres Presentes en Cuatro Comunidades Campesinas Andinas de Huancavelica y Junín. B.Sc. Thesis (biology). Universidad Nacional Agraria La Molina (UNALM), Lima.
- Gade, D.W. 1975. Plants, Man and the Land in the Vilcanota Valley of Peru. Biogeographica. Vol. 6. Dr. W. Junk B.V. Publishers, The Hague.
- Gade, D.W. and Rios, R. 1972. Chaquitaclla: the native footplough and its persistence in central Andean agriculture. Tools & Tillage: 2(1):3-15.
- Gade, D.W. and Rios, R. 1976. La chaquitaclla: herramienta indígena sudamericana. América Indígena 36(2):359-374.
- Garrett, K.A. and Mundt, C.C. 2000. Host diversity can reduce potato late blight severity for focal and general patterns of primary inoculum. Phytopathology 90(12):1307-1312.
- Garrett, K.A., Nelson, R.J., Mundt, C.C., Chacón, G., Jaramillo, E. and Forbes, G.A. 2001. The effect of host diversity and other management components on epidemics of potato late blight in the humid highland tropics. Phytopathology 91(10):993-1000.

- Gauch, H.G. 1990. Full and reduced models for yield trials. Theoretical Applied Genetics 80: 153-160.
- Gauch, H.G. 1992. Statistical analysis of regional trials: AMMI analysis of factorial designs. Elsevier Publishers, Amsterdam.
- Ghislain, M., Spooner, D.M., Rodriguez, F., Villamón, F., Núñez, J., Vásquez, C., Waugh, R. and Bonierbale, M. 2004. Selection of highly informative and user-friendly microsatellites (SSRs) for genotyping of cultivated potato. Theoretical Applied Genetics 108:881-890.
- Gildemacher, P., Demo, P., Kinyae, P., Nyongesa, M. and Mundia, P. 2007a. Selecting the best plants to improve seed potato. LEISA Magazine 23(2):10-11.
- Gildemacher, P., Demo, P., Kinyae, P., Wakahiu, M., Nyongesa, M. and Zschocke, T. 2007b. Select the Best: positive selection to improve farm saved seed potatoes, trainers manual. International Potato Center (CIP), Lima.
- Godoy, R.A. 1984. Ecological degradation and agricultural intensification in the Andean highlands. Human Ecology 12(4):359-383.
- Godoy, R.A. 1988. Survey of Andean common field agriculture. Culture & agriculture 36:16-18.
- Godoy, R.A. 1991. The evolution of common-field agriculture in the Andes: a hypothesis. Comparative Studies in Society and History 33(2):395-414.
- Goland, C. 1993. Field scattering as agricultural risk management: a case study from Cuyo Cuyo, Department of Puno, Peru. Mountain Research and Development 13(4):317-338.
- Gómez, R. 2000. Guía para las Caracterizaciones Morfológicas Básicas en Colecciones de Papa. International Potato Center (CIP), Lima.
- González Holguín, D. 1608 (reprinted 1989). Vocabulario de la Lengua General de todo el Perú llamada Lengua Qquichua o del Inca. Universidad Nacional Mayor San Marcos, Lima.
- Gose, P. 1994. Deathly Waters and Hungry Mountains: agrarian ritual and class formation in an Andean town. University of Toronto Press, Toronto.
- Graham, M.A. 2003a. Seasonal dietary stress in Peruvian children. Journal of Pediatrics 49:24-27.
- Graham, M.A. 2003b. Adaptation of the weighed food record method to households in the Peruvian Andes and ethnographic insights on hunger. Field Methods 15(2):143-160.
- Graham, R.D., Welch, R.M., Saunders, D.A., Ortiz-Monasterio, I., Bouis, H.E., Bonierbale, M., De Haan, S., Burgos, G., Thiele, G., Liria, R., Meisner, C.A., Beebe, S.E., Potts, M.J., Kadian, M., Hobbs, P.R., Gupta, R.K. and Twomlow, S. 2007. Nutritious subsistence food systems. Advances in Agronomy 92:1-74.
- Grenier, L. 1998. Working with Indigenous Knowledge: a guide for researchers. International Development Research Center (IDRC), Ottawa.
- Grillo, E., Quispe, V., Vásquez, R. and Valladolid J. 1994. Crianza Andina de la Chacra. Proyecto Andino de Tecnologías Andinas (PRATEC), Lima.
- Guamán Poma de Ayala, F. c.1583-1613 (reprinted 1956). Nueva Crónica y Buen Gobierno. Three Volumes. Editorial Cultura, Lima, Perú.
- Guillet, D.W. 1974. The Dynamics of Peasant Decision Making: Quechua communities and the 1969 Peruvian agrarian reform. PhD Thesis. University of Texas, Austin.
- Guillet, D.W. 1979. Agrarian Reform and Peasant Economy in Southern Peru. University of Missouri Press, Missouri.
- Halloy, S., Seimon, A., Yager, K. and Tupayachi, A. 2006. Multidimensional (climate, biodiversity, socioeconomic) changes in land use in the Vilcanota watershed, Peru. pp. 319-334. In: E.M. Sphen, M. Liberman and C. Körner (eds.), Land Use Change and Mountain Biodiversity. CRC Press, Taylor & Francis, Boca Raton.
- Hancco, J., Blas, R., Quispe, M. and Ugás, R. 2008. Pampacorral: catálogo de sus papas nativas. Universidad Nacional Agraria La Molina (UNALM), Lima.
- Harlan, J.R. 1975. Our vanishing genetic resources. Science 188:618-621.
- Harris, G. and Niha, P.P. 1999. Ngâ Riwai Mâori Mâori Potatoes. Working Paper No. 2/99. The Open Polytechnic of New Zealand, Lower Hutt.
- Harrison, R. 1989. Signs, Songs, and Memory in the Andes: translating Quechua language and culture. University of Texas Press, Austin.
- Hastorf, C.A., and Johannessen, S. 1993. Pre-hispanic political change and the role of maize in the central Andes of Peru. American Anthropologist 95(1):115-138.
- Hawkes, J.G. 1947. On the origin and meaning of South American Indian potato names. Bot. J. Linn. Soc. LIII (50):205-250.
- Hawkes, J.G., 1979. Evolution and polyploidy in potato species. pp. 637–646. In: J.G. Hawkes, R.N. Lester and A.D. Skelding (eds.), The Biology and Taxonomy of the *Solanaceae*. Academic Press, London.
- Hawkes, J.G. 1988. The evolution of cultivated potatoes and their tuber-bearing wild relatives. Kulturpflanze 36:189-208.

- Hawkes, J.G. 1990. The Potato: evolution, biodiversity & genetic resources. Smithsonian Institution Press, Washington.
- Hawkes, J.G., 1992. Biosystematics of the potato. pp. 13-64. In: P. Harris (ed.), The Potato Crop. Chapman & Hall, London.
- Hawkes, J.G. 1994. Origins of cultivated potatoes and species relationships. pp. 3-42. In: J.E. Bradshaw and G.R. Mackay (eds.), Potato Genetics. Centre for Agriculture and Biosciences International (CABI), Wallingford.
- Hawkes, J.G. 2004. Hunting the wild potatoes in the South American Andes: memories of the British Empire potato collecting expedition to South America 1938-1939. Nijmegen University, Nijmegen.
- Hawkes, J.R. and Hjerting, J.P. 1989. The Potatoes of Bolivia: their breeding value and evolutionary relationships. Oxford Science Publications, Oxford.
- Henry, H.J. (ed.) 2006. Plant Conservation Genetics. Haworth Press, Binghamton.
- Hernández Bermejo, J.E. and León, J. (eds.) 1994. Neglected Crops: 1492 from a different perspective. Plant Production and Protection Series No. 26. Food and Agricultural Organization of the United Nations (FAO), Rome.
- Herrera, F.L. 1923. Fitolatría indígena: plantas y flores simbólicas de los Inkas. Revista Inca 1(2):440-446.
- Herrera, F.L. 1942. Plantas tropicales cultivadas por los antiguos Peruanos. Revista del Museo Nacional XI(2):179-195.
- Hervé, D., Genin, D. and Riviere, G. (eds.) 1994. Dinámicas del Descanso de la Tierra en los Andes. Institut Français de Recherche Scientifique pour le Développement en Coopération (ORSTOM), Instituto Boliviano de Tecnología Agropecuaria (IBTA), La Paz.
- Heywood, V. Casas, A., Ford-Lloyd, B., Kell, S. and Maxted, N. 2007. Conservation and sustainable use of crop wild relatives. Agriculture, Ecosystems and Environment 121(3):245-255.
- Hidalgo, O.A. 1997. Producción de semilla básica por selección positiva, negativa y clonal. pp. 1-13. In: O.A. Hidalgo (ed.), Producción de Tubérculos-Semilla de Papa: fascículos. International Potato Center (CIP), Lima.
- Hijmans, R. 2003. The effect of climate change on global potato production. American Journal of Potato Research 80:271-280.
- Hijmans, R.J., Spooner, D.M., Salas, A.R., Guarino, L. and De la Cruz, J. 2002. Atlas of Wild Potatoes. International Plant Genetic Resources Institute (IPGRI), Rome.
- Hodgkin, T. and Jarvis, D. 2004. Seed systems and the maintenance of diversity on-farm: introductory remarks. pp. 5-8. In: D.I. Jarvis, R. Sevilla-Panizo, J.L Chavez-Servia and T. Hodgkin, T. (eds.), Seed Systems and Crop Genetic Diversity On-Farm, proceedings of a workshop (Pucallpa, Peru, 16-20 September 2003), Rome.
- Holdridge, L.R. 1967. Life Zone Ecology. Tropical Science Center, San José.
- Horkheimer, H. 1973. Alimentación y Obtención de Alimentos en el Perú Prehispánico. Universidad Nacional Mayor de San Marcos (UNMSM), Lima.
- Horton, D. 1987. Potatoes: production, marketing, and programs for developing countries. Westview Press, Boulder.
- Howard, P.L. (ed.) 2003. Women and Plants: gender relationships in biodiversity management & conservation. Zed Books, London.
- Huamán, Z. 1983. Botánica sistemática, identificación, distribución y evolución de la papa cultivada. Separata para curso de manejo de germoplasma. International Potato Center (CIP), Lima.
- Huamán, Z. 2002. Tecnología disponible para reforzar la conservación "in-situ" de los cultivares de papa tradicionales de los Andes. Revista Electrónica de la Red Mundial de Científicos Peruanos 1(1):1-10.
- Huamán, Z., Golmirzaie, A.M. and Amoros, W. 1997. The potato. pp. 21-28. In: D. Fuccillo, L. Sears and P. Stapleton (eds.), Biodiversity in Trust: conservation and use of plant genetic resources in CGIAR centres. Cambridge University Press, Cambridge.
- Huamán, Z. and Gómez, R. 1994. Descriptores de la Papa para Caracterización Básica de Colecciones Nacionales. International Potato Center (CIP), Lima.
- Huamán, Z., Ortiz, R. and Gomez, R. 2000. Selecting a *Solanum tuberosum* subsp. *andigena* core collection using morphological, geographical, disease and pest descriptors. American Journal of Potato Research 77(3):183-190.
- Huamán, Z. and Spooner, D.M. 2002. Reclassification of landrace populations of cultivated potatoes (*Solanum* sect. *Petota*). American Journal of Botany 86(6):947-965.
- Huamán, Z., Williams, J.T., Salhuana W. and Vincent, L. 1977. Descriptors for the Cultivated Potato. International Board for Plant Genetic Resources (IBPGR), Rome.

- Huang, X.Q., Wolf, M., Ganal, M.V., Orford, S., Koebner, R.M.D. and Röder, M.S. 2007. Did modern plant breeding lead to genetic erosion in European winter wheat varieties? Crop Science 47:343-349.
- Hunn, E.S. 1999a. The Value of Subsistence for the Future of the World. pp. 23-36. In: V.D. Nazarea (ed.), Ethnoecology: situated knowledge/located lives, University of Arizona Press, Tucson, Arizona.
- Hunn, E.S. 1999b. Size as Limiting the Recognition of Biodiversity in Folkbiological Classifications: one of four factors governing the cultural recognition of biological taxa. pp. 47-70. In: D.L Medin and S. Atran (eds.), Folkbiology, MIT Press, Cambridge.
- Hurtado, C. 2000. La Alimentación en el Tahuantinsuyo. Instituto de Cultura Alimentaría Andina, Editorial San Marcos, Lima.
- INEI, 1994. III Censo Nacional Agropecuario 1994 (CENAGRO). INEI (Instituto Nacional de Estadística e Informática), Lima.
- INEI, 1996. Encuesta Demográfica y de Salud Familiar. Instituto Nacional de Estadística e Informática (INEI),
- INEI, 2000. Encuesta Demográfica y de Salud Familiar. Instituto Nacional de Estadística e Informática (INEI), Lima.
- INEI, 2002. ENAH-IV trimestre, años 2001 2002. Instituto Nacional de Estadística e Informática (INEI), Lima. http://www.inei.gob.pe/ (visited 28-11-07).
- INEI, 2004. Perú: compendio estadístico 2004. INEI (Instituto Nacional de Estadística e Informática), Lima.
- INEI, 2005. X Censo de Población y V de Vivienda, Instituto Nacional de Estadística e Informática (INEI), Lima.
- INS-CENAN, 2003. Encuesta Nacional de Consumo de Alimentos en Niños de 12 a 35 Meses y Mujeres en Edad Fértil (informe final). Instituto Nacional de Salud (INS), Centro Nacional de Alimentación y Nutrición (CENAN).
- Institute of Medicine, 2002. Dietary reference intakes for energy, carbohydrate, fiber, fat, fatty acids, cholesterol, protein and aminoacids. Part 2: protein and aminoacids. National Academy Press, Washington.
- Ishizawa, J. 2003. Criar la Biodiversidad en los Andes del Perú: los desafíos globales. Proyecto Andino de Tecnologías Campesinas (PRATEC), Lima.
- Jackson, M.T., Hawkes, J.G. and Rowe, P.R. 1980. An ethnobotanical field study of primitive potato varieties in Peru. Euphytica 29:107-113.
- Jansen, G. and Flamme, W. 2006. Coloured potatoes (*Solanum tuberosum* L.) anthocyanin content and tuber quality. Genetic Resources and Crop Evolution 53:1321-1331.
- Jarvis, A., Jane, A. and Hijmans, R.J. 2008. The effect of climate change on crop wild relatives. Agriculture, Ecosystems and Environment 126(1-2):13-23.
- Jarvis, D., Meyer, L., Klemick, H., Guarino, L., Smale, M., Brown, A.H.D., Sadiki, M., Sthapit, B. and Hodgkin, T. 2000a. A Training Guide for *In-Situ* Conservation On-Farm: version 1. International Plant Genetic Resources Institute (IPGRI), Rome.
- Jarvis, D., Sthapit, B. and Sears, L. (eds.) 2000b. Conserving Agricultural Biodiversity In Situ: a scientific basis for sustainable agriculture. Proceedings of a Workshop. Pokhara, Nepal. 5-12 July. International Plant Genetic Resources Institute (IPGRI), Rome.
- Jarvis, D., Padoch, C. and Cooper, H.D. (eds.) 2007. Managing Biodiversity in Agricultural Ecosystems. Columbia University Press, New York.
- Johns, T. 2002. Plant genetic diversity and malnutrition: practical steps in the development of a global strategy linking plant genetic resource conservation and nutrition. African Journal of Food and Nutritional Sciences 3:98-100.
- Johns, T. and Keen, S.L. 1986. Ongoing evolution of the potato on the altiplano of western Bolivia. Economic Botany 40(4):409-424.
- Johns, T. Smith, I.F. and Eyzaguirre, P.B. 2006. Understanding the links between agriculture and health: agrobiodiversity, nutrition and health. Focus 13, Brief 12 of 13, International Food Policy Research Institute (IFPRI), Washington.
- Johnsson, M. 1986. Food and Culture among the Bolivian Aymara: symbolic expressions of social relationships. Uppsala Studies in Cultural Anthropology No. 7. Almqvist & Wiksell International, Stockholm.
- Jones, R.B., Audi, P.A. and Tripp, R. 2001. The role of informal seed systems in disseminating modern varieties: the example of pigeon pea from a semi-arid area of Kenya. Experimental Agriculture 37:539-548.
- Jorgensen, D.L. 1989. Participant Observation: a methodology for human studies. SAGE Publications, Newbury Park, California.
- Kataki, P.K. and Babu, S.C. 2002. Food Systems for Improved Human Nutrition: linking agriculture, nutrition and productivity. Food Products Press, Binghamton.

- Krenmayr, I., Casas R.D., Chaytor, J., Graf, B. and Sánchez, C.J. 2000. Plantas en la Cultura Andina: descripción, medicina, alimentación y cultura. CEDEPAS, Huancayo.
- Krishna, A., 2004. Escaping poverty and becoming poor: who gains, who loses, and why? World Development 32(1):121-136.
- Krishna, A., Kristjanson, P., Radeny, M. and Nindo, W. 2004. Escaping poverty and becoming poor in 20 Kenyan villages. Journal of Human Development 5(2):211-226.
- Krishna, A., Lumonya, D., Markiewicz, M., Mugumya, F., Kafuko, A. and Wegoye, J. 2006. Escaping poverty and becoming poor in 36 villages of central and western Uganda. Journal of Development Studies 42(2):346-370.
- La Barre, W. 1947. Potato taxonomy among the Aymara Indians of Bolivia. Acta Americana 5(1-2):83-103.
- Laird, S.A. 2002. Biodiversity and Traditional Knowledge: equitable partnerships in practice. Earthscan Publications Ltd, London.
- Larson, B., Tandeter, E. and Harris, E. 1995. Ethnicity, Markets, and Migration in the Andes: at the crossroads of history and anthropology. Duke University Press, Durham.
- Lehman, D. 1982. Ecology and Exchange in the Andes. Cambridge University Press, Cambridge.
- Loebenstein, G., Berger, P.H., Brunt, A.A. and Lawson, R.H. (eds.) 2001. Virus and Virus-like Diseases of Potatoes and Production of Seed-Potatoes. Kluwer Academic Publishers, Dordrecht.
- Long, N. and Roberts, B.R. (eds.) 1979. Peasant Cooperation and Capitalist Expansion in Central Peru. Latin American Monographs Vol. 46. University of Texas Press, Austin.
- López Linage, J. (ed.) 1991. De Papa a Batata: la difusión española del tubérculo andino. Ministerio de Agricultura, Pesca y Alimentación, Madrid.
- Los, P. 2007. Lo que "El Niño" dejó en la sierra central del Perú. Volveré IV(26), www.unap.cl/iecta/revistas/volvere_26/articulo_1_volvere_26.htm (visited: 15-05-08).
- Louwaars, N. 2007. Seeds of Confusion: the impact of policies on seed systems. PhD Thesis. Wageningen University, Wageningen.
- Luna Amancio, N. 2008. La pobreza en Huancavelica se estancó pese a mayor inversión. El Comercio (08-06-2008), 2008. www.elcomercio.com.pe/edicionimpresa/Html/2008-06-08/la-pobreza-huancavelica-estanco-pese-mayor-inversion.html (visited: 10-06-08)
- Mamani, M. 1981. El Chuño: preparación, uso, almacenamiento. pp. 235-246. In: H. Lechtmand and A.M. Soldi (eds.), La Tecnología en El Mundo Andino: runakunap kawsayninkupaq rurasqankunaqa (Tomo 1). Universidad Nacional Autónoma de México (UNAM). México.
- Mann, C.C. 2004. Diversity On-farm: how traditional crops around the world help to feed us all, and why we should reward the people who grow them. Ford Foundation, Political Economy Research Institute, University of Massachusetts, Amherst.
- Mann, C.C., 2006. 1491: New revelations of the Americas before Columbus. Vintage press, New York.
- Marroquín, J. (ed.) 1968. Documental del Perú: Huancavelica. CONACO, IOPPE S.A. Editores, Lima.
- Martin, G.J. 2004. Ethnobotany: a methods manual. Earthscan Publications, London.
- Mason, J.B. and Garcia, M. 1993. Micronutrient deficiency: the global situation. SCN News 9:11-16.
- Maxted, N., Ford-Lloyd, B.V. and Hawkes, J.G. (eds.) 1997. Plant Genetic Conservation: the *in-situ* approach. Chapman & Hall, London.
- Maxted, N. and Hawkes, J.G. 1997. Selection of target taxa. pp. 43-67. In: N. Maxted, B.V. Ford-Lloyd and J.G. Hawkes (eds.) 1997. Plant Genetic Conservation: the *in-situ* approach. Chapman & Hall, London.
- Maxted, N., Guarino, L., Myer, L. and Chiwona, E.A. 2002. Toward a methodology for on-farm conservation of plant genetic resources. Genetic Resources and Crop Evolution 49:31-46.
- Maxted, N., Ford-Lloyd, B., Kell, S.P., Iriondo, J., Dulloo, E. and Torok, J. (eds.) 2008. Crop Wild Relative Conservation and Use. CABI Publishing, Wallingford.
- May, D. 2005. Folk taxonomy of reef fish and the value of participatory monitoring in Wakatobi National Park, Southeast Sulawesi, Indonesia. SPC Traditional Marine Resource Management and Knowledge Information Bulletin 18:18-35.
- Mayer, E. 1980. Uso de la Tierra en Los Andes: ecología y agricultura en el Valle del Mantaro del Perú con referencia especial a la papa. Internacional Potato Center (CIP), Lima.
- Mayer, E. 1985. Production Zones. pp. 45-84. In: S. Masuda, I. Shimada and C. Morris (eds.), Andean Ecology and Civilization, University of Tokyo Press, Tokyo.
- $Mayer, E.\,2002. The\,Articulated\,Peasant: household\,economies\,in\,the\,Andes.\,Westview\,Press,\,Boulder.$
- Mazess, R.B. and Baker, P.T. 1964. Diet of Quechua Indians living at high altitude: Nuñoa, Peru. American Journal of Clinical Nutrition 15:341-351.
- $McClatchey, W.C.\ 2005.\ Invention\ and\ re-invention\ of\ knowledge.\ Ethnobotany\ Research\ \&\ Applications\ 3:109-112.$

- McGuire, S. 2005. Getting Genes: rethinking seed systems analysis and reform for sorghum in Ethiopia. Ph.D. thesis. Wageningen University, Wageningen.
- McGuire, S. 2007. Vulnerability in farmer seed systems: farmer practices for coping with seed insecurity for sorghum in eastern Ethiopia. Economic Botany 61(3):311-222.
- MEF, 2001. Hacia la búsqueda de un nuevo instrumento de focalización para la asignación de recursos destinados a la inversión social adicional en el marco de la lucha contra la pobreza (working document). Ministerio de Economía y Finanzas (MEF), Lima.
- Milbourne, D., Meyer, R., Collins, A., Ramsay, L., Gebhardt, C. and Waugh, R. 1998. Isolation, characterization and mapping of simple sequence repeat loci in potato. Molecular and General Genetics 259:233-245.
- MINAG and SENASA, 2004. Ley General de Semillas (Ley N° 27262) y su Reglamento General (Decreto Supremo N° 040-2001-AG). Ministerio de Agricultura (MINAG), Servicio Nacional de Sanidad Agraria (SENASA), Lima
- Morlon, P. 1996a. Propiedades Familiares y Dispersión de Riesgos: el ejemplo del Altiplano. pp. 178-194. In: P. Morlon (ed.), Comprender la Agricultura Campesina en los Andes Centrales Perú Bolivia, Instituto Francés de Estudios Andinos (IFEA), Centro de Estudios Regionales Andinos Bartolomé de las Casas (CBC), Lima.
- Morlon, P. (ed.), 1996b. Comprender la Agricultura Campesina en los Andes Centrales: Perú Bolivia. Instituto Frances de Estudios Andinos (IFEA), Centro de Estudios Regionales Andinos Bartolomé de las Casas (CBC), Lima.
- Munshi, C.B. and Mondy, N.I. 2006. Ascorbic acid and protein content of potatoes in relation to tuber anatomy. Journal of Food Science 54(1):220-221.
- Murra, J.V. 1996b. Quince Años Después: balance de la noción del archipiélago. pp. 130-135. In: P. Morlon (ed.), Comprender la Agricultura Campesina en los Andes Centrales Perú Bolivia, Instituto Frances de Estudios Andinos (IFEA), Centro de Estudios Regionales Andinos Bartolomé de las Casas (CBC), Lima.
- Murra, J.V. 2002. El Mundo Andino: población, medio ambiente y economía. Instituto de Estudios Peruanos, Lima.
- Nei, M. 1973. Analysis of gene diversity in subdivided populations. Proceedings of the National Academy of Sciences 70:3321-3323.
- Nei, M. 1987. Molecular Evolutionary Genetics. Columbia University Press, New York.
- NRC (ed.), 1989. The Lost Crops of the Incas: little-known plants of the Andes with promise for worldwide cultivation. National Research Council (NRC), National Academy Press (NAP), Washington.
- Nuijten, E. and Almekinders, C.J.M. 2008. Mechanisms explaining variety naming by farmers and name consistency of rice varieties in the Gambia. Economic Botany 62(2):148-160.
- Núñez, J., Herrera, Ma. del R., Trujillo, G., Guzman, F., Spooner, D.M. and Ghislain, M. 2005. Gene pool structure of cultivated potatoes assessed by SSR marker analyses. Poster presented at generation challenge program 2005 annual meeting, Rome.
- Ochoa, C.M. 1975. Potato collecting expeditions in Chile, Bolivia & Peru and the genetic erosion of indigenous cultivars. pp. 167-174. In: O.H. Frankel and J.G. Hawkes (eds.), Crop Genetic Resources for Today and Tomorrow, Cambridge University Press, Cambridge.
- Ochoa, C.M., 1990. The potatoes of South America: Bolivia. Cambridge University Press, Cambridge.
- Ochoa, C.M. 1999. Las Papas de Sudamérica: Perú. Centro Internacional de la Papa (CIP), Lima, Perú.
- Ochoa, C.M. 2003. Las Papas del Perú: base de datos 1947-1997. Universidad Nacional Agraria La Molina (UNALM), Agencia Suiza para el Desarrollo y la Cooperación (COSUDE), Centro Internacional de la Papa (CIP), Lima, Perú.
- Ohnuki-Tierney, E. 1993. Rice as Self: Japanese identities through time. Princeton University Press, New Jersey. OIA-MINAG, 1998. Estadística Agraria. Oficina de Información Agraria del Ministerio de Agricultura (OIA-MINAG), Huancavelica.
- Olivas Weston, R. 2001. La Cocina de los Incas: costumbres gastronómicas y técnicas culinarias, Universidad San Martín de Porres (USMP), Lima.
- Ordinola, M., Bernet, T. and Manrique, K. 2007. T'ikapapa: Linking Urban Consumers and Small-scale Andean Producers with Potato Diversity. International Potato Center (CIP), INCOPA, Lima.
- Orlove, B.S. and Brush, S.B. 1996. Anthropology and the conservation of biodiversity. Annual Review of Anthropology 25:329-352.
- Orlove, B.S. and Godoy, R. 1986. Sectoral fallow systems in the central Andes. Journal of Ethnobiology 6(1):169-204. Ossio, J. and Medina, O. 1985. Familia Campesina y Economía de Mercado: el caso de las comunidades de
- Ossio, J. and Medina, O. 1985. Familia Campesina y Economía de Mercado: el caso de las comunidades de Pazos, Mullaca y Ñahuin del departamento de Huancavelica. Centro Regional de Estudios Socio-Económicos (CRESE), Lima.
- Partap, T. and Sthapit, B. 1998. Managing Agrobiodiversity: farmer's changing perspectives and institutional

- responses in the Hindu Kush-Himalayan region. International Center for Integrated Mountain Development (ICIMOD), International Plant Genetic Resources Institute (IPGRI), Kathmandu.
- Patrón, P. 1902. La papa en el Perú primitivo. Boletín de la Sociedad Geográfica de Lima 11:316 324.
- Perales, H., Brush, S.B. and Qualset, C.O. 2003. Landraces of maize: an altitudinal transect. Economic Botany 57(1):7-20.
- Pestalozzi, H. 2000. Sectoral fallow systems and the management of soil fertility: the rationality of indigenous knowledge in the high Andes of Bolivia. Mountain Research and Development 20(1):64-71.
- Pérez Baca, L. 1996. Crianza del la Papa en Paucartambo Qosqo. Centro de Servicios Agropecuarios (CESA), Cusco.
- Phillips, S.L., Shaw, M.W. and Wolfe, M.S. 2005. The effect of potato variety mixtures on epidemics of late blight in relation to plot size and level resistance. Annals of Applied Biology 147:245-252.
- Picón-Reátegui, E. 1976. Nutrition. pp. 208-237. In: P.T. Baker and M.A. Little (eds.), Man in the Andes: a multidisciplinary study of high-altitude Quechua. Dowden, Hutchinson & Ross Inc., Stroudsburg.
- Piel, J. 1995. El Capitalismo Agrario en el Perú. Instituto Francés de Estudios Andinos (IFEA), Universidad Nacional de Salta, Lima.
- Polo de Ondegardo, J. c.1560 (reprinted 1873). Report on the Lineage of the Yncas, and how they Extended their Conquests. Hakluyt Society, London.
- Prain, G. 1993. Mobilizing Local Expertise in Plant Genetic Resources Research. pp. 102-110. In: W. De Boef, K. Amanor and K. Wellard (eds.), Cultivating Knowledge: genetic diversity, farmer experimentation and crop research. Intermediate Technology Publications, London.
- Prance, G.T., Balée, W., Boom, B.M. and Carneiro, R.L. 1997. Quantitative Ethnobotany and the Case for Conservation in Amazonia. pp. 157-174. In: R.E Schultes and S. von Reis (eds.), Ethnobotany: evolution of a discipline, Timber Press/Dioscorides Press, Portland.
- PRATEC (ed.) 1997. Los Caminos Andinos de las Semillas. Proyecto Andino de Tecnologías Campesinas (PRATEC), Lima.
- PRATEC (ed.) 1999a. Crianza Andina de la Agrobiodiversidad: conservación in-situ de plantas nativas cultivadas en el Perú y sus partientes silvestres. Proyecto Andino de Tecnologías Campesinas (PRATEC), Lima.
- PRATEC (ed.) 1999b. Las Crianzas de las Wacas: los parientes silvestres de las plantas cultivadas. Proyecto Andino de Tecnologías Campesinas (PRATEC), Lima.
- Pulgar Vidal, J. 1996. Geografía del Perú: las ocho regiones naturales, la regionalización transversal, la sabiduría ecológica tradicional. PEISA, Lima.
- Quesada, F. 1975. Diccionario Quechua Cajamarca Cañaris. Ministerio de Educación (MINEDU), Lima.
- Quiros, C.F., Brush, S.B., Douches, D.S., Zimmerer, K.S. and Huestis, G. 1990. Biochemical and folk assessment of variability of Andean cultivated potatoes. Economic Botany 44(2):254-266.
- Quiros, C.F., Ortega, R., Van Raamsdonk, L., Herrera-Montoya, M., Cisneros, P., Schmidt, E. and Brush, S.B. 1992. Increase of potato genetic resources in their center of diversity: the role of natural outcrossing and selection by Andean farmers. Genetic Resources and Crop Evolution 39:107-113.
- Rajasekaran, B. and Warren, D.M. 1995. Indigenous Taxonomies and Decision-Making Systems of Rice Farmers in South India. pp. 202-210. In: D.M. Warren, L.J. Slikkerveer and D. Brokensha (eds.), The Cultural Dimension of Development: indigenous knowledge systems. Intermediate Technology Publications, London.
- Remington, T., Maroko, J., Walsh, S. Omanga, P. and Charles, E. 2002. Getting of the seed and tools treadmill with CRS seed vouchers and fairs. Disasters 26(4):302-315.
- Reyes, L.F., Millar, J.C. and Cisneros-Zevallos, L. 2005. Antioxidant capacity, anthocyanins and total phenolics in purple- and red-fleshed potato (*Solanum tuberosum* L.) genotypes. American Journal of Potato Research 82:271-277.
- Richards, P. 2007. Farmers first?: toward a neural network perspective on farmer seed systems. Paper presented at the "Farmers First Revisited" workshop (University of Sussex, 12-14December 2007), www.future-agricultures.org/farmerfirst/files/T3b_Richards.pdf (visited: 17-06-08).
- Ríos, D., Ghislain, M., Rodríguez, F. and Spooner, D.M. 2007. What is the origin of the European potato? Evidence from Canary Island cultivars. Crop Science 47:1271-1280.
- Rivero Luque, V. 1990. La Chakitaglla en el Mundo Andino. Herrandina, Lima.
- Rivero Luque, V. 2005. Herramientas Agrícolas del Perú Antiguo, Centro de Estudios Regionales Andinos Bartolomé de las Casas (CBC), Cusco.
- Robert, Y. and Bourdin, D. 2001. Aphid transmission of potato viruses. pp. 195-225. In: G. Loebenstein, P.H. Berger, A.A. Brunt and R.H. Lawson (eds.), Virus and Virus-like Diseases of Potatoes and Production of Seed-Potatoes. Kluwer Academic Publishers, Dordrecht.

- Rojas, I. 1998. Origen y Expansión del Quechua. Editorial San Marcos, Lima.
- Rubina, A. and Barreda, J. 2000. Atlas del Departamento de Huancavelica. Centro de Estudios y Promoción del Desarrollo (DESCO), Buena Ventura, Lima.
- Salas Guevara, F. 1993. Villa Rica de Oropesa. Talleres Gráficos de Sheen & Stoll, Lima.
- Salazar, L. 1997. Identificación y control de enfermedades virales y fitoplasmas de la papa. Paper presented at the International Potato Symposium, Metepec, Mexico (August 25 & 26, 1997), www.redepapa.org/salazar1.pdf (visited 13-04-08).
- Salomon, F. and Schwartz, S.B. (eds.) 2000. Cambridge History of the Native Peoples of the Americas: volume III. Cambridge University Press, Cambridge.
- Sandoval, J.R. 1952. Estudio Económico Agrícola del Departamento de Huancavelica. BSc. Thesis. Universidad Nacional Agraria La Molina (UNALM), Lima.
- Sandstrom, A.R. 1991. Corn is in our Blood: culture and ethnic identity in a contemporary Aztec Indian village. University of Oklahoma Press, Oklahoma.
- Sauer, J.D. 1993. Historical Geography of Crop Plants. CRC Press, Boca Raton.
- Scheidegger, U., Prain, G., Ezeta, F. and Vittorelli, C. 1989. Linking Formal R&D to Indigenous Systems: a user oriented seed programme for Peru. Network Paper 10, Overseas Development Institute (ODI), London.
- Schulenberg, T.S., Stotz, D.F., Lane, D.F., O'Neil, J.P. and Parker, T.A. 2007. Birds of Peru. Princeton Field Guides. Princeton University Press, Princeton.
- Schulte, M. 1996. Tecnología Agrícola Altoandina: el manejo de la diversidad ecológica en el Valle de Charazani. Plural Editores CID, La Paz.
- Schultes, R.E. and Von Reis, S. (eds.) 1995. Ethnobotany: evolution of a discipline. Dioscorides Press, Portland. Scott Palmer, D. (ed.) 1994. Shining Path of Peru. St. Martins Press, New York.
- Scurrah, M., Amoros, W., Burgos, G., Schafleitner, R. and Bonierbale, M. 2007. Back to the Future: millennium traits in native varieties. Acta Horticulturae 745:369-378.
- Scurrah, M., Fernández-Baca, E., Ccanto, R., Nunez, E., Olivera, E. and Zúñiga, N. 1999. Learning about biodiversity in Peru. ILEIA Newsletter 15(3-4):26-28.
- Seltzer, G.O. and Hastorf, C.A. 1990. Climatic change and its effect on prehispanic agriculture in the central Peruvian Andes. Journal of Field Archeology 17:397-414.
- Slikkerveer, L.J. 1999. Ethnoscience, 'TEK' and its Application to Conservation. pp. 167-260. In: D.A. Posey (ed.), Cultural and Spiritual Values of Biodiversity. Intermediate Technology Publications, United Nations Environmental Programme (UNEP), London.
- Smale, M. (ed.) 1998. Farmers, Gene Banks and Crop Breeding: economic analyses of diversity in wheat, maize and rice. International Maize and Wheat Improvement Center (CIMMYT), Kluwer Academic Publishers, Massachusetts.
- Soleri, D. and Smith, S.E. 1999. Conserving Folk Crop Varieties: different agricultures, different goals. pp. 133-154. In: V.D. Nazarea (ed.), Ethnoecology: situated knowledge/located lives, University of Arizona Press, Tucson, Arizona.
- Soukup, V. 1939. La Clasificación de las Papas del Departamento de Puno. Boletín No. 18. Ministerio de Fomento Dirección de Agricultura y Ganadería, Instituto de Altos Estudios Agrícolas del Perú, Estación Experimental Agrícola de La Molina, Lima.
- Soukup, J. 1994. Vocabulario de los Nombres Vulgares de la Flora Peruana y Catálogo de los Géneros. Editorial Salesiano, Lima.
- Sperling, L. 2001. The effect of civil war on Rwanda's bean seed systems and unusual bean diversity. Biodiversity and Conservation 10:989-1009.
- Sperling, L., Cooper, H.D. and Remington, T. 2008. Moving toward more effective seed aid. Journal of Development Studies 44(4):573-600.
- Spooner, D.M., Hetterscheid, W.L.A., Van der Berg, R.G. and Brandenburg, W.A. 2003. Plant nomenclature and taxonomy: an horticultural and agronomic perspective. Horticultural Reviews 28:1-60.
- Spooner, D.M., Salas, A., Huamán, Z., Torres Maita, R.V., Schüler, K., Hoekstra, R. and Hijmans, R. 1999. Report of an Expedition to Collect Wild Species of Potato in Central Peru (departments of Ancash, Huancavelica, La Libertad, Lima). International Potato Center (CIP), Lima.
- Spooner, D.M., Núñez, J., Trujillo, G., Del Rosario Herrera, M., Guzmán, F. and Ghislain, M. 2007. Extensive simple sequence repeat genotyping of potato landraces support a major reevaluation of their gene pool structure and classification. Proceedings of the National Academy of Sciences 104(49):19398-19403.
- Spradley, J.P. 1980. Participant Observation. Wadsworth Publishing, Belmont.
- Stern, J.S. (ed.) 1998. Shining and other Paths: war and society in Peru, 1980-1995. Duke University Press, Durham.

- Stifel, C.D. and Alderman, H. 2003. The 'glass of milk' subsidy program and malnutrition in Peru. World Bank Policy Research Working Paper 3089. World Bank, Washington.
- Stobart, H. and Howard, R. (eds.) 2002. Knowledge and Learning in the Andes: ethnographic perspectives. Liverpool University Press, Liverpool.
- Suri, S. 2005. Potato capital of the world offers a new recipe. www.grain.org/bio-ipr/?id=429 (accessed: 09-10-2007)
- Tamiru, M. 2006. Assessing Diversity in Yams (*Dioscorea* spp.) from Ethiopia based on Morphology, AFLP Markers and Tuber Quality, and Farmers' Management of Landraces. PhD Thesis. Georg-August University Göttingen, Department of Crop Sciences. Cuvillier Verlag, Göttingen.
- Tapia, M.E. 1996. Ecodesarrollo en los Andes Altos. Fundación Friedrich Ebert, Lima.
- Tapia, M.E. 1999. Agrobiodiversidad en los Andes. Friedrich Ebert Stiftung, Lima.
- Tapia, M.E. 2000. Mountain agrobiodiversity in Peru: seed fairs, seed banks, and mountain-to-mountain exchange. Mountain Research and Development 20(3):220-225.
- Tapia, M.E. and Rosas, A. 1993. Seed fairs in the Andes: a strategy for local conservation of plant genetic resources. pp. 111-118. In: W. de Boef, K. Amanor, K. Wellard and A. Bebbington (eds.), Cultivating Knowledge: genetic diversity, farmer experimentation and crop research, Intermediate Technology Publications, London.
- Terrazas, F. and Cadima, X. 2008. Catálogo Etnobotánico de Papas Nativas: tradición y cultura de los ayllus del norte Potosí y Oruro. Fundación PROINPA, Cochabamba.
- Terrazas, F. and Valdivia, G. 1998. Spatial dynamics of *in-situ* conservation: handling the genetic diversity of Andean tubers in mosaic systems. Plant Genetic Resources Newsletter 114:9-15.
- Thiele, G. 1999. Informal potato seed systems in the Andes: why are they important and what should we do with them? World Development 27(1):83-99.
- Thrupp, L.A. 2000. Linking agricultural biodiversity and food security: the valuable role of agrobiodiversity for sustainable agriculture. International Affairs 76(2):283-297.
- Tohme, J, Gonzalez, D.O., Beebe, S. and Duque, M.C. 1996. Plant genetic resources: AFLP analysis of gene pools of a wild bean core collection. Crop Science 36:1375-1384.
- Toledo, A. and Burlingame, B. 2006. Biodiversity and nutrition: a common path toward global food security and sustainable development. Journal of Food Composition and Analysis 19(6-7):477-483.
- Torres, J. 2001. Estrategia y Plan de Acción de la Biodiversidad para el Departamento de Huancavelica como base de su Desarrollo Sostenible. Comunidad Andina, Lima.
- Tosi, J.A. 1960. Zonas de Vida Natural en el Perú: memoria explicativa sobre el mapa ecológico del Perú. Boletín Técnico No. 5. Instituto Interamericano de Ciencias de la OEA, Lima.
- Towle, M.A. 1961. The Ethnobotany of Pre-Columbian Peru. Viking Fund Publications in Anthropology, Chicago. Tripathi, N. and Bhattarya, S. 2004. Integrating indigenous knowledge and GIS for participatory natural resource management: state-of-the-practice. Electronic Journal on Information Systems in Developing Countries 17(3):1-13.
- Tripp, R. 2001. Seed Provision & Agricultural Development, Overseas Development Institute, London.
- Troll, C. 1968. The cordilleras of the tropical Americas. pp. 13-56. In: C. Troll (ed.), Geo-ecology of the Mountainous Regions of the Tropical Americas. Proceedings of the UNESCO Mexico Symposium. Ferd. Dümmlers Verlag, Bonn.
- True, R., Hogan, J., Augustin, J. Johnson, S., Teitzel, C., Toma, R. and Shaw, R. 1978. Mineral composition of freshly harvested potatoes. American Potato Journal 55:511-519.
- True, R., Hogan, J., Augustin, J. Johnson, S., Teitzel, C., Toma, R. and Orr, P. 1979. Changes in the nutrient composition of potatoes during home preparations: III minerals. American Potato Journal 56:339-350.
- Ugarte, M.L. and Iriarte, V. 2000. Papas Bolivianas: catálogo de cien variedades nativas. Fundación PROINPA, Cochabamba.
- Ugent, D. 1970. The potato. Science 170:1161-1166.
- UNDP, 2008. Human Development Report 2007-2008. United Nations Development Program, http://hdr.undp.org/en/statistics/ (visited: 10-05-08).
- UNDP-GEF, 2001. Proyecto: Conservación In-Situ de los Cultivos Nativos y sus Parientes Silvestres. United Nations Development Programme (UNDP), Global Environmental Facility (GEF), Lima.
- Valdizán, H. and Maldonado, A. 1922. La Medicina Popular Peruana. Tomo II. Imprenta Torres Aguirre, Lima. Van der Ploeg, J.D. 1989. Knowledge Systems, Metaphor and Interface: the case of potatoes in the Peruvian highlands. pp. 145-163. In: N. Long, (ed.), Encounters at the Interface: a perspective on social discontinuities in rural development. Wageningen Studies in Sociology, Pudoc Scientific Publishers, Wageningen.

Vargas, C. 1936. El Solanum tuberosum a través del desenvolvimiento de las actividades humanas. Revista del Museo Nacional V(2):193-248.

Vargas, C. 1949. Las Papas Sudperuanas. Parte I. Universidad Nacional del Cusco, Cusco.

Vargas, C. 1956. Las Papas Sudperuanas. Parte II. Universidad Nacional del Cusco, Cusco.

Misc. Coll. Vol. 102.

Vargas, M. and Crossa, J. 2000. The AMMI analysis and graphing the biplot. Technical Bulletin. CIMMYT, Mexico.

Vavilov, N.I. 1992. Origin and Geography of Cultivated Plants. Cambridge University Press, Cambridge. Vázquez de Espinoza, A.c.1629 (reprinted 1942). Compendium and Description of the West Indies. Smithson.

Velásquez, D. 2002. Los caminos de las semillas de papa en el altiplano peruano-boliviano. Cultivos y Saberes 10:1-2. Voss, A., Denisovich, I., Gatalsky, P., Gavouchidis, K., Klotz, A., Roeder, S. and Voss, H. 2004. Evolution of participatory GIS. Computers, Environment and Urban Systems 28(6):635-651.

Vuille, M., Bradley, R.S., Werner, M. and Keimig, F. 2003. 20th Century climate change in the tropical Andes: observations and models. Climate Change 59(1-2):75-99.

Watanabe, K.N. and Orillo, M. 1993. An alternative pretreatment method for mitotic chromosome observation in potatoes. American Potato Journal 70(7):543-548.

Weismantel, M.J. 1988. Food, Gender, and Poverty in the Ecuadorian Andes. Waveland Press, Illinois.

Welch, R.M. and Graham, R.D. 1999. A new paradigm for world agriculture: meeting human needs, productive, sustainable, nutritious. Field Crops Research 60(1-2):1-10.

Werge, R.W. 1979. Potato processing in the central highlands of Peru. Ecology of Food and Nutrition 7:229-234 Whitaker, A.P. 1941. The Huancavelica Mercury Mine. Harvard University Press, Cambridge.

Wiegers, E.S., Hijmans, R.J., Hervé, D. and Fresco, L.O. 1999. Land use intensification and disintensification in the upper Cañete valley, Peru. Human Ecology 27(2):319-339.

Wong, J., Lysinge, R., Kenfack, D., Healey, J. and Hall, J. 2002. Naming and Recognition of Species in Participatory Biodiversity Inventory. Contribution to the ETFRN workshop on participatory monitoring and evaluation of biodiversity: the art and the science. Internet workshop convened by the Environmental Change Institute, University of Oxford. (7–25 Jan.), www.etfrn.org/ETFRN/WORKSHOP/BIODIVERSITY/documents/wong1.pdf (accessed 12-12-05).

Wood, D. and Lenné, J.M. (eds.) 1999. Agrobiodiversity: characterization, utilization and management. CABI Publishing, Wallingford.

Woolfe, J.A. 1986. Potato - a gift from the Andes. Nutrition Bulletin 11(1):29-45.

Woolfe, J.A. 1987. The Potato in the Human Diet. Cambridge University Press, Cambridge.

Yamamoto, N. 1988. Potato Processing: learning from a traditional Andean system. pp. 160-172. In: CIP (ed.), The Social Sciences at CIP: social science planning conference, Lima, Peru (7-10 September 1987). International Potato Center (CIP), Lima.

Young, K.R. and Lipton, J.K. 2006. Adaptive governance and climate change in the tropical highlands of Western South America. Climate Change 78(1):63-102.

Zavaleta, A., Cabezas, C., Chang, O. and Baiochi, N. 1996. Tablas Peruanas de Composición de Alimentos. Ministerio de Salud (MINSA), Instituto Nacional de Salud (INS), Lima.

Zeven, A.C. 1999. The traditional inexplicable replacement of seed and seed ware of landraces and cultivars. Euphytica 110:181-191.

Zimmerer, K.S. 1991a. Labor shortages and crop diversity in the southern Peruvian sierra. The Geographical Review 82(4):414-432.

Zimmerer, K.S. 1991b. Managing diversity in potato and maize fields of the Peruvian Andes. Journal of Ethnobiology 11(1):23-49.

Zimmerer, K.S. 1991c. The regional biogeography of native potato cultivars in highland Peru. Journal of Biogeography 18:165-178.

Zimmerer, K.S. 1992. The loss and maintenance of native crops in mountain agriculture. GeoJournal 27(1):61-72. Zimmerer, K.S. 1993. Agricultural biodiversity and peasant rights to subsistence in the central Andes during Inca rule. Journal of Historical Geography 19(1):15-32.

Zimmerer, K.S. 1995. Havens on High?: the fate of biodiversity in mountain agriculture. pp. 129-151. In: N.J.R. Allan (ed.), Mountains at Risk: current issues in environmental studies, Manohar Publications, New Delhi.

Zimmerer, K.S. 1996. Changing Fortunes: biodiversity and peasant livelihood in the Peruvian Andes. University of California Press, Berkeley.

Zimmerer, K.S. 1998. The ecogeography of Andean potatoes: versatility in farm regions and fields can aid sustainable development. Bioscience 48(6):445-454.

Zimmerer, K.S. 1999. Overlapping patchworks of mountain agriculture in Peru and Bolivia: toward a regional-global landscape model. Human Ecology 27(1):135-165.

- Zimmerer, K.S. 2002. Common field Agriculture as a cultural landscape of Latin America: development and history in the geographical customs of land use. Journal of Cultural Geography 19(2):37-63.
- Zimmerer, K.S., 2003. Geographies of seed networks for food plants (potato, ulluco) and approaches to agrobiodiversity conservation in the Andean countries. Society and Natural Resources 16(7):583-601.
- Zimmerer, K.S. 2006. Multilevel geographies of seed networks and seed use in relation to agrobiodiversity conservation in the Andean countries. pp. 141-165. In: K.S. Zimmerer (ed.), Globalization and New Geographies of Conservation. University of Chicago Press, Chicago.
- Zimmerer, K.S. and Douches, D.S. 1991. Geographical approaches to crop conservation: the partitioning of genetic diversity in Andean potatoes. Economic Botany 45(2):176-189.

Abbreviations

Adg Solanum tuberosum subsp. andigena

AMMI Additive Main Effects and Multiplicative Interaction

AMOVA Analysis of Molecular Variance

ANOVA = Analysis of Variance

AOAC = Association of Official Analytical Chemists

APMoV Andean Potato Mottle Virus

ARG = Argentina

ARTC's Andean Root and Tuber Crops Average

Av. BA

Barley (Hordeum vulgare)

BOL Bolivia

CBD = Convention on Biological Diversity

Cha = Solanum chaucha

CIP = International Potato Center (headquarters in Lima, Peru)

CIRAD Centre de Coopération Internationale en Recherche Agronomique

pour le Développement (Montpellier, France)

CK = Collective Knowledge

= Coefficient Coeff. COL = Colombia

Cor. coeff. = Correlation coefficient Cur Solanum curtilobum

CVR = Comisión de la Verdad y Reconciliación

= Cultivars Cvs

DIST = Average taxonomic distance coefficient

= Deoxyribonucleic Acid DNA DWB = Dry Weight Basis

ECU Ecuador

ELISA Enzyme-Linked Immunosorbent Assay

Ex-situ Off-site (literally)

Fallow Fam. = Family

FAO Food and Agriculture Organization of the United Nations

FΒ Fababeans (Vicia faba)

FL = Free Listing F.R. Fallowing Rate FTF Full-Time-Equivalent **FWB** Fresh Weight Basis

Germplasm Enhancement and Crop Improvement GECI =

GEF Global Environmental Fund GIS **Geographical Information Systems** = **Governmental Organization** GO Gon = Solanum goniocalyx

GxE = Genotype by Environment

HCVA

= Huancavelica IC Improved cultivars (potato) ICBN = International Code of Botanical Nomenclature

ICM = Integrated Crop Management

ICNCP = International Code of Nomenclature for Cultivated Plants

= Identity

 University of Idaho IDAHO

= Instituto de Investigación Nutricional IIN

ΙK = Indigenous Knowledge Indicated Listing IL

INEI Instituto Nacional de Estadística e Informática = Instituto Nacional de Innovación Agraria INIA

= On-site (literally)
= Interaction Princi In-situ

= Interaction Principal Component Axis IPCA

ITPGRFA = International Treaty on Plant Genetic Resources for Food and

Agriculture

Juz = Solanum juzepczukii ISC = In-Situ Collection MA = Maca (Lepidium meyenii) Masi Meters above sea level

Max. = Maximum = Medium Med.

MEF = Ministerio de Economía y Finanzas

= Minimum Min.

MINAG = Ministerio de Agricultura n.a. = not applicable

= Native-bitter cultivars (potato) NBC NFC Native-floury cultivars (potato) NGO Non Governmental Organization = Neighbor Joining (clustering method) NJ

 Native potatoes NP = Oats (*Avena sativa*) OA

 Oficina de Información Agraria
 Principal Component Analysis
 Percentage OIA PCA

Perc.

Pers. comm. = Personal communication **Pers. obs.** = Personal observation Polymorphism Index Content PIC

 Potato Leafroll Virus PLRV **PMTV** = Potato Mop-Top Virus = Potato Virus Y PVY Potato Virus X PVX

QDL = Quality Declared Seed = Correlation coefficient R Research & DevelopmentRelative Humidity R&D R.H.

SAHN Sequential Agglomerative Hierarchal Nested

SAIS = Sociedad Agraria de Interés Social

= Scottish Crop Research Institute (Dundee, Scotland, UK) SCRI

= Standard Deviation SD

SENASA = Servicio Nacional de Sanidad Agraria

= Significance Sig.

SSR = Single Sequence Repeats (microsatellite marker)

Stn = Solanum stenotomum

Subsp. = Subspecies Т = Temperature

TA = Tarwi (Lupinus mutabilis)

Tbr = Solanum tuberosum subsp. tuberosum **TEK** = Traditional Environmental Knowledge TIGR = The Institute of Genomic Research

Treat. = Treatment

UNALM = Universidad Nacional Agraria La Molina (Lima, Peru)

UN UNDP United Nations

= United Nations Development Programme

= Universidad Nacional del Centro de Perú (Huancayo, Junín, Peru)

Undet. = Undetermined

= Unweighted Pair Group Method Arithmetic Average UPGMA

= United States of America USA

= Venezuela VEN

WHO = World Health Organization

Glossary

Acero Suytu cultivar name (potato)
Achka tulluyuq abundant stems (Quechua)

Acobamba province (department of Huancavelica)

Acraquia district (province of Tayacaja)

Ahuachucha old cultivar name (potato; Bertonio, 1612)

Ahuaycha district (province of Tayacaja)

Aisha see Laymi(s) (denomination Yauyos, Lima, Peru)

Ajo Suytu cultivar name (potato; Cha)

Akshu potato (Quechua; Chichaysuyo dialect; mainly department of Junín, Peru)

Alpuntu potato berry (Quechua)

Allato research community (this thesis)

Allca Hamacorani old cultivar name (potato; Bertonio, 1612)
Allca Phiñu old cultivar name (potato; Bertonio, 1612)

Allqa two-colored (Quechua)
Allqa Ipillu cultivar name (potato)

Allqa Palta cultivar name (potato; Adg), literally "two-colored flat"
Allqa Pasña cultivar name (potato; Gon), literally "two-colored qirl"

Amajaa old cultivar name (potato; Bertonio, 1612)

Amarilis cultivar name (potato; Tbr)

 Amaru Suytu
 cultivar name (potato), literally "long snake"

 Amqa
 potato (Aymara; local Aymara dialects)

 Angaraes
 province (department of Huancavelica)

Ankapa Sillun cultivar name (potato; Adg), literally "hawks nail"

Apichu sweetpotato (Ipomoea batatas; old Quechua); old cultivar

name (potato; Bertonio, 1612)

Araq Papasemi-wild / consumed potato (Quechua)Araq Peruanitafolk varietal (semi-wild / consumed potato)

Arariwas see Varayogs

Asya tulluyuq few stems (Quechua)

Atoq Papa wild / non-consumable potato (Quechua), literally "fox potato"

Atoqpa Sirifolk varietal (wild / non-consumable potato)Atoqpa Kumpusfolk varietal (wild / non-consumable potato)

Ayacucho Andean department (Peru)

Aymara Andean language and ethnic group (altiplano region of Peru and Bolivia)

Ayni labor sharing between families (symmetrical exchange)

Aynoga(s) see *Laymi(s)* (denomination Puno, Peru)

Ayrampu cultivar name (potato; Adg)

Azul blue (Spanish)

Azul Chiqchi Pasña cultivar name (potato; Gon), literally "blue sparkled girl"

Azul Llumchuy Waqachi cultivar name (potato; Adg), literally "blue makes daughter-in-law cry"

Azul Ñata cultivar name (potato)

Azul Ñawi Pasña cultivar name (potato; Gon), literally "blue-eyed girl"

Barbecho type of soil tillage system

Camayogs see Varayogs

Camote sweetpotato (*Ipomoea batatas*; Latin American Spanish)

Camotillo cultivar name (potato; Gon)

Campos see Varayoqs

Canchan cultivar name (potato; Tbr)

Capataz supervisor of work to be delivered by common peasants for the hacienda

Capiro cultivar name (potato; Tbr)

 Casa Blanca
 cultivar name (potato), literally "white house"

 Castrovirreyna
 province (department of Huancavelica)

Ccochaccasa district (province of Angaraes)

Ccullukauna old cultivar name (potato; Bertonio, 1612)

Chacma see *Chacmeo*

Chacmeo type of soil tillage system (minimal tillage)

Chakitaklla Andean footplough
Chagru complete cultivar mixture

Charki dried meat

Chaucha vernacular name for *Solanum phureja*

Chaulina cultivar name (potato)

Chayka Papa see Araq Papa (denomination Yauyos, Lima, Peru)

Chaywafish (Quechua)Chinafemale (Quechua)

China Runtu cultivar name (potato; Gon), literally "female egg"

China Wayrucultivar name (potato)Chingoscultivar name (potato; Stn)Chiqchisparkling (Quechua)

Chiqchi Pasñacultivar name (potato; Gon), literally "sparkling girl"Chiqchi Runtucultivar name (potato), literally "sparkling egg"Chiwatype of soil tillage system (minimal tillage)

Choque potato (Aymara; altiplano region)

Chunya cultivar name (potato)

Chuño traditionally freeze-dried potato tubers
Churcampa province (department of Huancavelica)

Chutta(s) see Laymi(s)

Comunidad campesina semi-autonomous farmer community

Dos de Mayo research community (this thesis), literally "May the second"

Faena communal working party
Gaspar cultivar group (potato)

Guinda Masa Waqachi cultivar name (potato; Adg), literally "purplish makes son-in-law cry"

Huamantanga cultivar name (potato; Cha)

Huancavelica Andean department (Peru), province (department of Huancavelica),

name capital (department and province)

Huanuqueña cultivar name (potato)

Huatoco old cultivar name (potato; Bertonio, 1612)

Huayta Corral research community (this thesis), literally "flower corral"

 Huaytará
 province (department of Huancavelica)

 Ica
 department (Peru) and name of its capital

Imicha see *Chiwa*

Imilia cultivar group (potato), literally "girl" (Aymara)

Inspectores see Varayoqs (denomination Chopcca, Huancavelica, Peru), literally "inspectors"

Ipillucultivar group (potato)Ipillu Culebracultivar name (potato; Stn)

Itaña stinging nettle (Quechua; *Cajophora* spp.)

Jacaru Andean language and ethnic group (Peru; Yauyos province)

JunínAndean department (Peru)Kanka Papacultivar name (potato)

Killi Wara cultivar name (potato), literally "decorated trouser"

Killu tuber sprout (Quechua)

Kipa Papa escape or volunteer potato (Quechua)

Kora herb (Quechua)

Kuchipa Akan cultivar name (potato), literally "pig excrement"

Kulli purple (Quechua)

Kumpus Siri cultivar name (potato), bitter

Kusku old cultivar name (potato; Bertonio, 1612)

Larga cultivar name (potato)

Laymi(s) sectoral fallow system (Quechua; Huancavelica, Peru)

Lelekkoya see Araq Papa (denomination Bolivia)

Leona cultivar name (potato; Adg)

Libertadores research community (this thesis), literally "liberators"

 Liberteña
 cultivar name (potato; Tbr)

 Limeña
 cultivar name (potato; Gon)

 Lircay
 district (province of Angaraes)

Llumchuy Waqachi cultivar group (potato), literally "makes daughter-in-law cry"

Luglu watery (Quechua)

Maca native Andean root crop (Lepidium meyenii)

Machka machkafloury, mealy (Quechua)Macocultivar name (potato; Adg)

Makin paw (Quechua)

Manchaq susceptible (Quechua; e.g., to diseases)

Manda(s) see Laymi(s)

Mantaro cultivar name (potato; Tbr), name of a river

Manwacultivar group (potato)Maranissee VarayoqsMaria Bonitacultivar name (potato; Tbr)

Maria Bonitacultivar name (potato; Tbr)Marivacultivar name (potato; Tbr)Maqtamale-youngster (Quechua)

 Masa Waqachi
 cultivar group (potato), literally "makes son-in-law cry"

 Mashua
 native Andean tuber crop (Tropaeolum tuberosum)

Mayki tree (Quechua)

Michka secondary (small) cropping season (Quechua)

Minka help at harvest for payment in kind (asymmetrical exchange)

Misi(pa) cat('s) (Quechua)

Misipa Makin cultivar name (potato; Adg), literally "cat's paw"

Morado Gaspar cultivar name (potato; Gon)

Morado Llumchuy cultivar name (potato), literally "purple makes daughter-in-law cry"

Waqachi

Muru two-colored (Quechua)
Muru Gaspar cultivar name (potato; Adg)

Muru Llumchuy cultivar name (potato; Cha), literally "two-colored makes daughter-

Waqachi in-law cry"

Muru Rosas cultivar name (potato; Adg), literally "two-colored roses"

Muru Wayru cultivar name (potato; Cha)

Murunki cultivar name (potato), literally "two-colored"

Muyucamassee VarayoqsMuyuy(s)see Laymi(s)

Nayrappoco old cultivar name (potato; Bertonio, 1612) **Ñata** cultivar group (potato), compressed (Quechua)

Ñawituber-eye (Quechua)Ñawi sapabig-eyed (Quechua)Ñustafemale-youngster (Quechua)

Oca native Andean tuber crop (Oxalis tuberosa)
Olluco native Andean tuber crop (Ullucus tuberosus)

Pachacas see Varayogs

Pachamanka typical dish of potato and meat prepared in an earth oven

Palta cultivar group (potato), flat (Quechua)

Papa Potato (Quechua, Latin American Spanish), refers to both the crop and tuber

Papa Curao see Araq Papa (denomination Junín, Peru)

 Papa del Zorro
 wild / non-consumable potato (Spanish), literally "fox potato"

 Papa Gentil
 see Araq Papa (denomination central Andes of Peru)

 Papa Tarpuy
 cultivated / consumed potato (Quechua)

 Pasña
 cultivar group (potato), literally "girl"

 Paucará
 district (province of Acobamba)

Payapa Ankun cultivar name (potato; Adg), literally "heel of an old lady"

Perricholi cultivar name (potato; Tbr)

Peruanita cultivar name (potato; Gon), literally "little Peruvian"

Pichi small (Quechua)

Pichi Wayru cultivar name (potato)

 Pillpintu Pasña
 cultivar name (potato; Adg), literally "butterfly girl"

 Pongo
 servant working obligatory for a hacienda owner

Pongos Grande research community (this thesis)

Ppatticcalla old cultivar name (potato; Bertonio, 1612)

Pucara research community (this thesis)

Puka red (Quechua)

Puka Chiqchi Pasña cultivar name (potato; Gon), literally "red sparkling girl"

Puka Lagarto cultivar name (potato; Adg), literally "red lizard"

Puka Llumchuy cultivar name (potato; Cha), literally "red makes daughter-in-law cry"

Waqachi

Puka Masa Waqachi cultivar name (potato; Stn), literally "red makes son-in-law cry"

Puka Ñawi Gaspar cultivar name (potato)

 Puka Ñawi Pasña
 cultivar name (potato), literally "red-eyed girl"

 Puka Ñawi Tumbay
 cultivar name (potato)

 Puka Palta
 cultivar name (potato; Adg), literally "red flat"

 Puka Pasña
 cultivar name (potato), literally "red girl"

 Puka Qanchillu
 cultivar name (potato; Juz), bitter

Puka Rosas cultivar name (potato; Adq), literally "red roses"

Puka Wayru cultivar name (potato)

Puma Coyllu old cultivar name (potato; Bertonio, 1612)

Puma(pa) puma('s) (Quechua)

Puma(pa) Makin cultivar group and cultivar name (potato; Adg)

 Puqya
 culivar group and name (potato; Stn)

 Qala Suytu
 cultivar name (potato), literally "naked long"

 Qala Wawa
 cultivar name (potato; Adg), literally "naked child"

Qallun tongue (Quechua)

Qanchillu cultivar group (potato), bitter

Qanrachasqaspotted (Quechua)Qamya Kulliviolet (Quechua)Qamya Pukapink (Quechua)Qaqay tullustrong stem (Quechua)

Qaqi see *Chiwa*

Qari tullu strong stem (Quechua), literally "man stem"

Qatunbig (Quechua)Qatun raphibig leaf (Quechua)

Qatun tarpuy main cropping season (Quechua), literally "big plantings"

 Qatun Tumbay
 cultivar name (potato)

 Qatun ñawi
 big tuber-eyes (Quechua)

 Qawalla ñawiyuq
 shallow-eyed (Quechua)

 Qaywa
 weaving tool (Quechua)

 Qaywa siri
 cultivar name (potato), bitter

 Qeqorani
 cultivar name (potato; Stn)

Qillu yellow (Quechua)

Qillu Ipillu cultivar name (potato; Adg)
Qillu Manwa cultivar name (potato)

Qillu Pasña cultivar name (potato), literally "yellow girl"

Qilli Qala Maqta cultivar name (potato), literally "yellow naked youngster"

Qillu Rosas cultivar name (potato), literally "yellow roses"
Qillu Suytu cultivar name (potato), literally "yellow long"

 Qillu Tumbay
 cultivar name (potato; Gon)

 Qillu Wayru
 cultivar name (potato; Cha)

 Qori Markina
 cultivar name (potato; Adg)

QuechuaAndean language and ethnic group (Peru, Ecuador, Bolivia)Quinoanative Andean pseudo-grain (Chenopodium quinoa)

Qumir green (Quechua)

Quyugreened tuber (Quechua)Raku tulluthick stem (Quechua)Raphileaf (Quechua)

Renacimiento cultivar name (potato; Tbr)
Revolución cultivar name (potato; Tbr)

Ritipa Sisan cultivar group (potato), literally "snow glint"

Rosada Llumchuy cultivar name (potato; Cha), literally "pink makes daughter-in-law cry"

Waqachi

Rosas cultivar group (potato), literally "roses"

Rumi stone (Quechua)

Runtu(s) cultivar name (potato; Gon), literally "egg(s)" or "testicle(s)"

Ruyru round, kidney (Quechua) **Sacha** shrub or wild (Quechua)

Sacha col see Yuyo

Saco Largo cultivar name (potato), literally "long coat"

Sapi root (Quechua)

 Saqta Mati
 typical dish; cultivar name (potato; Adg)

 Sipu
 wrinkled (Quechua; e.g., tuber skin)

 Siri
 cultivar group and name (potato), bitter

 Sirina
 cultivar name (potato; Cha), literally "mermaid"

Sisa tuber sprout (Quechua)
Sortijillas cultivar name (potato; Adg)

Suca see *Chacmeo* (denomination Tayacaja, Huancavelica, Peru)

Suerte(s) see Laymi(s)

Sunqu tuber flesh (Quechua), literally "heart"

Surt'i(s) see Laymi(s)

Suytu cultivar group (potato), literally "long"

Suytu Alianza cultivar name (potato)

Suytu Amaru cultivar name (potato), literally "long snake"

Suytu Pasña cultivar name (potato; Stn)

Suyu(s) see Laymi(s)

Tarmeña cultivar group (potato; Adg)

Tarwi native Andean legume (*Lupinus mutabilis*)

Taqsaya raphi small leaf (Quechua)

Tayacaja province (department of Huancavelica)

Tipka see Chiwa (denomination Tayacaja, Huancavelica, Peru)

Tipono see Araq Papa (denomination Venezuela)

Trajin Waqachi cultivar name (potato; Adg), literally "makes dress cry"

Troje elevated wooden or adobe seed store bed containing seed tubers

covered by straw (Stipa ichu)

Trueque barter (Quechua) **Tullpuyasqa** pigmented (Quechua)

Tullu stem (Quechua), literally "bone"

Tullu sapa thick stem (Quechua)

Tumbay cultivar group (potato)

Tupac Amaru research community (this thesis), after the indigenous leader **Tuqra** supplement for chewing coca leaves (ball with quinoa ash)

Turno(s) see Laymi(s)

Uchaya ñawismall tuber-eye (Quechua)Uchaya raphismall leaf (Quechua)Uchupepper (Quechua)Umanhead (Quechua)

Unica cultivar name (potato; Tbr)

Urqumale (Quechua)Urqu Tumbaycultivar name (potato)Uqibrown (Quechua)Uqi Ñatacultivar name (potato)

 Uqi Pasña
 cultivar name (potato), literally "brown girl"

 Uqi Ritipa Sisan
 cultivar name (potato), literally "brown snow glint"

 Varayoqs
 assembly appointed guards looking after cropping areas

(denomination Pongos Grande, Huancavelica, Peru)

Vila Kapi old cultivar name (potato; Bertonio, 1612)

Villa cultivar name (potato)

Villa Hermosa research community (this thesis), literally "beautiful town"

VIIa Talla old cultivar name (potato; Bertonio, 1612)
Wacha escape or volunteer potato (Quechua)

Wachwa(pa) goose('s) (Quechua)

Wachwapa Qallun cultivar name, (potato, Adg), literally "goose's tongue"

Waka(pa) cow('s) (Quechua)

Wakapa Qallun cultivar name (potato; Adg), literally "cow's tongue"

Waña cultivar group (potato), bitter
Wañu wañu tullu weak stem (Quechua)
Wayru cultivar group (potato)
Wayta flower (Ouechua)

Wayta Chuco cultivar name (potato), literally "oblique flower"

Waytaq anaqta Late flowering (Quechua)

Witqis cultivar name (potato; Cha), literally "tears"

Yakuycha see Chiwa Yana black (Quechua)

Yana Gaspar cultivar name (potato; Adg)
Yana Ipillu cultivar name (potato)

Yana Lastash folk varietal (semi-wild / consumed potato)

Yana Llumchuy cultivar name (potato), literally "black makes daughter-in-law cry"

Waqachi

Yana Manwacultivar name (potato; Adg)Yana Ñatacultivar name (potato; Stn)Yana Panwacultivar name (potato; Adg)

Yana Pasña cultivar name (potato), literally "black girl"
Yana Ritipa Sisan cultivar name (potato), literally "black snow glint"

Yana Siri cultivar name (potato; Cur / Juz), bitter

Yana Sunqu Dusis cultivar name (potato; Gon)

Yana Suytu cultivar name (potato), literally "black long"

Yana Waña cultivar name (potato; Cur), bitter Yana Wayru cultivar name (potato; Cha) Yanu tullu thin stem (Quechua)

Yauli district (province of Huancavelica)

Yawar blood (Quechua)

Yawar Ñawi Pasña cultivar name (Quechua), literally "blood-eyed girl"

Yungay cultivar name (potato; Tbr)

Yupanakuy footplough (chakitaklla) competition between farmer groups and

communities in *chacmeo* tillage

Yura herbaceous plant (Quechua)

Yuraq white (Quechua)

Yuraq Gaspar cultivar name (potato; Adg)
Yuraq Ipillu cultivar name (potato; Adg)

Yuraq Lastash folk varietal (semi-wild / consumed potato)

Yuraq Lui cultivar name (potato; Adg), bitter Yuraq Manwa cultivar name (potato; Adg), bitter

Yuraq Pasña cultivar name (potato; Gon), literally "white girl"

Yuraq Qanchillu cultivar name (potato)

Yuraq Ritipa Sisan cultivar name (potato), literally "white snow glint"

Yuraq Siri cultivar name (potato; Cur / Juz), bitter

Yuraq Sisa Wayru cultivar name (potato; Cha)

Yuraq Suytu cultivar name (potato), literally "white long"

Yuraq Suytu Siri
Yuraq Tumbay
Yuraq Waña

cultivar name (potato; Juz)
cultivar name (potato; Stn)
Yuraq Waña

cultivar name (potato; Cur), bitter

Yuraq Wayru cultivar name (potato)

Yuyo weedy vegetable (Brassica rapa)

Zanco dish (flour with pig fat)

Appendices

Appendix I. Formal morphological potato descriptors, characters, values, and their environmental stability

Descriptor	Character	Values	Environme Stable Yes	
I. Plant habit	-	1) erect, 2.) semi-erect, 3)decumbent, 4) prostrate, 5) semi-rosette, 6) rosette		Х
II. Leaf shape	Type of dissection	1) undissected, 2) pinnatilobed, 3) dissected	X	
	Number of primary lateral leaflets	0) absent, 1) 1 pair, 2) 2 pairs, 3) 3 pairs, 4) 4 pairs, 5) 5 pairs, 6) 6 pairs, 7) 7 pairs or more	Х	
	Number of interjected leaflets between primary lateral leaflets	0) absent, 1) 1 pair, 2) 2 pairs, 3) 3 pairs, 4) 4 pairs or more		X
	Number of interjected leaflets among petiolule	0) absent, 1) 1 pair, 2) 2 pairs, 3) 3 pairs, 4) 4 pairs or more		X
III. Stem color	-	1) green, 2) green with few spots, 3) green with many spots, 4) pigmented with abundant green, 5) pigmented with little green, 6) reddish, 7) purplish		Х
IV. Stem wing shape	-	0) absent, 1) straight, 2) undulate, 3) dentate	Х	
V. Degree of flowering	-	0) without flower buds, 1) abortion of flower buds, 3) scarce flowering, 5) moderate flowering, 7) profuse flowering		Х
VI. Corolla shape	-	1) stellate, 3) semi-stellate, 5) pentagonal, 7) rotate, 9) very rotate	Х	
VII. Flower color	Predominant color	1) white, 2) red-pinkish, 3) red-purplish, 4) blue, 5) blue-purplish, 6) lilac, 7) purple, 8) violet		Х

	Intensity of predominant color	1) bright, 2.) intermediate, 3) dark		X
	Secondary color	0) absent, 1) white, 2) red-pinkish, 3) red-purplish, 4) blue, 5) blue-purplish, 6) lilac, 7) purple, 8) violet		X
	Distribution of secondary color	· · · · · · · · · · · · · · · · · · ·		X
VIII. Anther pigments	-	0) absent, 1) pigmented anther stripe (AS), 2) pigmented anther tip (AT), 3) AS and AT, 4) red-brown anthers	Х	
IX. Pistil pigments	-	0) absent, 1) pigmented stigma (PS), 2) pigmented ovary (PO), 3) pigmented ovary wall (OW), 4) PS and PO, 5) PS and OW, 6) PO and OW, 7)PS, PO and OW, 8) other (pigmented style)	X	
X. Calyx color	-	1) green, 2) green with few spots, 3) green with many spots, 4) pigmented with abundant green, 5) pigmented with little green, 6) reddish, 7) purplish	X	
XI. Pedicel color	-	1) green, 2) only articulation pigmented, 3) slightly pigmented along the pedicel, 4) slightly pigmented along the pedicel and articulation, 5) pigmented above the articulation, 6) pigmented below the articulation, 7) predominantly pigmented and green articulation, 8) completely pigmented		X
XII. Berry color	-	1) green, 2) green with few white spots, 3) green with white streaks, 4) green with abundant white spots, 5) green with pigmented areas, 6) green with pigmented streaks, 7) predominantly pigmented	X	
XII. Berry shape	-	1) round, 2) round with mucro, 3) oval, 4) oval with mucro, 5) conical, 6) long conical, 7) pyriform	X	
XIV. Tuber skin color	Predominant color Intensity of predominant color	1) white-cream, 2) yellow, 3) orange, 4) brown, 5) pink, 6) red, 7) red-purple, 8) purple, 9) blackish 1) bright, 2.) intermediate, 3) dark	X	X
	Secondary color	0) absent, 1) white-cream, 2) yellow, 3) orange, 4) brown, 5) pink, 6) red, 7) red-purple, 8) purple, 9) blackish	X	

	Distribution of secondary color	0) absent, 1) eyes, 2) eyebrows, 3) splashed, 4) scattered, 5) spectacled, 6) stippled, 7) few spots	X	
XV. Tuber shape	General shape	1) compressed, 2) round, 3) ovate, 4) obovate, 5) elliptic, 6) oblong, 7) long-oblong, 8) elongate	X	
	Unusual shape	0) absent, 1) flattened, 2) clavate, 3) reniform, 4) fusiform, 5) falcate, 6) spiral, 7) digitate, 8) concertina shaped, 9) tuberose	Χ	
	Eye depth	1) protruding, 3) shallow, 5) medium, 7) deep, 9) very deep	Χ	
XVI. Tuber flesh color	Predominant color	1) white, 2) cream, 3) yellow (bright), 4) yellow, 5) yellow (intense), 6) red, 7) purple, 8) violet		Х
	Secondary color	0) absent, 1) white, 2) cream, 3) yellow (bright), 4) yellow, 5) yellow (intense), 6) red, 7) purple, 8) violet		X
	Distribution of secondary color	0) absent, 1) few spots, 2) scattered areas, 3) narrow vascular ring, 4) broad vascular ring 5) vascular ring and medulla, 6) all flesh except medulla, 7) other (spotted)),	Х
XVII. Sprout color	Predominant color	1) white-greenish, 2) pink, 3) red, 4) purple, 5) violet	X	
	Secondary color	0) absent, 1) white-greenish, 2) pink, 3) red, 4) purple, 5) violet	X	
	Distribution of secondary color	0) absent, 1) at the base, 2) at the apex, 3) lightly scattered throughout, 4) heavily scattered throughout, 5) in the buds	Х	

Adapted from: Gómez, 2000; Huamán and Gómez, 1994.

Appendix II. Vernacular names in Quechua, Aymara, and Spanish for wild potato species

	Vernacular name	Written variants	Source
Quechua	Allqu Papa	Alkko, Alcco	8
	Ama Papa	Amaa	8
	Añas(pa) Papa	Añaz	3, 7, 8, 13
	Araq Papa	Aracc	8
	Atoq(pa) Papa	Atocc, Atoʻq, Atoj, Atokcpa	1, 6, 7, 8, 9, 11, 12, 13, 14
	Atoqpa Akshu		4, 5
	Auqui(llo) Papa		8
	Aya Papa Kita Bana	Vkita Viti Vita Vitha Quita	7, 8, 13
	Kita Papa Kapu	Kkita, K'iti, K'ita, K'itha, Quita Kkapu	1, 7, 8, 9, 11 7
	Mallku Papa	ккари	14
	Maula Papa		8
	Маша Гара Ñаира Рара		8
	Pisqu Papa	Pishgo, Piscco, Pishu	8
	Pisqu Akshu	Pishgo, Piscco, Pishu	8
	Purum Papa	Purun	8
	Qacha Papa	Jacha	8
	Qampatu Papa	Jampatu	8, 9
	Qupay(pa) Papa	Jupay(pa)	8
	Sacha Papa	Jupay (pa)	3, 11
	Uchika		7
	Utu(pa) Papa	Llutt'u	8,9
Aymara	Apharu (Choque)	Apfaru, Aparu, Aparoma, Apharuma	1, 2, 7, 8, 9, 10, 11, 12
	(Gentil) Achochil Choque	•	8,9
	lpi Amka	lpi	1, 2, 7
	Kipa Choque	Ckipa, Quipa	9
	Kita	Kkita, K'iti, K'ita, K'itha, Quita	12
	Llillicoya		7
	Puyuli		8
Spanish	Chaucha de Zorro		8
	Cuenca Papa		8
	Papa Cholón		8
	Papa Cimarrona	Cimarrón	8, 13
	Papa de Abuelo		8
	Papa de Chancho		9
	Papa (del) Gentil		8, 13
	Papa del Inca		8
	Papa de Loma(s)		8
			8
	Papa del Macho		
	Papa de(l) Monte		8
	Papa de(l) Monte (Papa) Name		8 8
	Papa de(l) Monte (Papa) Name Papa de Pájaro		8 8 8
	Papa de(l) Monte (Papa) Name Papa de Pájaro Papa del Puro Macho		8 8 8
	Papa de(l) Monte (Papa) Name Papa de Pájaro		8 8 8

Sources: 1. Ballón Aguirre and Cerrón-Palomino (2002); 2. Bertonio (1612); 3. Brack Egg (1999); 4. Brush (1980); 5. Brush et al. (1980), 6. Cusihuaman (1976); 7. Hawkes (1947); 8. Ochoa (1999); 9. Ochoa (2001); 10. PRATEC (1997); 11. PRATEC (1999a); 12. PRATEC (1999b); 13. Soukup (1994); 14. Vargas (1936)

Appendix III. Vernacular names of wild potato species in Quechua, Aymara, and Spanish, and the formal species and regions for which they were reported by Carlos Ochoa (1999, 2001)

	Vernacular name	Species and location (department, country)
Quechua	Allqu Papa	Solanum bukasovii (Cusco, Peru); S. marinasense (Cusco, Peru); S. megistacrolobum (Cusco, Peru); S. sparsipilum (Bolivia); S. sucrense (Chuquisaca, Bolivia)
	Ama Papa	S. acroglossum (Huánuco, Peru); S. ariduphilum (Huánuco, Peru); S. chomatophilum (Huánuco, Peru)
	Añas(pa) Papa	S. bukasovii (Puno, Peru); S. immite (La Libertad, Peru); S. median. (Lima, Peru); S. multiinterruptum (Lima, Peru)
	Araq Papa	S. raphanifolium (Cusco, Peru); S. sparsipilum (Cusco, Peru)
	Atoq(pa) Papa	S. acaule (Cusco, Peru); S. augustii (Ancash, Peru); S. bukasovii (Ayacucho and Cusco, Peru); S. huancavelicae (Huancavelica, Peru S. lignicaule (Cusco, Peru); S. multiinterruptum (Ancash, Peru); S. sogarandinum (Ancash, Peru); S. velardei (Apurimac, Peru)
	Atoqpa Akshu	-
	Auqui(llo) Papa Aya Papa	S. acroglossum (Pasco, Peru); S. ambosinum (Huánuco, Peru) S. albicans (Cariguarazo, Ecuador)
	Kita Papa	S. boliviense (Chuquisaca, Bolivia); S. bukasovii (Ayacucho and Puno, Peru); S. megistacrolobum (Cusco, Peru); S. raphanifolium (Cusco, Peru); S. sparsipilum (Cusco and Puno, Peru)
	Кари	-
	Mallku Papa	-
	Maula Papa	S. bukasovii (Cusco, Peru)
	Ñaupa Papa	S. lignicaule (Cusco, Peru)
	Pisqu Papa	S. albicans (Cajamarca, Peru); S. chomatophilum (Huánuco, Peru); S. sparsipilum (Bolivia)
	Pisqu Akshu	S. bukasovii (Junín, Peru)
	Purum Papa	S. ambosinum (Pasco, Peru); S. scabrifolium (Huanuco, Peru)
	Qacha Papa	S. salasianum (Huánuco, Peru)
	Qampatu Papa	S. raphanifolium (Cusco, Peru); S. sparsipilum (Bolivia)
	Qupay(pa) Papa	S. acaule (Junín and Pasco, Peru); S. bukasovii (Pasco, Peru); S. dolichocremastrum (Ancash, Peru)
	Sacha Papa	-
	Uchika	-
	Utu(pa) Papa	S. berthaultii (Chuquisaca, Bolivia); S. sparsipilum (Cusco, Peru); S. tarapatanum (Cusco, Peru)
Aymara	Apharu (Choque)	S. acaule (La Paz, Bolivia; Puno, Peru); S. berthaultii (Cochabamba, Bolivia); S. chacoense (Santa Cruz, Bolivia); S. sparsipilum (Cochabamba and La Paz, Bolivia); S. tapojense (Puno, Peru)
	(Gentil) Achochil Choque	S. candolleanum (La Paz, Bolivia)
	lpi amka	-
	Kipa Choque	S. flavoviridens (La Paz, Bolivia); S. sparsipilum (La Paz, Bolivia)
	Kita	-
	Llillicoya	-
	Puyuli	S. limbaniese (Puno, Peru)
Spanish	Chaucha de Zorro	S. chomatophilum (La Libertad, Peru)
•	Cuenca Papa	S. bukasovii (Pasco, Peru)
	Papa Cholón	S. laxissimum (Huánuco, Peru)
	Papa Cimarrona	S. medians (Lima, Peru); S. multiinterruptum (Lima, Peru);
		S. neoweberbaueri (Lima, Peru)

Papa de Abuelo S. bukasovii (Ayacucho, Peru); S. cantense (Lima, Peru);

S. multiinterruptum (Lima, Peru)

Papa de Chancho

S. tarijense (Tarija, Bolivia)

Papa (del) Gentil S. blanco-galdosii (Cajamarca, Peru); S. bukasovii (Junin, Peru);

S. cantense (Lima, Peru); S. chomatophilum (Ancash, Peru);

S. dolichocremastrum (Ancash, Peru); S. humectophilum (Amazonas, Peru); S. hypacrarthrum (Lima, Peru); S. irosinum (Cajamarca, Peru); S. multiinterruptum (Ancash, Peru); S. simplicissimum (Lima, Peru);

S. wittmackii (Lima, Peru)

Papa del Inca S. urubambae (Cusco, Peru)

Papa de Loma(s) S. chancayense (Lima, Peru); S.mochiquense (La Libertad, Peru)

Papa del Macho S. humectophilum (Amazonas, Peru)

Papa de(I) Monte S. ingaefolium (Piura, Peru); S. laxissimum (Huánuco, Peru); S. santolallae (Cusco, Peru); S. urubambae (Cusco, Peru)

S. huarochiriense (Lima, Peru); S. simplicissimum (Lima, Peru) (Papa) Name Papa de Pájaro S. peloquinianum (Ancash, Peru) Papa del Puro Macho S. burkartii (Amazonas, Peru) Papa de Wisco S. raquialatum (Piura, Peru)

Papa del Zorro S. anamatophilum (Ancash, Peru); S. bukasovii (Ayacucho, Peru);

> S. candelarianum (Santa Cruz, Bolivia); S. chacoense (Santa Cruz, Bolivia); S. chiquidenum (Cajamarca and La Libertad, Peru); S. chomatophilum (Huanuco, Peru); S. immite (La Libertad, Peru); S. incahuasinum (Lambayeque, Peru); S. jalcae (La Libertad, Peru); S. lopez-camarenae (Cajamarca, Peru); S. medians (Lima, Peru); S. mochiquense (Cajamarca, Peru); S. multiinterruptum (Lima, Peru); S. neocardenasii (Santa Cruz, Bolivia); S. nubicola (Huanuco, Peru); S. olmosense (Lambayeque, Peru); S. orophilum (Ancash, Peru); S. piurae (Piura, Peru); S. sogarandinum (La Libertad, Peru);

S. tarijense (Tarija, Bolivia)

Source: Ochoa (1999, 2001)

Appendix IV. Vernacular names in Quechua, Aymara, and Spanish for semi-wild potato species and escapes

Semi-wild	Name	Written variants	Sources
Quechua	Araq Papa Ara'qua, Araj, Araga	Arak, Aracca,	Ballón Aguirre and Cerrón-Palomino (2002); Cusihuaman (1976); Hawkes (1947); PRATEC (1999a); Vargas (1936)
	Allqu Papa Chayka Papa Curo	Alkko Papa	Hawkes (1947) Pers. obs. PRATEC (1999b)
	Curo Kurao Akshu		Brush (1980); Brush <i>et al.</i> (1980)
	Machuq Papa	Machucc	Vargas (1936)
	Pisqu Papa	Ppisco Papa	Hawkes (1947)
Aymara	Japu		Bertonio (1612); Hawkes (1947)
	Lelekkoya		Ochoa, 2001
Spanish	Papa Curao		Pers. obs.
	Papa de Abuelo		Brack Egg (1999)
	Papa Gentil Semillu		Cabieses (1995), Pers. obs.; PRATEC (1999a) Ochoa, 2001
Escapes	Name	Written variants	Sources
Quechua	Papa Wacha		Pers. obs.
	Kipa Papa		PRATEC (1999a)
	Cachu		Hawkes (1947)
	Koyu Papa Siwa	Sihua	Hawkes (1947) Hawkes (1947)
Aymara	Anakachu		Hawkes (1947)
•	Kea	Kkea	Ballón Aguirre and Cerrón-Palomino (2002); Bertonio (1612); Hawkes (1947)
		141 : 1411 :	Hawkes (1947); PRATEC (1997); PRATEC (1999a);
	Kipa (Choque)	Kkipa, K'hipa (Choque)	PRATEC (1999b)
Spanish	Kipa (Choque) Kipa		

Appendix V. Basic information of regular markets visited and vendors surveyed

Market	Locality		Frequency	Number of:	er of:	Sample size (n)	Type of vendors surveyed (%)	ndors I (%)	Type	Type of presentation by vendors (%)	tation %)
	Province	District		Potato vendors	Daily visitors		Wholesaler	Retailer	Stall	Pave- ment	Truck
Ccochaccasa Market	Angaraes	Ccochaccasa	Weekly	∞	300	Ŋ	0.09	40.0	1	0.09	40.0
Huancavelica Sunday Market	Huancavelica	Huancavelica	Weekly	15	650	œ	87.5	12.5	12.5	ı	87.5
Paucara Sunday Market	Acobamba	Paucara	Weekly	15	200	12	50.0	50.0	33.3	58.3	8.3
Pampas Sunday Market	Tayacaja	Pampas	Weekly	70	650	16	43.8	56.3	12.5	50.0	43.8
Lircay Sunday Market	Angaraes	Lircay	Weekly	10	009	6	33.3	66.7	1	88.9	11.1
Huancavelica Saturday Market	Huancavelica	Huancavelica	Weekly	2	250	м	33.3	66.7	1	2.99	33.3
Yauli Saturday Market	Huancavelica	Yauli	Weekly	7	100	2	ı	100	50.0	50.0	1
Pasos Saturday Market	Tayacaja	Pasos	Weekly	9	350	м	33.3	66.7		100	
Permanent Market Huancavelica Huancavelica	Huancavelica	Huancavelica	Daily	24	650	15	ı	100	80.0	20.0	1
Overall						73	38.4	61.6	27.4	47.9	24.7

Appendix VI. Basic information of seed fairs visited

Fair	Organization ¹	Date	Year	Locality		No. par	No. participants Type of competitions ²	Type o	fcomp	etitio	ns ²	Prizes	Prizes / Incentives ³	ntive	.S3
		Visited	fair	District	Province	Crops	Native Potato	BD	9	£	LS	0	S	Σ. _	믣
V Feria Agricola	MUN, MINAG	16-07-2005	2001	Caja	Acobamba	7	2	×	×	×		×		×	
National Potato Day	MUN, MINAG	29 / 30-05-2006	2006	Paucara	Acobamba	59	19	×	×	×		×	×	×	
VIII Expo Agro Lircay	MUN, MINAG	17 / 18-06-2006	1999	Lircay	Angaraes	15	œ	×	×		×	×	×	×	
XII Expo Agro Yauli	MINAG	17-06-2006	1995	Yauli	Huancavelica	10	∞	×	×		×	×	×	×	
III Feria Agropecuaria	MUN, MINAG	06-05-2006	2004	Huayllay Grande	Angaraes	10	9	×	×		×		×	×	
ll Festi Agro Huancavelica	RG, MINAG, PRONAMACHS, NGO's	24 / 27-06-2006	1990	Huancavelica Huancavelica	Huancavelica	26	19	×	×	×	×	×	×		
Concurso de Semillas	MUN, MINAG, NGO, INIA, CIP	11-06-2006	2006	Yauli	Huancavelica	28	24	×	×				×		
IV Feria Huanaspámpa	MUN, MINAG	08-06-2006	2003	Acoria	Huancavelica	9	4	×		×	×			×	
Expo Yauris 2006	MUN, MINAG, NIA	25 / 27-07-2006	1980	Huancayo	Huancayo	œ	4	×	×	×	×	×			
Feria Agropecuaria	MUN, MINAG	22 / 23-07-2006	2002	Pampas	Tayacaja	7	4	×			×	×			×

¹ MUN = Municipality, MINAG = Ministry of Agriculture, RG = Regional Government, PRON = PRONAMACHCS (*Programa Nacional de Manejo de Cuencas y Conservación de Suelos*), INIA = *Instituto Nacional de Investigación Agrania*; NGO = Non Governmental Organization; CIP = International Potato Center; ² BD = biodiversity (agricultural), LD = local dishes, HC = handicrafts, LS = livestock; ³ TO = tools, KU = kitchen utensils, FS = food stuff, FE = fertilizers

Appendix VII. Potato cultivars offered by vendors at regular markets (2005; n=72)

Hipproved Native- I floury I floury I floury I have ills. A marills and ills. A marilla Crespa' A marilla Crespa' A marilla Crespa' A marilla Crespa' A camotillo' X X X Capiro' X X Capiro' X X X X X X X X X X X X X X X X X X X		Native cultivar bitter (%) 9.7 23.6 31.9 5.6 2.6	Av. 190	SD (±)	Min.	No.		(+) GS	Z.	
ru' is' A Runtus' A Crespa' Ilo' In' A Akan' a Akan' queña' fia' K K K K K K K K K K K K K		9.7 23.6 31.9 31.9 5.6 5.6	190				Av.))		Мах.
is' X a Runtus' X a Crespa' X IIo' X IIo' X in' X a' a' a' a Akan' X queña' X fia' X ita' X		23.6 31.9 5.6 27.8	661	221	18	200	1.03	0.08	1.00	1.20
a Runtus' a Crespa' X IIo' IIo' X (*) Ia' A A A A A A A A A A A A A A A A A A A		31.9 5.6 27.8	-	1141	40	2000	0.61	0.10	0.40	0.75
a Crespa' X X X X X X X X X X X X X X X X X X X		5.6 27.8 25.6	977	1386	_	2000	0.85	0.21	09.0	1.20
۱۱۵٬ X ۱۱۵٬ X ۱۱۵٬ X (*) ۱۵٬ ۱۵٬ ۱۵٬ ۱۵٬ ۱۵٬ ۱۵٬ ۱۵٬ ۱۵٬ ۱۵٬ ۱۵٬		27.8	1245	1128	80	2400	0.85	0.10	0.80	1.00
IIo' X X X X X X X X X X X X X X X X X X X		ששכ	754	8/6	20	3500	0.61	0.09	0.50	0.75
in' X (*) Na' Na' A Akan' queña' tia' X ita' X		0.02	145	64	80	200	0.90	0.14	0.70	1.00
(*) ha' ha' he Pasña' a Akan' queña' fia' kta' kta' kta' kta' kta' kta' kta' kt		83.3	722	1124	30	0009	0.64	0.18	0.40	06.0
(*) na' na' ne Pasña' a Akan' queña' ña' x ifa' x ita' x		8.3	478	290	120	1000	0.63	0.10	0.50	0.75
na' ne Pasña' a Akan' queña' ña' X ita' X		11.1	117	157	30	200	0.70	0.24	0.40	1.00
ne Pasña' 1' a Akan' queña' ña' X fta' X oli', X		1.4	200		200	200	0.80		0.80	0.80
i' a Akan' queña' queña' ña' X ita' X		1.4	10		10	10	09.0		09.0	09.0
a Akan' queña' queña' ña' X ita' X		2.8	32	11	24	40	0.65	0.21	0.50	0.80
queña' queña' x ita' oli' X		1.4	12		12	12	1.00	0.00	1.00	1.00
ña' kta' oli'		5.6	588	118	200	750	0.81	0.13	0.70	1.00
ña' ita' oli'		33.3	315	288	18	1000	0.82	0.14	09.0	1.20
××		1.4	2		2	5	0.80		0.80	0.80
××		1.4	4800	,	4800	4800	0.90		0.90	06.0
××		41.7	476	749	10	4000	0.95	0.14	09.0	1.20
×		5.6	395	122	280	200	0.68	0.10	09.0	0.80
		26.4	840	1634	80	7500	0.94	0.14	0.70	1.20
		27.8	914	1281	100	4000	0.63	0.11	0.40	0.80
'Traqin Waqachi'		1.4	20	,	20	20	0.80		0.80	0.80
'Renacimiento' X		1.4	100		100	100	09.0		09.0	09.0
'Revolución' X		2.8	256	345	12	200	0.55	0.07	0.50	09.0
Siri'	×	1.4	180	,	180	180	1.80	,	1.80	1.80
'Tumbay'		2.8	360	339	120	009	0.80		0.80	0.80
'Villa'		11.1	346	314	40	850	0.61	0.15	0.50	0.75
'Yungay' X		72.2	689	277	24	4500	0.65	0.14	0.40	1.00

1 Prices based on ware and seed potatoes between November and December 2005 (exchange rate 1 USD \$ = 3.33 Soles); * Chaqru = complete mixtures of native-floury cultivar

Appendix VIII. Fields affected, damage perceived and levels of yield reduction after a severe regional frost for selected communities in Huancavelica

Community	z	Ē	nproved cultivars	tivars	Nati r (sing	Native-floury cultivars (single cultivar stands)	litivars ands)	Native (mixed	Native-floury cultivars (mixed cultivar stands)	tivars nds)	Native-b	Native-bitter cultivars	ars
		Fields affected (%)	Perceived Level of level of level of damage ¹ reduction (%)	Level of yield reduction ² (%)	Fields affected (%)	Fields Perceived affected level of (%) damage ¹ (%)	Level of yield reduction ² (%)	Fields affected (%)	Fields Perceived Level of affected level of yield (%) damage¹ reductii (%) (%)	Level of yield reduction ² (%)	Fields affected (%)	Fields Perceived Level of affected level of yield (%) damage¹ reductii	Level of yield reduction²
Pucara	56	100	84.3	81.3	100	81.0	74.7	100		63.3	100	75.0	72.8
Villa Hermosa	24	100	81.8	56.4	97.1	79.2	77.5	8.76		81.4	100	83.1	72.2
Chuñunapampa	25	0.86	9.99	69.5	100	64.9	63.1	100	60.2	62.2	100	70.2	59.9
Sotopampa	25	79.5	69.2	76.0	95.5	89.1	82.6	77.5		73.6	100	97.0	11.1
Ccasapata	30	92.3	64.8	65.2	97.6	62.4	64.9	91.3		74.8	95.2	82.4	72.0
Santa Rosa	25	100	62.4	78.5	100	55.8	78.7	100		81.8	72.0	49.4	85.0
Ccollpaccasa	25	100	82.3	85.6	98.3	79.1	81.5	98.6		82.8	100	83.9	83.9
Huachua	25	86.4	55.7	79.1	81.9	49.6	70.7	93.5		67.7	92.0	2.09	46.4
Chopccapampa	20	100	85.1	85.9	100	88.7	91.1	100		90.6	100	93.8	95.1
Limapampa	25	89.5	87.2	80.7	96.2	86.5	76.3	9.76		71.4	94.4	94.3	92.2
Overall	280	95.3	7.97	75.8	95.8	70.5	76.2	95.5		77.2	97.6	72.9	70.4

 1 = at the moment when the frost affected (17-02-2007); 2 = at the moment of harvest

Appendix IX. Scale of cultivar loss for potato and three cultivar categories after a severe regional frost

Δ.	Potato overal	rerall			Improved cultivars	d culti	ivars			Native-floury cultivars	oury	culti	/ars		Native-b	Native-bitter cultivars	vars	
arm	ers	No. cultivars lost	ivars	lost	Farmers No. cultivars lost	No. CL	ıltiva	rs los	ts	Farmers No. cultivars lost	No.	ultiva	ırs lo	ょ	Farmers	Farmers No. cultivars lost	vars	lost
havin cultiv (%)	g ars	Av. SD (±)	<u> </u>	SD Min. Max. (±)	having cultivars (%)	Ą.	SD (±)	. <u>=</u>	lax.	having Av. SD Min. Max. cultivars (±) (%)	Ř.	S E	Air.	Иах.	having cultivars (%)	Av. SD (±)	. <u>.</u>	Мах.
0.4	_	3.0 2.4	-	7	19.2	1.2	9.4	_	2			2.4	7	7			1	
0.0	_	7.3 4.3	-	15	0				,		7.2	4.2	_	14	4.2	1.0 0	-	-
ö		2.4 1.6	-	7	0				,		2.4	4.	_	9	12.0	1.0 0	-	-
9.		2.7 1.3	-	7	40.0	1.2	0.4	_	7		. 7.7	9.1	_	7	16.0	1.0 0	-	-
6.7		3.5 1.9	-	9	10.0		0	_	_	0.09	. 6.2	8.	-	7	30.8	1.3 0.5	-	7
8		5.0 2.7	-	13	24.0	1.7	.5	_	7			2.3	7	1	8.0	1.0 0	-	-
8		6.7 2.4	7	12	36.0	1.3	0.5	_	7			2.8	_	12	32.0	1.1 0.4	-	7
9.9		5.6 3.0	-	1	24.0	1.7	8.0	_	3			2.4	_	10	28.0	1.3 0.8	-	٣
2		4.6 2.6	-	10	0.09	1.2	9.4	_	2			2.1	_	10	14.0	1.3 0.5	-	7
Ċ.	0	5.1 3.0	-	10	64.0	1.4	0.5	_	2			2.4	_	œ	12.0	1.0 0	-	-
٠,	75.1	4.7 2.9	-	15	30.4	1.3	0.5	_	m		4.3	2.7	_	14	15.4	1.2 0.4	-	m

Summary

In-situ conservation

Two types of *in-situ* conservation of crop genetic resources can be distinguished: farmer-driven and externally driven. The first is subject of this thesis and refers to the persistence of potato genetic resources in areas where everyday practices of farmers maintain diversity on-farm. The second concerns the more recent phenomenon of Research & Development (R&D) interventions which aim to support *in-situ* conservation by farmers. In this study, farmer-driven *in-situ* conservation of the potato in the central Andes of Peru is investigated at different system levels from alleles, cultivars, and botanical species up to the level of the landscape, as well as the interconnected seed and food systems. Dimensions of time and space are inferred upon by taking both annual and longer-term spatial patterns into account. Further, diversity is linked to selected farmer-based and external drivers.

Objective and study area

The overall objective of the study is to enhance our understanding of farmer-driven *in-situ* conservation and the context in which it takes place. The main field research was conducted between 2003 and 2006 in eight farmer communities following a north-south transect through the department of Huancavelica. Communities were selected on the basis of distribution and distance along the north-south transect, tradition of potato cultivation, ethnicity, and relative distance from major markets or cities. Depending on the specific dimension of farmer-driven *in-situ* conservation investigated, a range of different methods and tools were used. Chapter 1 provides a brief description of the study area and an overview of the research methods used.

Species, cultivar and allelic diversity

In chapter 2 the species, morphological and molecular diversity of Andean potatoes in Huancavelica is treated at different scales of conservation: farmer family, community, geographically distanced, regional, *in-situ* and *ex-situ* subpopulations. The infraspecific diversity of *in-situ* collections was characterized using morphological descriptor lists and 18 polymorphic microsatellite markers (SSR). Botanical species were determined through ploidy counts in combination with morphological keys. Datasets were used for descriptive statistics, (dis)similarity analysis, dendrogram construction, cophenetic analysis, matrix correlations calculations (Mantel tests), and Analysis of Molecular Variance (AMOVA).

Results show that farmers in Huancavelica maintain high levels of species, morphological and molecular diversity. All cultivated potato species with the exception of *Solanum phureja* and *Solanum ajanhuiri* proved to be present. Tetraploid species were most abundant followed by diploids, triploids and pentaploids. A total of 557 morphologically unique cultivars were identified based on the morphological characterization of 2,481 accessions belonging to 38 *in-situ* collections. Genetic fingerprinting of 989 accessions belonging to 8 *in-situ* collections resulted in the identification of 406 genetically unique cultivars. AMOVA shows that the principal source of molecular variation is found within rather than between geographically distanced and farmer family subpopulations. No evidence of genetic erosion was found as the contemporary regional *in-situ* population and a geographically restricted subset of CIP's *ex-situ* core collection share 98.8% of allelic diversity. Yet, *in-situ* collections contain numerous unique genotypes.

Indigenous biosystematics

The indigenous biosystematics of potatoes (folk taxonomy, folk descriptors and nomenclature) is investigated in chapter 3. The chapter includes an extensive literature review on the subject. Folk taxonomy was investigated with the use of grouping exercises with farmers, participant observation, and comparison

of farmer-recognized groups with formal classification based on morphological descriptors and 18 polymorphic microsatellite markers (SSR). Analysis of the latter was based on (dis)similarity analysis, dendrogram construction and consequent levels of coherent clustering by folk taxonomic entity (folk specific and varietal taxon). Ethnobotanical free and indicated listing exercises with farmers were used for research concerning folk descriptors. Descriptive statistics were used for analysis and interpretation. Nomenclature was investigated by applying nomenclature surveys, participant observation and basic ethnolinguistic analysis of regional names.

Folk taxonomy of the potato consists of no less than five ranks. The folk generic rank is composed of three taxa: Araq Papa (semi-wild / consumed), Papa Tarpuy (cultivated / consumed), and Atoq Papa (wild / not consumed). Folk specific taxa (= cultivar groups) and varietal taxa (= cultivars) within the generic taxon of Papa Tarpuy are abundant. Use categories and agroecological criteria are of little importance in the folk taxonomical system of the potato. Folk varietal taxa cluster well when using formal morphological descriptors; folk specific taxa less so. A moderate concordance, albeit with considerable exceptions, exists between folk specific or varietal taxa and their genetic make-up as characterized with molecular markers (18 SSR microsatellites). The coherence of clustering in a dissimilarity tree varies for each folk specific or varietal taxon considered. Farmers use 22 plant and 15 tuber folk descriptors with recognized character states in the Quechua language. Farmers are well able to recognize specific cultivars based on aboveground plant parts only (without exposing tubers). Nomenclature is regionally consistent for common cultivars, while inconsistent for scarce cultivars. Primary cultivar names (nouns) generally refer to a folk specific taxon through predominant metaphorical reference to tuber shape. Secondary cultivar names (adjectives) predominantly provide direct reference to tuber color.

Annual spatial patterns

Annual spatial management of the potato consists of cropping and labor calendars, field scattering practices, and genotype by environmental management. These three dimensions of agrobiodiversity management are explored in chapter 4. A structured survey was conducted to investigate the potato cropping and labor calendars. Participatory cartography resulted in the detailed mapping of 601 scattered potato fields, including their cultivar content, belonging to a total of 122 households. A genotype by environment (GxE) experiment employing 4 environments and 31 cultivars was conducted following an altitudinal transect. Data obtained was analyzed and interpreted using descriptive statistics, correlation analysis, Geographical Information Systems (GIS), Additive main Effects and Multiplicative Interaction (AMMI) analysis, and analysis of variance (ANOVA).

The annual distribution of tasks and labor is primarily an adaptation to the single-season rain-fed character and climate extremes of high-altitude agriculture. Three different footplough-based tillage systems allow farmers to efficiently manage scarce labor availability for soil preparation. Native-floury, nativebitter and improved potato cultivars show considerable overlap concerning their altitudinal distribution patterns. The notion that these cultivar categories occupy separate production spaces (so-called "altitudinal belts") is rejected as results show that differences between the altitudinal medians for areal distribution by altitude of the different cultivar categories are modest (chapter 4). Field scattering is based on a combined logic which results in a patchy distribution of potato genetic diversity across the agricultural landscape. Depending on the community, farmers annually crop an average of 3.2 to 9.1 potato fields measuring between 660 to 1,576 m² and containing up to a hundred cultivars per field. However, neither field scattering nor the management of high levels of diversity by farmers is a direct consequence of niche adaptation as most cultivars are versatile (chapter 4). Rather, it is suggested that farmers conduct annual spatial management by deploying combined tolerance and resistance traits imbedded in particular cultivar combinations in order to confront the predominant biotic and abiotic stresses present in different agroecologies. Andean farmers manage GxE adaptation for overall yield stability rather than fine-grained environmental adaptation of native cultivars.

Dimensions of land use

Three specific dimensions of potato land use were researched in order to gain insights into possible contemporary changes affecting the *in-situ* conservation of potato genetic resources: land use tendencies, rotation designs and their intensity, and sectoral fallowing systems (chapter 5). The main research method involved participatory cartography using printed poster-size high-resolution Quickbird satellite images combined with in-depth consultation through interviews and focus group meetings with members of the communities. A total of 4,343 fields and their 1995-2005 crop contents were mapped. The evolution over a

30-year time-span (1975-2005) of traditional sectoral fallow systems ("diversity hotspots") was documented for each community. Data was analyzed using descriptive statistics and Geographical Information Systems (GIS). Processes of change and adaptive innovation were documented by building case studies.

Land use tendencies between 1995 and 2005 shows that the total cropping area dedicated to improved cultivars has grown fast while the area dedicated to native-floury and native-bitter cultivars has remained more or less stable. Reduced fallow periods for existing fields and the gradual incorporating of high-altitude virgin pasture lands sustain areal growth. Areal growth is particularly fast at extreme altitudes between 3,900 and 4,350 m. However, fallow periods at these altitudes are still relatively long compared to fields at lower altitudes. Results show that fallowing rates increase by altitude for all cultivar categories, but tend to be lowest for improved cultivars followed by native-floury and native-bitter cultivars. There is no evidence of a straightforward replacement of one cultivar category by another resulting in the replacement and loss of infraspecific diversity. Inquiry into the dynamics of sectoral fallow systems over a 30 year period evidences the gradual disintegration and abandonment of these systems rich in cultivar diversity. They are replaced by more individualist management regimes based on household decision making. Nowadays, the spatial patterning of potato genetic diversity within the agricultural landscape is increasingly characterized by patchy distribution patterns rather than its concentration within a single communal sector. Where sectoral rotation designs survive local innovations have been adopted.

Farmer seed systems

Farmer seed systems can be conceived as an overlay of crop genetic diversity determining its temporal and spatial patterning. Chapter 6 investigates the relation between selected farmer seed system components (storage, health and procurement) and infraspecific diversity of potato in Huancavelica. A sampling exercise was carried out in farmer seed stores in order to gain insight into the internal organization of seed stores and how this relates to the management of infraspecific diversity. Virus infection rates were determined by taking seed tuber samples of diverse cultivars from farmer's storage facilities. ELISA tests were conduced for APMoV, PLRV, PMTV, PVY and PVX. Seed procurement was investigated through a series of structured surveys focusing on household seed exchange, the role of regular markets and biodiversity seed fairs, and seed provision after severe regional frost. Data was analyzed and interpreted using descriptive statistics.

Potato seed stores contain different seed lots, reflecting the rationales underlying management of cultivar diversity at the field level and the overall structure of infraspecific diversity. Seed health of farmer conserved cultivar stocks in Huancavelica is affected by *Diabrotica* leaf beetle and contact transmitted viruses (APMoV, PVX) while aphid and powdery scab transmitted viruses (PMTV, PLRV, PVY) are of limited importance. During normal years without extreme events seed exchange of native-floury cultivars is practiced by few households and characterized by a limited number of transactions involving small quantities of seed of few cultivars covering relatively short distances. Native-bitter and uncommon native-floury cultivars are rarely exchanged and generally reproduced year after year by the same households that maintain them. High-altitude diversity-rich communities tend to be net seed exporters. However, the capacity of the farmer seed system to annually widely supply and distribute infraspecific diversity is limited. Regular markets have a decentralized capacity to supply and widely distribute seed of a limited number of well-known cultivars. Frequencies of seed exchange at biodiversity seed fairs are low and involve small quantities of a few uncommon cultivars. The resilience of the farmer seed system to cope with severe regional seed stress is insufficient for households to be able to restore volumes and cultivar portfolios within a short period of time.

The potato-based food system

The role of biodiverse potatoes within the human diet in Huancavelica is investigated in chapter 7. Analysis to determine the dry matter, gross energy, crude protein, iron (Fe) and zinc (Zn) content of 12 native-floury cultivars (fresh / boiled tuber samples) and 9 native-bitter cultivars (boiled unprocessed / boiled processed tuber samples) was conduced. Additionally, the nutritional composition of the native-floury cultivars was determined after 3 and 5 months of storage under farmer conditions. A food intake study was conducted during two contrasting periods of food availability (abundance versus scarcity) in order to quantify and characterize the contribution of the potato, different cultivar categories and other food sources to the diet of children between 6 and 36 months of age and their mothers. The specific method consisted of direct measurement of food intake by weight during a 24 hour period for each household (77 households). Further, the overall nutritional status of 340 children aged between 4 and 16 years was determined. Selected cultural connotations of the highland diet were investigated through participant and ethnographic observation, surveys, and workshops.

Results show that several native-floury cultivars contain higher contents of specific nutrients (protein, iron) than those commonly reported as representative for native potato cultivars. This suggests that infraspecific diversity can make a valuable contribution to enhanced nutrition. Storage does not affect the nutritional quality of native-floury cultivars very significantly while traditional freeze-drying of native-bitter cultivars considerably reduces protein and zinc content. The research shows that malnutrition in Huancavelica is primarily a consequence of micronutrient deficiency and secondarily of insufficient total energy coverage. The highland diet is heavily dependent on staple foods, particularly potato and barley, and generally short in vegetable, fruit, meat and milk intake. The potato contributes significantly to the nutritional balance and the recommended requirements for energy, protein, iron and zinc of women and children during periods of both food abundance and scarcity. Improved and native-floury cultivars complement each other as each category provides the bulk of potatoes consumed at different moments in time. The consumption of diverse potato cultivars is entangled with cultural constructions of meals and local perceptions of preference traits and quality. The potato itself, as a food item, is no socioeconomic class marker. However, certain dishes or products and the overall cultivar diversity grown and used by a household shape perceptions of relative wealth.

Conclusions and implications

Chapter 8 highlights the main conclusions of the study and provides answers to the original research questions while taking the different system levels explored throughout the thesis into account. Selected priority areas of future research are identified and, where appropriate, links to other parts of the Andes are drawn. Furthermore, the implications for externally driven R&D oriented *in-situ* conservation efforts seeking to support dynamic and ongoing farmer-driven conservation are discussed. It is argued that the science and practice of R&D oriented *in-situ* conservation lag behind the policy commitments to its implementation and that institutional learning from diverse projects already implemented throughout the Andes and the diffusion of key lessons is essential for the success of future interventions.

Resumen

Conservación in-situ

Se pueden distinguir dos tipos de conservación *in-situ*: la que es conducida por los agricultores y la que se realiza a partir de intervenciones externas. La primera es el sujeto de esta tesis y se refiere a la persistencia de los recursos genéticos de papa en áreas donde las prácticas cotidianas de los agricultores mantienen la diversidad en la chacra. La segunda tiene que ver con el fenómeno más reciente de intervenciones de Investigación y Desarrollo (I&D) que intentan apoyar la conservación que realizan los agricultores. En este estudio se investiga a diferentes niveles de sistema la conservación de la papa conducida por los agricultores en los Andes centrales del Perú desde alelos, cultivares y especies botánicas hasta el nivel del paisaje, así como la interconexión con los sistemas de semilla y la alimentación humana. Se toman en cuenta dimensiones de tiempo y espacio por inferir con patrones espaciales anuales y de largo tiempo. Además, se relaciona la diversidad con tendencias promovidas por los propios agricultores y las fuerzas externas.

Objetivo y región de estudio

El estudio propone mejorar nuestro entendimiento de la conservación *in-situ* conducida por los agricultores y el contexto en el cual se realiza. El principal trabajo de campo se realizó entre 2003 y 2006 en ocho comunidades a través de un transecto norte-sur por el departamento de Huancavelica. Las comunidades fueron seleccionadas tomando como base la distribución a través del transecto, tradición de cultivo de papa, etnicidad y distancia relativa de los mercados o ciudades principales. Dependiendo de la dimensión específica de la conservación *in-situ* conducida por los agricultores que se investigaba, se utilizó una gama de diferentes métodos y herramientas.

Diversidad de especies, cultivares y alelos

En el capítulo 2 se trata la diversidad molecular, de especies y cultivares de la papa en Huancavelica a diferentes escalas de conservación: familia campesina, comunidad, y subpoblaciones geográficamente distanciadas, regionales, *in-situ* y *ex-situ*. La diversidad infraespecífica de colecciones *in-situ* fue caracterizada con el uso de listas de descriptores morfológicos y 18 marcadores microsatélites polimórficos (SSR). Las especies botánicas fueron determinadas aplicando el conteo de cromosomas para establecer la ploidía en combinación con el uso de claves morfológicas. Los datos obtenidos fueron utilizados para estadística descriptiva, análisis de (di)similitud, construcción de dendrogramas, análisis cofenético, cálculos de correlación de matrices (pruebas Mantel), y Análisis de Variancia Molecular (AMOVA).

Los resultados demuestran que los agricultores en Huancavelica mantienen altos niveles de diversidad morfológica, molecular y de especies. Se encontraron todas las especies cultivadas con excepción de *Solanum phureja* y *Solanum ajanhuiri*. Hubo mayor abundancia de especies tetraploides seguida por diploides, triploides y pentaploides. Se identificó un total de 557 cultivares que son morfológicamente únicos basándose en la caracterización morfológica de un total de 2,481 accesiones pertenecientes a 38 colecciones *in-situ*. La toma de huellas genéticas para 989 accesiones pertenecientes a 8 colecciones *in-situ* resultó en la identificación de 406 cultivares que son genéticamente únicos. AMOVA demuestra que la fuente principal de variación molecular se encuentra dentro (y no entre) de las subpoblaciones geográficamente distanciadas y pertenecientes a familias campesinas. No se encontró evidencia de erosión genética, ya que la población regional contemporánea *in-situ* y un subconjunto geográficamente restringido de la colección núcleo *ex-situ* del CIP comparten el 98.8% de la diversidad alélica. Sin embargo, las colecciones *in-situ* contienen numerosos genotipos únicos.

Biosistemática indígena

La biosistemática indígena de la papa (taxonomía folclórica, descriptores folclóricos y nomenclatura) se describe en el capítulo 3. El capítulo incluye una revisión amplia de literatura sobre el tema. Se investigó la taxonomía folclórica con el uso de ejercicios de agrupamiento con agricultores, observación participativa y comparación de grupos reconocidos por agricultores con la clasificación formal basada en descriptores morfológicos y 18 marcadores microsatélites polimórficos (SSR). El análisis del último se basó en el análisis de (di)similitud, construcción de dendrogramas y los niveles consecuentes de agrupamiento coherente por entidad taxonómica folclórica (taxón específico y varietal). Se aplicaron ejercicios etnobotánicos de listados-libres y listados-indicados con agricultores para investigar descriptores folclóricos. Para el análisis y la interpretación de los datos se utilizó estadística descriptiva. La nomenclatura se investigó aplicando encuestas de nomenclatura, observación participativa y un análisis etnolingüístico básico de nombres regionales.

La taxonomía folclórica de la papa consiste en el reconocimiento de por lo menos 5 rangos. El rango genérico folclórico está compuesto por tres taxa: Araq Papa (semi-silvestre / consumido), Papa Tarpuy (cultivado / consumido) y Atoq Papa (silvestre / no-consumido). Taxa específicas folclóricas (= grupos de cultivares) y taxa varietales folclóricas (= cultivares) dentro del taxón genérico de Papa Tarpuy son abundantes. Las categorías de uso y los criterios agroecológicos son de poca importancia para el sistema folclórico taxonómico de la papa. Las taxa varietales folclóricas se agrupan bien cuando se aplican descriptores morfológicos formales; las taxa específicas folclóricas en menor medida. Una concordancia moderada, aunque con excepciones considerables, existe entre las taxa específicas y varietales folclóricas y sus composiciones genéticas tal como caracterizadas con marcadores moleculares (18 microsatélites SSR). La coherencia de agrupamiento en un árbol de disimilitud varía para cada taxón específico y varietal folclórico considerado. Los agricultores utilizan 22 descriptores folclóricos para plantas y 15 para tubérculos, cada uno con sus caracteres reconocidos en el idioma Quechua. Los agricultores son capaces de reconocer cultivares específicos basándose únicamente en las partes superficiales de las plantas (sin exponer tubérculos). La nomenclatura es regionalmente consistente para cultivares comunes, pero inconsistente para cultivares escasos. Los nombres primarios de cultivares (sustantivo) generalmente se refieren a un taxón especifico folclórico, predominantemente a través de la referencia metafórica a la forma del tubérculo. Los nombres secundarios de cultivares (adjetivo) predominantemente hacen referencia directa al color del tubérculo.

Patrones espaciales anuales

El manejo anual espacial de la papa consiste en calendarios laborales y de cultivo, prácticas de dispersión de parcelas y manejo de interacción de genotipo por ambiente. Estas tres dimensiones del manejo de la agrobiodiversidad se exploran en el capítulo 4. Se realizó una encuesta estructurada para investigar los calendarios laborales y de cultivo. La aplicación de cartografía participativa resultó en el mapeo detallado de 601 parcelas dispersas de papa pertenecientes a un total de 122 familias campesinas. Se condujo un experimento de genotipo por ambiente (GxA) empleando 4 ambientes a través de un transecto altitudinal y 31 cultivares. Los datos obtenidos fueron analizados e interpretados usando estadística descriptiva, análisis de correlación, Sistemas de Información Geográfica (SIG), análisis *Additive Main Effects and Multiplicative Interaction* (AMMI), y análisis de variancia (ANOVA).

La distribución anual de tareas y mano de obra es, en primer lugar, una adaptación a la existencia de una sola campaña agrícola principal que depende de las lluvias y las condiciones climáticas extremas de agricultura a gran altura. El uso de tres diferentes sistemas de labranza basados en el uso del arado de pie permite a los agricultores manejar eficientemente la escasa disponibilidad de mano de obra para la preparación del suelo. Cultivares nativo-harinosos, nativo-amargos y mejorados de papa se sobreponen considerablemente en cuanto a sus patrones altitudinales de distribución. Se rechaza la noción de que estas categorías de cultivares ocupan espacios separados de producción (así llamadas "franjas altitudinales"), ya que los resultados demuestran que las diferencias entre las medianas altitudinales promedio de la distribución de área por altitud son moderadas (capítulo 4). La dispersión de parcelas se basa en una lógica combinada que resulta en una distribución atomizada de la diversidad genética de la papa a través del paisaje agrícola. Dependiendo de la comunidad, los agricultores cultivan anualmente un promedio de 3.2 a 9.1 parcelas de papa. Estas miden entre 660 a 1,576 m² y contienen hasta cien cultivares cada una. Sin embargo, la dispersión de parcelas y el manejo de altos niveles de diversidad por los agricultores no son

una consecuencia directa de la adaptación de cultivares por nichos, ya que la mayoría de ellos son versátiles (capítulo 4). Más bien se sugiere que los agricultores conducen un manejo anual espacial empleando un conjunto de propiedades de tolerancia y resistencia inherentes a ciertas combinaciones de cultivares a fin de confrontar estreses bióticos y abióticos que están presentes en diferentes agroecologías. Los agricultores andinos manejan la adaptación GxA para la estabilidad conjunta del rendimiento en vez de una supuesta adaptación ambiental fina de los cultivares nativos.

Dimensiones de uso de tierra

A fin de mejorar nuestra comprensión de los posibles cambios contemporáneos que afectan la conservación *in-situ* de los recursos genéticos de la papa, se investigaron tres dimensiones específicas de uso de tierra de la papa: tendencias de uso de tierra, diseños de rotación y su intensidad, y sistemas de descanso sectorial (capítulo 5). La metodología principal de investigación involucró la cartografía participativa, usando impresiones de imágenes satelitales Quickbird de alta resolución (tamaño póster) en combinación con consultas exhaustivas a los miembros de las comunidades a partir de encuestas y encuentros de grupos focales. Se levantó información de 4,343 parcelas, incluyendo su contenido de cultivos entre 1995 y 2005. En cada comunidad se documentó la evolución sobre un periodo de 30 años (1975-2005) de los sistemas tradicionales de descanso sectorial ("puntos calientes de diversidad"). Los datos obtenidos fueron analizados usando estadística descriptiva y Sistemas de Información Geográfica (SIG). Los procesos de cambio e innovación adaptiva fueron documentados mediante la construcción de estudios de caso.

Las tendencias de uso de tierra entre 1995 y 2005 muestran que el área total dedicada a cultivares mejorados ha crecido rápidamente mientras que el área dedicada a cultivares nativo-harinosos y nativoamargos se ha mantenido más o menos estable. Los periodos cada vez más cortos de descanso de las parcelas existentes y la incorporación gradual de los pastizales en tierras de altura sostienen el crecimiento del área. El crecimiento del área es particularmente rápido en las alturas extremas, entre 3,900 y 4,350 m. Sin embargo, los periodos de descanso en estas alturas aún son relativamente prolongados comparados con parcelas a menor altura. Los resultados demuestran que las tasas de descanso se incrementan con la altura para todas las categorías de cultivares, pero tienden a ser más bajas para los cultivares mejorados seguida por los cultivares nativo-harinosos y nativo-amargos. No hay evidencia que sostenga un reemplazamiento directo de una categoría de cultivares por otra resultando en la pérdida de la diversidad infraespecífica. La investigación acerca de la dinámica de los sistemas de descanso sectorial sobre un periodo de 30 años evidencia la desintegración gradual y el abandono de estos sistemas ricos en diversidad de cultivares. Son reemplazados por regímenes de manejo cada vez más individualistas basados en la toma de decisiones al nivel de la familia campesina. Hoy en día la organización espacial de la diversidad genética de la papa en el paisaje agrícola es cada vez más caracterizada por un patrón de distribución disperso en vez de su concentración dentro de un solo sector comunal. Donde sobreviven las rotaciones de descanso sectorial, se han adoptado innovaciones locales.

Sistemas campesinos de semilla

Los sistemas campesinos de semilla se pueden concebir como una cobertura de la diversidad genética de cultivos que determinan su distribución temporal y espacial. El capítulo 6 investiga la relación entre componentes selectos del sistema campesino de semillas (almacenamiento, sanidad y abastecimiento) y la diversidad infraespecífica de la papa en Huancavelica. Se condujo un muestreo en almacenes de semilla a fin de obtener un mejor entendimiento de la organización interna de los almacenes y cómo se relaciona eso con el manejo de la diversidad infraespecífica. Las tasas de infección de virus fueron determinadas usando muestras de tubérculo para cada uno de los cultivares diversos encontrados en los almacenes de agricultores. Se realizaron pruebas ELISA para APMoV, PLRV, PMTV, PVY y PVX. El abastecimiento de semilla se investigó a través de una serie de encuestas estructuradas y enfocadas en el intercambio familiar de semilla, el rol de los mercados y ferias de agrobiodiversidad, y el suministro de semilla después de una helada severa a escala regional. Los datos fueron analizados e interpretados con el uso de estadística descriptiva.

Los almacenes de semilla de papa contienen diferentes lotes de semilla, lo cual refleja la lógica que está en la base del manejo de la diversidad al nivel de campo y la estructura conjunta de la diversidad infraespecífica. La sanidad de la semilla conservada por los agricultores en Huancavelica es afectada por los virus transmitidos por *Diabrotica* y contacto (APMoV, PVX) mientras que los virus transmitidos por áfidos y roña son de poca importancia (PMTV, PLRV, PVY). Durante años normales, sin eventos extremos, el intercambio de semilla de cultivares nativo-harinosos es practicado por pocas familias campesinas y

caracterizado por un número limitado de transacciones que involucran cantidades pequeñas de semilla de unas pocas cultivares sobre distancias relativamente cortas. Los cultivares nativo-amargos y nativo-harinosos escasos se intercambian raramente y generalmente son mantenidos y reproducidos año tras año por las mismas familias campesinas. Las comunidades que son ricas en diversidad de cultivares y ubicadas a mayor altura tienden a ser exportadoras netas de semilla. Sin embargo, la capacidad anual de abastecimiento y distribución amplia de diversidad infraespecífica del sistema campesino de semilla es limitada. Los mercados rurales tienen una capacidad descentralizada para el abastecimiento y distribución amplia de semilla de un número limitado de cultivares conocidos. Las frecuencias de intercambio de semilla en ferias de agrobiodiversidad son bajas e involucran cantidades muy pequeñas de unos pocos cultivares escasos. La resiliencia del sistema campesino de semilla para confrontar estrés regional severo es insuficiente para que las familias restauren los volúmenes y portafolios de semilla requeridas dentro de un periodo corto.

El sistema de alimentación humana basado en papa

En el capítulo 7 se investiga el rol de las papas biodiversas en la dieta humana en Huancavelica. Se condujo un análisis para determinar el contenido de la materia seca, energía bruta, proteína cruda, hierro (Fe) y zinc (Zn) de 12 cultivares nativo-harinosos (muestras de tubérculo frescas / hervidas) y 9 cultivares nativo-amargos (muestras de tubérculo hervidas no-procesadas / hervidas procesadas). Adicionalmente, se determinó la composición nutricional de los cultivares nativo-harinosos después de 3 y 6 meses de almacenamiento bajo condiciones del agricultor. Se condujo un estudio de ingesta de alimentos durante dos periodos contrastantes de disponibilidad de alimentos (abundancia versus escasez) a fin de cuantificar y caracterizar la contribución de la papa y las diferentes categorías de cultivares y otros alimentos a la dieta de los niños entre 6 y 36 meses de edad y sus madres. El método específico consistió en la medición directa de la ingesta de alimentos por peso durante 24 horas para cada familia campesina (77 familias). Asimismo, se evaluó el estado nutricional de un total de 340 niños entre 4 y 16 años de edad y se investigaron las connotaciones culturales selectas de la dieta Huancavelicana aplicando la observación participativa y etnográfica, encuestas y talleres.

Los resultados demuestran que varios cultivares nativo-harinosos tienen valores para nutrientes específicos (proteína, hierro) que son más altos de lo que comúnmente se reporta como representativo para los cultivares nativos de papa. Eso sugiere que la diversidad infraespecífica potencialmente puede hacer una contribución valiosa al meioramiento de la nutrición humana. El almacenamiento no afecta muy significativamente a la calidad nutricional de los cultivares nativo-harinosos mientras que el procesamiento tradicional para preparar chuño con cultivares nativo-amargos reduce considerablemente su contenido de proteína y zinc. La investigación demuestra que la desnutrición en Huancavelica es, en primer lugar, una consecuencia de deficiencias de micronutrientes y, en segundo lugar, de una cobertura insuficiente de energía. La dieta Huancavelicana es altamente dependiente de alimentos básicos, particularmente papa y cebada, y generalmente deficiente en cuanto al consumo de hortalizas, frutas, carnes y lácteos. La papa contribuye significativamente al balance nutricional y a los requerimientos de energía, proteína, hierro y zinc de mujeres y niños, tanto durante periodos de abundancia como de escasez de alimentos. Los cultivares mejorados y nativo-harinosos se complementan, ya que cada categoría provee el grueso de la papa consumida durante diferentes periodos del año. El consumo de cultivares muy diversos de papa está ligado a las construcciones sociales de comidas y a las percepciones locales de criterios de preferencia y calidad. La papa en sí misma, como un alimento, no es un distintivo de pertenencia a alguna clase socioeconómica. Sin embargo, ciertos platos o productos y la diversidad total de cultivares cultivados y utilizados por cada familia campesina determinan percepciones relativas de bienestar.

Conclusiones e implicancias

El capítulo 8 resalta las conclusiones principales del estudio y brinda respuestas a las preguntas originales de la investigación mientras toma en cuenta los diferentes niveles de sistemas explorados a través de la tesis. Se identifican temas prioritarios y selectos que requieren investigación futura y, donde se considera apropiado, se reflexiona sobre los vínculos con otras partes de los Andes. Igualmente se discuten las implicancias para la conservación *in-situ* a partir de intervenciones externas orientadas a I&D que buscan apoyar la conservación *in-situ* continua y dinámica que realizan los propios agricultores. Se argumenta que la ciencia y la práctica de la conservación *in-situ* orientada a I&D van a la zaga en cuanto a los compromisos políticos que buscan su implementación. También, que el aprendizaje institucional de los diferentes proyectos que ya se implementaron en la región andina y la difusión de las principales lecciones es esencial para el éxito de futuras intervenciones.

Samenvatting

In-situ conservering

Twee typen *in-situ* conservering van gewas-gerelateerde genetische bronnen kunnen worden onderscheiden: die welke door de boer zelf worden beheerd en die extern worden aangestuurd. Het eerstgenoemde type is het onderwerp van dit proefschrift: het behoud van genetische bronnen van de aardappel in streken waar de dagelijkse praktijk diversiteit op de boerderij al eeuwenlang in stand houdt. Het tweede type heeft betrekking op het meer recente fenomeen van Onderzoek en Ontwikkeling (O&O) ingrepen die conservering van genetische bronnen door boeren trachten te ondersteunen. In deze studie wordt de door de boer aangestuurde conservering van aardappelen in de centrale Andes van Peru onderzocht op verschillende niveaus: van allelen, cultivars en botanische soorten tot en met het landschap, en tevens de daarmee verbonden pootgoed- en voedselsystemen. Dimensies van tijd en ruimte worden geanalyseerd door zowel jaarlijkse als lange-termijn patronen in ogenschouw te nemen. Verder wordt de diversiteit gerelateerd aan een aantal factoren die duurzame conservatie mogelijk stimuleren of juist bedreigen.

Doelstellingen en studie gebied

De algemene doelstelling van deze studie is om ons begrip van door de boer aangestuurde conservering, en de context waarbinnen dit plaats vindt, te vergroten. Het voornaamste deel van het veldonderzoek werd uitgevoerd tussen 2003 en 2006 in acht boerengemeenschappen langs een noord-zuid transect in het departement Huancavelica. Deze gemeenschappen werden geselecteerd op basis van hun plaats en onderlinge afstand langs het transect, de traditie van aardappelteelt, etniciteit, en relatieve afstand tot belangrijke markten en steden. Afhankelijk van de specifieke dimensie van de door de boer aangestuurde gedreven conservering werd een reeks van verschillende data verzamel methoden en instrumenten gebruikt. Hoofdstuk 1 geeft een beknopte beschrijving van het onderzoeksgebied en een overzicht van de gebruikte onderzoeksmethoden.

Diversiteit van soorten, cultivars en allelen

In hoofdstuk 2 word de soorten, morfologische en moleculaire diversiteit van aardappelen in Huancavelica nader bekeken op verschillende schaalgroottes van conservering: boerenfamilies, gemeenschappen, geografisch gescheiden, regionale, *in-situ* en *ex-situ* subpopulaties. De infraspecifieke diversiteit van *in-situ* collecties werd gekarakteriseerd door gebruik te maken van morfologische descriptorlijsten en 18 polymorfe microsatellietmerkers (SSR). Botanische soorten werden gedetermineerd en benoemd met behulp van chromosoom-tellingen in combinatie met morfologische sleutels. Datasets werden gebruikt voor beschrijvende statistiek, (dis)similariteits analyse, dendrogram constructie, matrix correlatie berekeningen (Manteltesten), en Analyse van Moleculaire Variantie (AMOVA).

De resultaten laten zien dat boeren in Huancavelica een groot aantal soorten en een hoog niveau van morfologische en moleculaire diversiteit in stand houden. Alle geteelde aardappelsoorten, met uitzondering van Solanum phureja en Solanum ajanhuiri, zijn in het gebied aangetroffen. Tetraploïde soorten kwamen het meest voor, gevolgd door diploïden, triploïden en pentaploïden. In totaal werden 557 morfologisch unieke cultivars geïdentificeerd op basis van de morfologische karakterisering van 2,481 accessies behorende tot 38 in-situ collecties. Genetische vingerafdrukken van 989 accessies behorende tot 8 in-situ collecties resulteerde in de identificatie van 406 genetisch unieke cultivars. AMOVA toont aan dat de belangrijkste bron van moleculaire variantie wordt aangetroffen binnen subpopulaties en niet tussen de geografisch gescheiden en boeren familie subpopulaties. Voor genetische erosie werd geen bewijs aangetroffen: de hedendaagse regionale in-situ populatie en een geografisch gelimiteerde subset van

CIP's ex-situ core collectie delen 98.8% van de diversiteit aan allelen. Desalniettemin bevatten in-situ collecties vele unieke genotypen.

Inheemse biosystematiek

De inheemse biosystematiek van aardappels (volkstaxonomie, door de boeren gebruikte descriptoren en volksnomenclatuur) wordt beschreven in hoofdstuk 3. Dit hoofdstuk bevat ook een uitgebreide literatuurstudie over dit onderwerp. De volkstaxonomie werd onderzocht met gebruikmaking van groeperingsexperimenten met boeren, participatieve observatie en vergelijking van door de boeren erkende groepen met formele classificatie gebaseerd op morfologische descriptoren en 18 polymorfe microsatellietmerkers (SSR). De analyse van datasets verkregen met de laatstgenoemde methoden is gebaseerd op (dis)similariteits analyse, constructie van dendrogrammen en het clusteren per volkstaxonomische eenheid (volkstaxa op specifiek en cultivar niveau). Etnobotanische groeperingsexperimenten met behulp van "free listing" en "indicated listing" werden gebruikt om het gebruik van volksdescriptoren door boeren te onderzoeken. Voor de analyse en interpretatie werd beschrijvende statistiek gebruikt. De nomenclatuur werd onderzocht door toepassing van enquêtes, participatieve observatie en standaard etnolinguïstische analyse van regionale namen.

De volkstaxonomie van de aardappel beslaat niet minder dan vijf rangen. De algemene volksrang bestaat uit drie taxa: Araq Papa (semi-wild / geconsumeerd), Papa Tarpuy (gecultiveerd / geconsumeerd), en Atoq Papa (wild / niet geconsumeerd). Volkstaxa op specifiek (= cultivar groep) en cultivar niveau binnen het algemene taxon Papa Tarpuy zijn talrijk. Gebruikscategorieën en agro-ecologische criteria zijn maar van beperkt belang in het volkstaxonomische systeem van de aardappel. Volkstaxa op cultivar niveau clusteren goed als van formele morfologische descriptoren wordt gebruikgemaakt; volkstaxa op specifiek niveau $doen \ dit \ minder \ goed. Er \ bestaat \ een \ bescheiden \ correlatie, hoewel \ met \ aanzienlijke \ uitzonderingen, tussen$ volkstaxa op specifiek en cultivar niveau en hun genetische compositie zoals gekarakteriseerd met moleculaire merkers (18 SSR microsatellieten). De mate van coherent clusteren in een dissimilariteitsdendrogram varieert voor elk taxon op specifiek en cultivar niveau. Boeren gebruiken in totaal 22 plant- en 15 knol-descriptoren, ieder met morfologische variabelen in de Quechua taal. Boeren zijn in staat om specifieke cultivars te herkennen aan het bovengrondse loof (zonder de knollen te zien). De nomenclatuur is op regionaal niveau consequent voor de veel voorkomende cultivars en inconsequent voor zeldzame cultivars. Primaire cultivarnamen (naamwoorden) verwijzen in het algemeen naar een volksspecifiek taxon via predominante metaforische referentie naar de knolvorm. Secundaire cultivar namen (bijvoeglijke naamwoorden) verwijzen meestal direct naar knolkleur.

Jaarlijkse ruimtelijke patronen

De aardappelteelt omvat gewas- en arbeidskalenders, ruimtelijke verdeling van de percelen, en genotypemilieu interactie management. Deze drie dimensies van agrobiodiversiteitsbeheer worden onderzocht in hoofdstuk 4. Een gestructureerde enquête werd toegepast voor onderzoek naar gewas- en arbeidskalenders. Participatieve cartografie resulteerde in de gedetailleerde kartering van 601 verspreide aardappel velden, inclusief de aanwezige cultivars, toebehorende aan een totaal van 122 boerenfamilies. Een genotype-milieu (GxM) interactie experiment in 4 milieus met 31 cultivars werd verricht met gebruikmaking van een hoogte transect. De verkregen data werden geanalyseerd en geïnterpreteerd met gebruikmaking van beschrijvende statistiek, correlatie analyse, Geografische Informatie Systemen (GIS), Additive Main Effects and Multiplicative Interaction (AMMI) analyse, en variantie analyse (ANOVA).

De jaarlijkse toewijzing van taken en arbeid is op de eerste plaats een aanpassing aan het belangrijkste regenafhankelijke seizoen en de klimaatsextremen van landbouw op grote hoogte. Drie verschillende voetploeg-gebaseerde systemen van landbewerking maken het voor de boeren mogelijk om schaarse arbeidskracht voor grondbewerking efficiënt te benutten. De lokale bloemige, lokale bittere en veredelde aardappelcultivars overlappen aanzienlijk in hun hoogtedistributie patronen. De stelling dat deze cultivarcategorieën gescheiden productie-arealen (zogenaamde "hoogtegordels") in beslag nemen wordt verworpen, omdat de resultaten aantonen dat verschillen tussen de hoogte-medianen voor areaalverdeling voor de verschillende cultivarcategorieën bescheiden zijn (hoofdstuk 4). Percelen worden ingedeeld volgens een gecombineerde logica welke resulteert in een "lappendeken" van genetisch divere aardappels binnen het totale landbouwareaal. Afhankelijk van de lokatie van de gemeenschap bebouwen boeren jaarlijks gemiddeld 3.2 tot 9.1 aardappelvelden van 660 tot 1,576 m² die tot honderd cultivars per veld bevatten. De indeling van de velden noch het beheer van de diversiteit door boeren is een direct gevolg van niche adaptatie, daar de meeste cultivars flexibel zijn in de aanpassing aan hun milieu (hoofdstuk 4). Er wordt

gesuggereerd dat boeren jaarlijks de omgeving beheren door gebruik te maken van gecombineerde tolerantie en resistentie attributen van lokale cultivars (b.v.: door het aanplanten van verschillende cultivar combinaties) en zodoende het risico op schade door biotische en abiotische stress als het ware verspreiden over de verschillende teelt zones. Dit betekent dat boeren in de Andes genotype-milieu interactie beheren om de stabiliteit van de totale opbrengst na te streven in plaats van op specifieke milieuadaptatie van lokale cultivars aan te sturen.

Dimensies van landgebruik

Drie specifieke dimensies van landgebruik werden onderzocht om inzicht te krijgen in mogelijke hedendaagse veranderingen die de *in-situ* conservering van genetische bronnen van de aardappel beïnvloeden: tendenzen van landgebruik, types van vruchtwisseling en hun intensiteit, en sectoriële braaksystemen (hoofdstuk 5). De onderzoeksmethode maakte gebruik van participatieve cartografie met afdrukken op posterformaat van hoge-resolutie *Quickbird*-satellietbeelden gecombineerd met diepgaande consultatie door interviews en focusgroep-bijeenkomsten met leden van de gemeenschappen. In totaal werden 4,343 velden en hun gewassen tussen 1995 en 2005 in kaart gebracht. De evolutie van traditionele sectoriële braaksystemen over een tijdsbestek van 30 jaar (1975-2005) werd gedocumenteerd voor iedere gemeenschap. Data werden geanalyseerd met beschrijvende statistiek en Geografische Informatie Systemen (GIS). Processen van verandering en adaptieve innovatie werden gedocumenteerd in de vorm van case studies.

Tendenzen in landgebruik tussen 1995 en 2005 laten zien dat de totale oppervlakte die in beslag werd genomen door veredelde cultivars snel is gegroeid terwijl het areaal van lokale bloemige en lokale bittere cultivars min of meer gelijk is gebleven. Verkorte braakperioden voor bestaande percelen en de geleidelijke ingebruikname van permanente weidegronden op grote hoogte maakten deze groei mogelijk. De groei van het areaal is vooral snel op extreme hoogte tussen 3,900 en 4,350 m. Toch zijn braakperioden op deze hoogte nog relatief lang vergeleken met die van percelen in lager gelegen delen. De resultaten laten zien dat de braak-index voor alle cultivar categorieën toeneemt met hoogte, maar over het algemeen lager zijn voor veredelde cultivars gevolgd door lokale bloemige en lokale bittere cultivars. Er is geen bewijs voor een directe vervanging van één cultivar categorie door de andere die resulteert in verlies van infraspecifieke diversiteit. Onderzoek naar de dynamiek van sectoriële braaksystemen gedurende een periode van 30 jaar toont aan dat deze systemen die rijk zijn aan cultivars geleidelijk aan desintegreren en in onbruik raken. Ze worden vervangen door meer individualistische beheerssystemen die gebaseerd zijn op directe besluitvorming door de boerenfamilie. Tegenwoordig wordt het ruimtelijke distributiepatroon van genetische diversiteit van de aardappel in toenemende mate gekarakteriseerd door onregelmatige patronen in plaats van de concentratie binnen één enkele communale sector. Daar waar sectoriële braaksystemen overleven zijn lokale innovaties ingevoerd.

Boeren pootgoed-systemen

Boeren pootgoed-systemen kunnen gezien worden als een bindende kracht die de tijdsgebonden en ruimtelijke distributie van de genetische diversiteit van de aardappel van aanstuurt. Hoofdstuk 6 onderzoekt de relatie tussen geselecteerde onderdelen van het boeren pootgoed-systeem (opslag, gezondheid en voorziening) en de infraspecifieke diversiteit van de aardappel in Huancavelica. Boeren-pootgoedvoorraden werden bemonsterd om inzicht ter krijgen in de interne organisatie van de opslagplaatsen en hoe dit is gerelateerd aan het beheer van infraspecifieke diversiteit. Virusinfectie-indexen werden bepaald voor monsters van elk van de verschillende cultivars uit boerenvoorraden: ELISA tests werden uitgevoerd voor APMoV, PLRV, PMTV, PVY en PVX. Pootgoedvoorziening werd onderzocht door toepassing van een serie van gestructureerde enquêtes gericht op uitwisseling van pootgoed tussen families, de rol van gewone en speciale op agrobiodiversiteit gerichte markten, en pootgoedvoorziening na een ernstige vorstperiode. Data werden geanalyseerd en geïnterpreteerd door middel van beschrijvende statistiek.

Opslagplaatsen van boeren bevatten verschillende pootgoedpartijen welke de onderliggende logica van het beheer van cultivar diversiteit op veldniveau en de gehele structuur van infraspecifieke diversiteit weergeven. De fytosanitaire staat van cultivarvoorraden in Huancavelica wordt negatief beïnvloed door de door *Diabrotica* kevertjes en via direct contact overgedragen virussen APMoV en PVX. Virussen die door bladluizen of poederschurft worden overgedragen (PMTV, PLRV, PVY) zijn van beperkt belang. Gedurende normale jaren wordt maar door een beperkt aantal families pootgoed van lokale bloemige cultivars uitgewisseld en deze uitwisseling wordt gekarakteriseerd door weinig transacties met kleine hoeveelheden pootgoed van een gering aantal cultivars over kleine afstanden. Lokale bittere en zeldzame lokale bloemige

cultivars worden weinig uitgeruild en doorgaans van jaar op jaar vermeerderd door dezelfde boerenfamilies die ze conserveren. Gemeenschappen op grote hoogte die vele cultivars bezitten zijn over het algemeen netto pootgoed exporteurs. De omvang van de jaarlijkse levering en distributie capaciteit van infraspecifieke diversiteit door het boeren pootgoedsysteem is beperkt. Reguliere markten hebben een gedecentraliseerde capaciteit om pootgoed van een beperkt aantal bekende cultivars te leveren en wijd te verspreiden. De frequentie van uitwisseling op speciale agrobiodiversiteit markten is laag en betreft over het algemeen kleine hoeveelheden van een beperkt aantal zeldzame cultivars. De veerkracht van het boeren plantgoedsysteem om ernstig regionaal gebrek aan pootgoed te overkomen is niet voldoende voor families om de gewenste hoeveelheden en variatie aan cultivars binnen een korte tijd te herstellen.

Het op aardappel gebaseerde voedselsysteem

De rol van biodiverse aardappelen in het menselijke dieet in Huancavelica wordt gepresenteerd in hoofdstuk 7. Analyses werden uitgevoerd voor de bepaling van de droge stof, bruto energie, ruwe eiwitten, het ijzer-(Fe) en zink- (Zn) gehalten van 12 lokale bloemige cultivars (verse / gekookte monsters van knollen) en 9 lokale bittere cultivars (gekookte onverwerkte / gekookte verwerkte monsters van knollen). Verder werd de voedingswaarde van de lokale bloemige cultivars bepaald na 3 en 5 maanden opslag onder boerencondities. Een voedsel consumptie studie werd verricht gedurende twee contrasterende perioden van voedselbeschikbaarheid (overvloed versus schaarste) om zodoende de bijdrage van de aardappel, verschillende cultivarcategorieën en andere voedselbronnen in het dieet van kinderen tussen 6 en 36 maanden oud en dat van hun moeders te kwantificeren en karakteriseren. De specifieke methode omvatte directe weging van de voedselinname gedurende een periode van 24 uur per familie (van 77 families). Verder werd de algemene voedingsstatus van 340 kinderen tussen de leeftijd van 4 en 16 jaar bepaald. Een aantal specifieke culturele connotaties van het hooglanddieet werden onderzocht door participatieve en etnografische observatie, enquêtes en workshops.

De resultaten tonen aan dat verschillende lokale bloemige cultivars een hoger gehalte aan specifieke voedingsstoffen (eiwit, ijzer) bevatten vergeleken met de gehaltes die gewoonlijk representatief worden geacht voor lokale aardappelcultivars. Dit suggereert dat infraspecifieke diversiteit een waardevolle bijdrage kan leveren aan betere voeding. Bewaring beïnvloedt de voedingswaarde van lokale bloemige cultivars niet significant terwijl het traditioneel vriesdrogen van lokale bittere cultivars wel een aanzienlijke afname van het eiwit en zink gehalte veroorzaakt. Het onderzoek toont aan dat ondervoeding in Huancavelica primair een gevolg is van een tekort aan micro-elementen en secundair van onvoldoende dekking van de energiebehoeften. Het hooglanddieet is sterk afhankelijk van basisgewassen, met name aardappel en gerst, en over het algemeen deficiënt wat betreft groente, fruit, vlees en melkconsumptie. De aardappel draagt significant bij aan de voedingsbalans en de aanbevolen consumptie van energie, eiwit, ijzer en zink voor vrouwen en kinderen, zowel gedurende perioden van voedselovervloed als tijdens schaarste. Veredelde en lokale bloemige cultivars vullen elkaar aan want iedere categorie voorziet het voornaamste deel van de geconsumeerde aardappelen gedurende verschillende perioden van het jaar. De consumptie van diverse aardappel cultivars is gerelateerd met de culturele constructie van maaltijden en lokale opvatting wat betreft voorkeurscriteria en kwaliteit. De aardappel op zichzelf, als een voedsel item, is geen indicator van sociaaleconomische status. Echter, bepaalde gerechten of producten en de totale cultivardiversiteit die een boerenfamilie teelt en gebruikt kenmerken percepties van relatief welzijn.

Conclusies en verder onderzoek

Hoofdstuk 8 benadrukt de belangrijkste conclusies van de studie en geeft antwoord op de originele onderzoeksvragen, terwijl tegelijkertijd ook rekening wordt gehouden met de verschillende systeemniveaus die door het proefschrift heen worden verkend. Thema's voor toekomstig onderzoek worden geprioriteerd en, waar van toepassing, verbanden gelegd met andere delen van de Andes. Verder worden de gevolgen bediscussieerd voor extern gedreven O&O georiënteerde initiatieven tot *in-situ* conservering die trachten om de continue en dynamische door de boer aangestuurde conservering te ondersteunen. Wij menen dat de wetenschap en praktijk van O&O georiënteerde *in-situ* conservering een achterstand hebben ten opzichte van de reeds gesloten politieke overeenkomsten die dit type conservatie trachten te stimuleren en versterken. Onderzoek- en ontwikkelinginstituten moeten leren van de diverse projecten die eerder in de Andes zijn uitgevoerd; dit is essentieel voor het succes van toekomstige initiatieven.

Acknowledgements

Interdisciplinary research is not done alone and many colleagues directly or indirectly contributed to the research presented in this book. My professional development has benefitted tremendously from the supervision of the (co)promoters: Prof. Dr. Ir. Jos van der Maesen, Dr. Ir. Conny Almekinders, Dr. Merideth Bonierbale and Dr. Graham Thiele. From biosystematics, genetics to social sciences, they were always willing and able to provide constructive suggestions and insights. I wish to thank Prof. Dr. David Spooner and Dr. Hubert Zandstra for originally motivating the research and the contributions they made during the initial phases of the work. I am indebted to the International Potato Center (CIP) for the continuous support I have enjoyed. I am especially gratefully for the fruitful professional interactions I had with numerous colleagues and friends at CIP: Jorge Núñez, Marc Ghislain, Guillermo Trujillo, Henry Juárez, Elisa Salas, Gabriela Burgos, Maria Scurrah, Alberto Salas, Reinhard Simon, René Gómez, Willy Roca, Charo Herrera, Matilde Orrillo, Jorge Tenorio, Luis Salazar, Carlos Chuquillanqui, David Tay, Víctor Otazú, Vanna Piana, Carolina Bastos, Cecilia Lafosse, Irma Fernández-Concha, Zoraida Portillo, Pamela Anderson and Charles Crissman.

I feel very privileged to have lived and worked for many years with indigenous farmers in the Andes. Investigating contemporary *in-situ* conservation of the potato can't be done without the active involvement of its principal protagonists: farmers. Therefore, I want to explicitly recognize and thank those farmers who inspired and participated in this research, particularly: Ubaldo Cano Cahuana, Donata Castillares Quispe, Freddy Wilson Huatarunco Rojas, Dionisia Mucha, Dionisio Huamán Méndez, Teresa Rojas, Juan Ramos Condori, Sofía Cóndor Araujo, Aidé Parí Castro, Isaac Ramos Cóndor, Marta Matamoros Ccanto, Antonio Paytan Ccantu, Donatilda Mayhua Huamán, Alejandro Huamán Matamoros, León Quinto Escobar, Paulina Matamoros Escobar, Víctor Palomino Matamoros, José Cahuana Escobar, Victorina Sedano Palomino, Eulogio Raymundo Escobar, Catalina Taipe Vargas, Quintín Velásquez Huamani, Jacinta Taipe Vargas, Pío Velásquez Huamani, Gloria Sánchez Taipe, Pedro Montes Velásquez, Vilma Quispe Sotacuro, Cesario Escobar Ramos, Maximiliana Raymundo Palomino, Juana Segama Velito, Justa Velito Paquiyauri (†), Pelayo Janampa Roa, and Teresa Martínez Velito. Further, the members of the following farmer communities and organizations: Huayta Corral, Túpac Amaru, Villa Hermosa, Pucara, Dos de Mayo, Libertadores, Santa Cruz de Pongos Grande, Allato, "Asociación de Productores Ganaderos de Huayta Corral", and "Federación Departamental de Comunidades Campesinas de Huancavelica (FEDECCH)".

I am grateful to INIA Spain for financing the research within the context of the project "Conservation and Sustainable Use of the Agrobiodiversity of Native Potatoes". The field work would not have been possible without the active help of the Quechua-speaking field workers Ana Taipe Palomino, Armando Ramos Condor and Marleni Condori. I greatly enjoyed the interaction with students who did an internship within the project: Carla Stalmans, José Poma, Anderson Rosales, Rubén Huarcaya and Carlos Galarza. Then there are numerous other people who at different moments and for distinct motives gave an impulse to the work: Raúl Ccanto, Edgar Olivera, John Reader, Noemi Zúñiga, Emigidio Santos, Anali Janampa, Gert Valk, Presentación Casa and Reyna Liria. I also wish to thank Prof. Dr. E.F. Smets, Prof. Dr. A. Niehof, Prof. Dr. Ir. P.C. Struik and Dr. Ir. L. Visser for their willingness to review and oppose the thesis. I am proud that two very special friends, Rob Hardy and Samuli Schiele, accepted to be paranymphs at the defense and thank them both for doing so. Last but definitely not least I want to thank my family for their love and support: Rosa, Milena, Willy, Chiel and Bas.

Biography

Stef de Haan was born on 7-6-1972 in Hendrik-Ido-Ambacht, the Netherlands. He attended primary school in Giessenburg and secondary school at the "Openbare MAVO Merwecollege" (1984-1988; Hardinxveld Giessendam) and "Openbare HAVO Wijdschild" (1988-1990; Gorinchem). Between 1990 and 1996 he studied Tropical Agriculture at Larenstein International Agricultural College, Deventer. Between 1994 and 1995 he took an extended practical period in Guatemala working for CATIE (*Centro de Agronomía Tropical y Enseñanza*) and the NGO Altertec. In 1996 he joined Wageningen University to obtain his Master's degree in Ecological Agriculture in 1998 (with distinction); his thesis research on Andean tuber crops (*Ullucus tuberosus, Oxalis tuberosa, Tropaeolum tuberosum*) was conducted in Peru.

In 1998 he started working in Peru for the NGO" Instituto Rural Valle Grande" through Dutch development cooperation (Centraal Missie Commissariaat / Vereniging Personele Samenwerking Ontwikkelingslanden). Between 1998 and 2002 Stef worked in development projects related to the in-situ conservation of Andean crops and ecological production of medicinal and aromatic plants. In October 2002 he joined the International Potato Center (CIP) as a Junior Professional Officer (JPO) within the Germplasm Enhancement and Crop Improvement Division (GECI). In October 2003 he started his PhD research in combination with his work at CIP. Currently Stef continues to work for CIP as the coordinator of a Latin American Innovation Network for Crop Improvement and Varietal Dissemination (Red LatinPapa) and CIP's focal point for South and Central America.

Between 2000 and 2005 Stef coordinated several projects through the NGO *Jaqmashi*, *Stichting Samenwerkingsverband Hoogland Indianen* (SHI) and *Stichting HoPe* in the district of Tupe (Yauyos, Peru) aimed at the conservation of the endangered Jacaru language through intercultural bilingual education. Currently he is also an active member of the NGO *Grupo Yanapai* working on community based development in Chopcca, Huancavelica, Peru. Stef is married to Rosa and has a daughter (Milena).

Publications:

- Bonierbale, M, **De Haan**, S., and Forbes, A. (eds.) 2007. Procedures for Standard Evaluation Trials of Advanced Potato Clones: an International Cooperators' Guide. International Potato Center (CIP), Lima.
- Burgos, G., **De Haan**, S., Salas, E. and Bonierbale, M. *forthcoming*. Protein, iron, zinc and calcium concentrations of potato following traditional processing as "chuño". Journal of Food Composition and Analysis.
- **De Haan**, S., Bonierbale, M., Juarez, H., Poma, J. and Salas, E. *forthcoming*. Temporal and spatial dimensions of potato genetic diversity in Huancavelica, central Peru. Paper presented at Potato Science for the Poor: challenges for the new millennium, a working conference to celebrate the international year of the potato. Cusco, 25-28 March 2008.
- **De Haan**, S., Bonierbale, M., Juarez, H., Poma, J. and Salas, E. *submitted*. Annual spatial management of potato diversity in Peru's central Andes. Journal of Land Use Science.
- **De Haan**, S. and Juarez, H. *submitted*. Land use and potato genetic resources in Huancavelica, Central Peru. Journal of Land Use Science.
- De Haan, S., Bonierbale, M., Bastos, C., Ñústez, C., Vilaro, F., Gabriel, J. and Ríos, D. 2008. Red Iberoamericano de Innovación en Mejoramiento y Diseminación de la Papa (Red LatinPapa): una plataforma para combatir la pobreza rural en América Latina. pp. 15-18. In: E. Ritter and J.I. Ruiz de Galarreta (eds.), Avances en Ciencia y Desarrollo de la Patata para una Agricultura Sostentible, III Congreso Iberoamericano de Investigación y Desarrollo en Patata (5 al 10 de Octubre, 2008, Vitoria-Gasteiz, Euskadi, España), Servicio Central de Publicaciones del Gobierno Vasco, Vitoria-Gasteiz.

- **De Haan**, S., Bonierbale, M., Ghislain, M., Núñez, J. and Trujillo, G. 2007. Indigenous biosystematics of Andean potatoes: folk taxonomy, descriptors, and nomenclature. Acta Horticulturae 745:89-134.
- **De Haan**, S. and M. Bonierbale 2006. Gene Rich but Poor Farmers: a revision of links between farmer driven and R&D oriented on-farm conservation strategies of crop genetic resources.p. 40. Abstract. In: Program and Abstracts, 47th Annual Meeting of the Society of Economic Botany "Folk Wisdom: Towards Global Markets" (June-5-9), Chiang Mai, Thailand.
- **De Haan**, S. (coordinator) 2006. Catálogo de Variedades de Papa Nativa: departamento de Huancavelica, Perú. International Potato Center (CIP), Federación Departamental de Comunidades Campesinas de Huancavelica (FEDECCH), Lima.
- **De Haan**, S. and Thiele, G. 2004. *In-situ* conservation and potato seed systems in the Andes. pp. 126-132. In: D.I. Jarvis, R. Sevilla-Panizo, J.L Chavez-Servia and T. Hodgkin, T. (eds.), Seed Systems and Crop Genetic Diversity On-Farm, proceedings of a workshop (Pucallpa, Peru, 16-20 September 2003), Rome.
- **De Haan**, S. 2002. Sistematización del Proyecto Demostrativo Ambiental "Uso Sostenible de Recursos Fitogenéticos Andinos en el Nor-Yauyos". Sociedad Peruana de Derecho Ambiental (SPDA), Proyecto SENREM, United Stated Development Agency (USAID), Consejo Nacional del Ambiente (CONAM), Instituto Rural Valle Grande (IRVG), Lima.
- **De Haan**, S. 2002. Tupe: een onbekende Andescultuur. Stichting Samenwerkingsverband Hoogland Indianen (SHI), Wageningen.
- **De Haan**, S., Haspels C. and Kuijer, J. 2001. Tupe: a lost village in the Andes. Film Documentary. Kuijer Film and TV Productions, Amsterdam.
- **De Haan**, S. and Merino Ponce, P. 2001 Cultivo de la Maca: raíz nativa de los Andes. Instituto Rural Valle Grande (IRVG), Sociedad Peruana de Derecho Ambiental (SPDA), United States Development Agency (USAID), Yauyos.
- **De Haan**, S. 2000. Biodiversidad del Complejo de Tubérculos Andinos: oca (*Oxalis tuberosa*), olluco (*Ullucus tuberosus*) y mashua (*Tropaeolum tuberosum*) en Nor-Yauyos. Lima, Perú. pp. 225-247. In: C. Felipe-Morales and A. Manrique (eds.), Agrobiodiversidad en la Región Andina y Amazónica, NGO-CGIAR, Lima, Peru.
- Graham, R.D., Welch, R.M., Saunders, D.A., Ortiz-Monasterio, I., Bouis, H.E., Bonierbale, M., **De Haan**, S., Burgos, G., Thiele, G., Liria, R., Meisner, C.A., Beebe, S.E., Potts, M.J., Kadian, M., Hobbs, P.R., Gupta, R.K. and Twomlow, S. 2007. Nutritious subsistence food systems. Advances in Agronomy 92:1-74.
- Oswald, A., **De Haan**, S., Sanchez, J. and Ccanto, R. *forthcoming*. The complexity of simple tillage systems. Journal of Agricultural Sciences.
- Van der Bom, R. and **De Haan**, S. 2001. Cultivo de la Quinoa: grano nativo de los Andes. Instituto Rural Valle Grande (IRVG), Sociedad Peruana de Derecho Ambiental (SPDA), United States Development Agency (USAID), Yauyos.
- Van der Bom, R. and **De Haan**, S. 2001. Cultivo de Tarwi: leguminosa nativa de los Andes. Instituto Rural Valle Grande (IRVG), Sociedad Peruana de Derecho Ambiental (SPDA), United States Development Agency (USAID), Yauyos.
- Villamil, H., Caldiz, D., Mateus, J., Bonierbale, M. and **De Haan**, S. 2008. Desarrollo cooperativo de materiales avanzados del CIP en Colombia: el caso de la nueva variedad NOVA CC. pp. 45-47. In: E. Ritter and J.I. Ruiz de Galarreta (eds.), Avances en Ciencia y Desarrollo de la Patata para una Agricultura Sostenible, Ill Congreso Iberoamericano de Investigación y Desarrollo en Patata (5 al 10 de Octubre, 2008, Vitoria-Gasteiz, Euskadi, España), Servicio Central de Publicaciones del Gobierno Vasco, Vitoria-Gasteiz.



Training and education within the Graduate School Biodiversity

National Herbarium of the Netherlands – Wageningen branch, Biosystematics

Name PhD student:

Institute:

Stef de Haan

Group, Wageningen University	
1. PhD Courses	Credit hours
In-house training at CIP in high-throughput genotyping with SSR markers and	
molecular data analysis	80
In-house training at CIP in Geographical Information Systems (GIS) and spatial data analys	is 40
2. Annual PhD meetings	20
PhD Day 2008 (Naturalis, Leiden, the Netherlands)	
3. Essays and seminars on the background and framework of the project	30
4. Literature study resulting in written report	40
5. Presentation of results at international conferences	
9th International Congress of Ethnobiology: ethnobiology, social change and displacement	· •/
Kent, UK (June 2004)	40
Annual Meeting of the Society of Economic Botany: folk botanical wisdom - towards	
global markets, Chiang Mai, Thailand (June 2006)	40
Solanaceae 2006: Genomics meets Biodiversity, Wisconsin, USA (July 2006)	40
Latin American meeting of INIA systems, Buenos Aires, Argentina (November 2007)	24
6. Reading course / Seminar series	
Hands-on training for NARI staff (INIAP, Ecuador; INIA, Peru) in morphological	
characterization, ploidy counts, ethnobotanical inquiry (2006, 2007)	80
Courses on Participatory Varietal Selection applying the M&B trial design in Ecuador,	
Colombia and Peru (2005, 2006)	80
Yearly organization of Annual National Potato Meetings in Peru for collaborative	
research INIA-CIP (2003 - 2007)	80
Workshop on advances in in-situ conservation strategies at the Annual Meeting of	
the Society of Economic Botany, Chiang Mai, Thailand (2006)	40
International Meeting "Seed Systems and Crop Genetic Diversity On-farm",	
International Plant Genetic Resources Institute (IPGRI), Pucallpa, Peru (2003)	10
7. Facultative elements	140
Total credit hours	784

